## MINUTES OF MEETING OF BOARD OF DIRECTORS JUNE 16, 2022

# THE STATE OF TEXAS COUNTY OF HARRIS HARRIS COUNTY MUNICIPAL UTILITY DISTRICT NO. 132

The Board of Directors (the "Board") of Harris County Municipal Utility District No. 132 (the "District") met in regular session, open to the public, at the Atascocita Waste Water Treatment Plant, 5003 Atascocita Road, Humble, TX 77346, at 4:00 p.m. on June 16, 2022, whereupon the roll was called of the members of the Board, to-wit:

Tim Stine, President Don House, Vice President Gregg Mielke, Secretary Michael Whitaker, Assistant Secretary Darrell Jamison, Assistant Secretary

All members of the Board were present, except Director Mielke, thus constituting a quorum. Also attending all or parts of the meeting were Edwin D'Artois, resident of the District; Mr. Nick Bailey of BGE, Inc. ("BGE"), engineers for the District; Ms. Lina Loaiza of Bob Leared Interests, Tax Assessor and Collector for the District ("Bob Leared"); Ms. Karrie Kay of Myrtle Cruz, Inc. ("MCI"), bookkeepers for the District; Mr. Allen Jenkins of Inframark ("Inframark"), operator of the District's facilities; and Ms. Kathleen Ellison and Ms. Jane Maher of Norton Rose Fulbright US LLP ("NRF"), attorneys for the District.

**Call to Order.** The President called the meeting to order in accordance with notice posted pursuant to law, copies of certificates of posting of which are attached hereto as *Exhibit A*, and the following business was transacted:

1. **Public Comments**. The President recognized Mr. D'Artois, who presented to and reviewed with the Board information regarding damage to the concrete paving on Ivy Point Circle, a copy of which is attached hereto as *Exhibit B*. He stated that the fire hydrant on Ivy Point Circle was used to flush the main line and the water flow was so strong that it generated one to two inches of water in the street. He stated that the street in front of the hydrant continued to deteriorate and that water incursion from the broken area in front of the hydrant led to water flowing underneath paving creating a void in the middle of the street. He said that the problem is getting worse. He suggested that the District should facilitate the repair and replacement of the compromised concrete and reviewed approximate costs with the Board. Discussion ensued. Director Whitaker stated that he would review the site along with Mr. D'Artois and Inframark.

2. **Minutes.** Proposed minutes of the regular meeting of May 19, 2022, previously distributed to the Board, were presented for approval. Upon motion by Director House, seconded by Director Whitaker, after full discussion and the question being put to the Board, the Board voted unanimously to approve the minutes of the meeting of May 19, 2022, as presented.

3. **Review Tax Assessor and Collector's Report and authorize payment of certain bills.** The President recognized Ms. Loaiza, who reviewed with the Board the Tax Assessor and Collector's Report, a copy of which is attached hereto as *Exhibit C*. She reported that 98% of the District's 2021 taxes had been collected to date.

Upon motion by Director House, seconded by Director Jamison, after full discussion and the question being put to the Board, the Board voted unanimously to approve the Tax Assessor and Collector's Report and to authorize payment of check numbers 1059 through 1065 from the Tax Account to the persons, in the amounts, and for the purposes stated in the report.

4. **Review Bookkeeper's Report, authorize payment of bills and approve Investment Report.** The President recognized Ms. Kay, who reviewed the Bookkeeper's Report, the Investment Report, and the Deposit Collateral Report, copies of which are attached hereto as *Exhibit D.* 

Upon motion by Director Jamison, seconded by Director Whitaker, after full discussion and the question being put to the Board, the Board voted unanimously to accept the Bookkeeper's Report and to authorize payment of check numbers 1190 through 1214 from the Operating Account to the persons, in the amounts, for the purposes stated therein.

5. **Review Operations Report and authorize District maintenance and termination of delinquent accounts.** The President recognized Mr. Jenkins, who reviewed the Operations Report for May 2022, a copy of which is attached as *Exhibit E*. He reported a 97.4% accountability for the period April 27, 2022 through May 26, 2022. Discussion ensued.

Mr. Jenkins reviewed the Executive Summary and the Major Maintenance Summary for May.

Mr. Jenkins reviewed delinquencies. He reported that 81 letters were mailed, 31 delinquent tags were hung, and nine were disconnected for non-payment. He requested authorization to turn three accounts totaling \$351.17 to Collections Unlimited of Texas for collection.

Discussion ensued regarding builder damage claims. The President asked Ms. Ellison to follow up with the contingent fee attorney regarding the City of Houston damage claim.

Upon motion by Director House, seconded by Director Jamison, after full discussion and the question being put to the Board, the Board voted unanimously to approve the Operations Report, to approve termination of the delinquent accounts in accordance with the terms of the District's Rate Order, and to turn three accounts totaling \$351.17 to Collections Unlimited of Texas for collection.

6. **Review Engineer's Report, authorize necessary capital projects and authorize capacity commitments.** The President recognized Mr. Bailey, who presented to and reviewed with the Board the Engineer's Report, a copy of which is attached hereto as *Exhibit F.* 

Mr. Bailey stated that BGE has begun performing the 2022 tank inspections and will have updates at upcoming meetings.

Mr. Bailey reported on the Waterline Replacement, Phase 2. He stated that the contractor, Android Construction Services, LLC, has finished all water line installation and switchovers of the service connections, and is now finishing up site restoration. He noted that a final inspection has been scheduled for July 6<sup>th</sup>. He presented and recommended payment of Pay Estimate No. 14 in the amount \$30,501.00. The Board then confirmed with Mr. Bailey that the new lines would be put in the District's GIS system.

Discussion ensued concerning the performance of the contractor and issues related to the District's construction contract document. Director Whitaker said timeliness of performance and safety needs to be further addressed in the District's construction contract document and the District's construction contract document needs to be restructured.

Mr. Bailey reported on the Waterline Replacement, Phase 3 and stated that BGE has received final approval from all agencies on the project. He estimated that the Phase 3 construction cost is approximately \$2,350,000. He stated that the current scope includes tie-ins at three waterline interc[onnection points with Harris County Municipal Utility District No. 151 ("No. 151") in Pinehurst Atascocita Section 1; however, he said two of those interconnection points are not necessary and can be omitted from the plans. He reported that No. 151 has no objection. He presented an exhibit of the interconnects, a copy of which is attached hereto as *Exhibit G*.

Mr. Bailey reported on the Waterline Replacement, Phase 4 and presented an exhibit showing the proposed layout. He noted that Phase 4 would fill in the remaining areas between the first three phases and it would be about the same size as Phase 3.

Mr. Bailey reported on the Rehabilitation of Lift Station Nos. 2 & 3. He stated that the contractor, T. Gray Utility & Rehab, has finished all punchlist items from the final inspection. He reported that there is no pay estimate to present this month. He reminded the Board that BGE was asking for an additional budget for Project Representation (inspection) services for the project. He presented documentation showing the actual costs accrued to date, along with the original approved budget, a copy of which is attached hereto as *Exhibit H*. He stated that the scope of the work increased during construction, with the additional replacement of existing piping and valves at Lift Station No. 2 and concrete crack repairs in the wet wells at both lift stations. He noted that BGE's original budget for the Project Representation phase was \$12,500, and BGE is now requesting an additional \$10,000. Discussion ensued. Director Whitaker noted that the additional costs appeared to be due to delays by the contractor. No action was taken.

Mr. Bailey discussed the Lift Station No. 1 driveway. He stated that Texas Department of Transportation ("TxDOT") has agreed to relocate the permanent driveway into the facility as part of the roadway expansion project. He noted that construction on the north lanes is anticipated to be complete by the end of the year, with the new permanent driveway to the site. He stated that BGE was authorized at the last meeting to begin advertising for bids and that BGE will start running the advertisement within the next couple of weeks.

Mr. Bailey discussed the drainage on Kings River Road. He stated that BGE has received full approval from Harris County on the construction plans for this project. He noted that the project scope consists of lowering of the roadside ditch on the south side of Kings River Road, which will help facilitate drainage in the areas behind the houses on the east side of Kings Crown Ct. He requested the Board's authorization to solicit proposals for this project.

Mr. Bailey discussed the Point Holes 8 and 9 Drainage Improvements. He stated that BGE has received the request for final payment from the swales contractor, Compact TX Contracting, Inc., and recommended payment of Pay Estimate No. 2 & Final in the amount of \$6,203.30. He reported that Resha Corporation has begun work on the slope paving and rebar around outfall pipe on Point Hole 9. The Board asked Mr. Bailey to contact Resha Corporation about fixing the defective concrete paving mentioned by the golf course, too.

Mr. Bailey reported on the Drainage Channel Culvert Crossing near Point Hole 2. He reviewed an exhibit of a 7'x4' RCB culvert crossing at the existing cart path crossing east of the Point Hole 2 green, a copy of which is attached hereto as *Exhibit I*. He stated that the new culvert will provide additional drainage capacity at the crossing and will be set at a flowline that will help reduce standing water in the upstream and downstream areas of the channel. He noted that BGE has not yet received additional preliminary design and pricing for a bridge option at this location.

Mr. Bailey reported on the Sanitary Sewer Line at 7903 Pine Green Lane. He stated that BGE has obtained survey topo of the back-of-lot sanitary sewer line and easement along Pine Green Lane. He noted that the sanitary sewer lines on this street have multiple sags in them, which over time are causing clogs. He also stated that BGE is moving forward with the design of a new, deeper sanitary sewer line in this area that can be installed via trenchless construction, with relatively minor impact on the surface. The Board discussed making similar repairs to the sanitary sewer line serving several apartments and the ACIA recreation center in Pines of Atascocita.

Mr. Bailey discussed the Additional Drainage Areas. He reported on the Drainage Channel Outfall to Atascocita Shores and stated that BGE remains concerned about the area of the drainage channel between the bulkhead/weir and the outfall at Atascocita Shores Drive and will continue to look for partnership programs with Harris County.

Mr. Bailey reported on Atascocita Joint Operations Board ("AJOB") meeting and stated that the AJOB meeting is next week.

Mr. Bailey discussed the proposed revisions to Stuckey's Contract. He stated that BGE has not received an updated proposal from Stuckey's since discussions last month regarding questions and comments on their prior submittal. He noted that he would follow up with Stuckey's and request an updated proposal that addresses the comments.

Upon motion by Director House, seconded by Director Jamison, after full discussion and the question being put to the Board, the Board voted unanimously to: (1) approve the Engineer's Report; (2) approve Pay Estimate No. 14 in the amount of \$30,501.00 for the Waterline Replacement, Phase 2; (3) authorize BGE to solicit proposals for the Kings River Road Drainage Project; and (4) approve Pay Estimate No. 2 & Final in the amount of \$6,203.30 for Point Holes 8 and 9 Drainage Improvements.

7. **Discuss operator fuel surcharge letter agreement and take any necessary action.** The President recognized Mr. Jenkins, who presented to and reviewed with the Board the Inframark Fuel Costs letter agreement (the "Agreement"), a copy of which is attached hereto as *Exhibit J*. He reported that Inframark is requesting a temporary flat percentage fuel surcharge due to the increase in fuel prices. Discussion ensued.

Upon motion by Director Jamison, seconded by Director Whitaker, after full discussion and the question being put to the Board, the Board voted unanimously to approve the Agreement.

8. **Consider action in connection with water line replacement contract with Android.** Director Whitaker noted that he final review is scheduled for July 6, 2022.

9. **Discuss lvy Point Street repair and take any necessary action.** This item was discussed under Public Comments.

10. **Consider FM 1960 Widening issues, including change orders and contractor damages.** Mr. Jenkins and Mr. Bailey stated that they did not have any updates.

11. **Discuss and take action in connection with District communications and website.** The President stated that the District's website was updated with the approved budget and the Consumer Confidence Report.

12. **Other director and consultant reports.** Director Jamison informed the Board that he will moving out of the District by the end of the year. He stated that he can continue to serve at the present time.

THERE BEING NO FURTHER BUSINESS TO COME BEFORE THE BOARD, the meeting was adjourned.

\* \* \*

The above and foregoing minutes were passed and approved by the Board of Directors on July 21, 2022.

President, Board of Directors

President, Board of

ATTEST:

Secretary, Board of Directors

(DISTRICT SEAL)



# 132 HARRIS COUNTY MUNICIPAL UTILITY DISTRICT NO. 132 <u>NOTICE</u>

In accordance with chapter 551, Texas Government Code and Section 49.063, Texas Water Code, both as amended, take notice that the Board of Directors of Harris County Municipal Utility District No. 132 will meet in regular session, open to the public, at the **Atascocita Waste Water Treatment Plant, 5003 Atascocita Road, Humble, Texas 77346**, at **4:00 p.m.** on Thursday, <u>June 16, 2022</u>. At this meeting, the Board will consider the following matters:

At such meeting, the Board will consider and act on the following matters:

- 1. Receive comments from the public (3 minutes maximum per person);
- 2. Approve minutes of meeting of May 19, 2022;
- 3. Approve Tax Assessor and Collector's Report, authorize payment of bills, and transfer of accounts to uncollectible roll;
- 4. Approve Bookkeeper's Report, authorize payment of bills, review investment report and any necessary changes;
- 5. Approve Operations Report, and authorize District maintenance and termination of delinquent accounts;
- 6. Approve Engineer's Report, authorize necessary capital projects, consider revisions to Stuckey's contract, and authorize capacity commitments;
- 7. Discuss operator fuel surcharge letter agreement and take any necessary action;
- 8. Consider action in connection with water line replacement contract with Android;
- 9. Discuss Ivy Point Street repair and take any necessary action;
- 10. Consider FM 1960 Widening issues, including change orders and contractor damages;
- 11. Discuss and take action in connection with District communications and website;
- 12. Other director and consultant reports, and such other matters as may properly come before it.



If, during the course of the meeting covered by this Notice, the Board should determine that a closed or executive session of the Board should be held or is required in relation to any agenda item included in this Notice, then such closed or executive meeting or session, as authorized by the Texas Open Meetings Act, will be held by the Board at the date, hour, and place given in this Notice concerning any and all subjects for any and all gurposes permitted by Sections 551.071-551.084 of the Texas Government Code and the Texas Open Meetings Act, including, but not limited to, Section 551.071 - for the purpose of a private consultation with the Board's autorney on any or all subjects or matters authorized by law.

Persons with disabilities who plan to attend this meeting and would like to request auxiliary aids or services are requested to contact the District's paralegal at (713) 651-5589 at least three business days prior to the meeting so that appropriate arrangements can be made.


# CERTIFICATE OF POSTING NOTICE OF MEETING OF BOARD OF DIRECTORS

THE STATE OF TEXAS COUNTY OF HARRIS HARRIS COUNTY MUNICIPAL UTILITY DISTRICT NO. 132

I hereby certify that on June 13 2022, I posted the Notice of Meeting of the Board of Directors of Harris County Municipal Utility District No. 132, a true copy of which is attached hereto, in a glass enclosed bulletin board located on the grounds of the District's water plant at 8502 Rebawood, Humble, Texas, within said political subdivision, as required by law.

EXECUTED this  $13^{1/2}$  day of June 2022.

David Ol



# Maher, Jane

From:The Texas Network <support@texasnetwork.com>Sent:Saturday, June 11, 2022 8:40 PMTo:Maher, Jane; Russell LambertSubject:RE: HCMUD No. 132 June Posting

Posted https://www.hcmud132.com/meetings/index.html

--Thank you!

# The Texas Network

281-445-3535 281-445-3535 (Text) 281-973-8299 (Fax) support@texasnetwork.com https://texasnetwork.com

From: Maher, Jane <jane.maher@nortonrosefulbright.com>
Sent: Friday, June 10, 2022 12:48 PM
To: Russell Lambert <russ@texasnetwork.com>
Cc: The Texas Network <support@texasnetwork.com>
Subject: RE: HCMUD No. 132 June Posting

Hi Russ,

Please post the attached agenda to the website and return the COP at your earliest convenience.

Thanks,

Jane Maher | Senior Paralegal Norton Rose Fulbright US LLP 1301 McKinney, Suite 5100, Houston, Texas 77010-3095, United States Tel +1 713 651 5589 | Fax +1 713 651 5246 jane.maher@nortonrosefulbright.com

# NORTON ROSE FULBRIGHT

Law around the world nortonrosefulbright.com

From: Maher, Jane
Sent: Friday, May 13, 2022 10:34 AM
To: Russell Lambert <<u>russ@texasnetwork.com</u>>
Cc: The Texas Network <<u>support@texasnetwork.com</u>>
Subject: RE: HCMUD No. 132 May Posting

Hi Russ,

Please post the attached agenda to the website and return the COP at your earliest convenience.

Thanks,

Jane Maher | Senior Paralegal Norton Rose Fulbright US LLP 1301 McKinney, Suite 5100, Houston, Texas 77010-3095, United States Tel +1 713 651 5589 | Fax +1 713 651 5246 jane.maher@nortonrosefulbright.com

# NORTON ROSE FULBRIGHT

Law around the world nortonrosefulbright.com

From: Maher, Jane
Sent: Thursday, April 14, 2022 1:58 PM
To: Russell Lambert <<u>russ@texasnetwork.com</u>>
Cc: The Texas Network <<u>support@texasnetwork.com</u>>
Subject: RE: HCMUD No. 132 April Posting

Hi Russ,

Please post the attached agenda to the website and return the COP at your earliest convenience.

Thanks,

Jane Maher | Senior Paralegal Norton Rose Fulbright US LLP 1301 McKinney, Suite 5100, Houston, Texas 77010-3095, United States Tel +1 713 651 5589 | Fax +1 713 651 5246 jane.maher@nortonrosefulbright.com

# NORTON ROSE FULBRIGHT

Law around the world nortonrosefulbright.com

From: Maher, Jane
Sent: Friday, March 11, 2022 10:25 AM
To: Russell Lambert <<u>russ@texasnetwork.com</u>>
Cc: The Texas Network <<u>support@texasnetwork.com</u>>
Subject: HCMUD No. 132 March Posting

Hi Russ,

Please post the attached agenda to the website and return the COP at your earliest convenience.

Thanks,

Jane Maher | Senior Paralegal Norton Rose Fulbright US LLP 1301 McKinney, Suite 5100, Houston, Texas 77010-3095, United States Tel +1 713 651 5589 | Fax +1 713 651 5246 jane.maher@nortonrosefulbright.com

# NORTON ROSE FULBRIGHT

Law around the world nortonrosefulbright.com

**CONFIDENTIALITY NOTICE:** This email, including any attachments, is confidential and may be privileged. If you are not the intended recipient please notify the sender immediately, and please delete it; you should not copy it or use it for any purpose or disclose its contents to any other person. Norton Rose Fulbright entities reserve the right to monitor all email communications through their networks.

Norton Rose Fulbright Australia, Norton Rose Fulbright LLP, Norton Rose Fulbright Canada LLP, Norton Rose Fulbright South Africa Inc and Norton Rose Fulbright US LLP are separate legal entities and all of them are members of Norton Rose Fulbright Verein, a Swiss verein. Norton Rose Fulbright Verein helps coordinate the activities of the members but does not itself provide legal services to clients. Details of each entity, with certain regulatory information, are available at nortonrosefulbright.com.

# Ivy Point Circle

52

# Order of events

- Old Fire Hydrant used to flush main
  - Opened hydrant into street, sheet flowing into storm sewer
  - Opened at a rate the generated one to two inches in street
- Occurrence more often as water main system deagridated
- Old Fire Hydrant developed leak at tap
- Old Fire Hydrant tap repaired
- Flushing continued as described above
- Street in front of hydrant continued to deteriorate
- Water incursion from broken area in front of hydrant led to water flowing underneath paving and creating void in middle of street.
- Paving eventually failed
- Affected areas continue to increase in area and depth.

# Old Fire Hydrant Vs. New Fire Hydrant



# Old Fire Hydrant Location Original Patch Length ≈6 feet



# Old Fire Hydrant Location Original Patch Width ≈2.5 feet



# Old Fire Hydrant Location New patch length needed ≈13 feet



# Old Fire Hydrant Location New patch width needed ≈6 feet





# Middle of the Street Width repair needed ≈5 feet





# Middle of the Street Length repair needed ≈ 25 feet





# Old Fire Hydrant to the Drain





# Liability of MUD 132

- MUD 132 had Inframark flush system
- Inframark failed to disperse inordinate amount of water coming from hydrant
  - No deflection or dispersion
  - No repair on concrete broken on front of old hydrant
    - Allowed water to flow underneath paving
- Information has been relayed to MUD 132 for years.
- Lack of response has exacerbated the problem
- MUD 132 should facilitate the immediate repair and replacement of concrete compromised and destroyed by Inframark actions and negligence.

# Costs to MUD 132

- Two areas to repair
  - Hydrant area

¥ 1,12

- 6' x 13' x .5'
- Middle of street
  - 5' x 25' x .5'
- Total concreate needed ≈ 3.7 yards @ 6 inches of depth
- Approximate cost \$2,600 \$4,800

# HARRIS COUNTY M.U.D. #132 TAX ASSESSOR/COLLECTOR'S REPORT

5/31/2022

Taxes Receivable: 8/31/2021	\$	54,782.03		
Reserve for Uncollectables	(	33,213.36)		
Adjustments		4,898.05	\$_	26,466.72
Original 2021 Tax Levy	\$	479,780.16		
Adjustments		83,456.64	-	563,236.80
Total Taxes Receivable			\$	589,703.52
Prior Years Taxes Collected	\$	9,018.28		
2021 Taxes Collected ( 98.0%	5) _	552,482.16	-	561,500.44
Taxes Receivable at:5/31/2022			\$_	28,203.08
2021 Receivables:				
Debt Service				
Maintenance		10,754.64		
bob leared	d inte	rests		
11111 Katy Freeway, Suite 725 Houston, Texas 77079-2197				932-9011 932-1150

		Month of 5/2022	Fiscal to Date 6/01/2021 - 5/31/2022
Beginning Cash Balance	\$	76,793.92	66,315.73
Receipts:			
Current & Prior Years Taxes Penalty & Interest Additional Collection Penalty Stale Dated Checks Overpayments NSF Fee Collected Void Checks		6,641.27 309.53 81.34 1.36	552,903.48 2,556.86 1,278.24 1,474.97 2,619.98 30.00 2,061.32
Funds Pending Certification Refund - due to adjustments Unpaid Account Substantial Error Penalty Rendition Penalty Refund Rendition Penalty	_	157.24	4.49- 15,603.40 146.40 18.26 106.95 9.06
TOTAL RECEIPTS	\$	7,190.74	578,804.43
Disbursements:			
Atty's Fees, Delq. collection CAD Quarterly Assessment Publications, Legal Notice		74.80	1,388.50 4,130.00 850.90
Refund - due to adjustments Refund - due to overpayments Tax A/C Bond Premium Transfer to General Fund Stale Checks that Cleared		572.52	16,617.97 1,962.73 400.00 505,000.00
Tax Assessor/Collector Fee Unpaid Account Bank Charge Rendition Penalty CAD Portion		2,233.10	35.20 26,883.65 146.40 585.51 7.24
Postage/Deliveries NSF Fee to BLI Additional Services - BLI Records Maintenance Copies Envelopes - Original Stmts Duplicate Statements Envelopes - Feb Deling Stmts Envelopes - May Del Stmts		119.70	3,809.81 30.00 325.00 120.00 504.71 339.90 10.00 95.70 51.60
Tax Lien Transfers Check Cost Delinquent Report Assistance Exemption Assistance		40.00 155.00 150.00	40.00 100.80 620.00 150.00
Positive Pay TOTAL DISBURSEMENTS	(\$	25.00 3,370.12)	<u> </u>
CASH BALANCE AT: 5/31/2022	\$	80,614.54	80,614.54

Disbursements for month of June, 2022

Check@	Payee	Description	Amount
1059	PBFCM	Atty's Fees, Delq. collection \$	51.61
1060	HCAD	CAD Quarterly Assessment	1,009.00
1061	Porter Robin Lashawn	Refund - due to adjustments	55.64
1062	Buttrey Michael A	Refund - due to adjustments	68.40
1063	Jamison Darrell D	Refund - due to adjustments	33.20
1064	HCAD	Rendition Penalty CAD Portion	5.35
1065	Bob Leared	Tax Assessor/Collector Fee	2,687.37
TOTAL DIS	BURSEMENTS	\$	3,910.57
Remaining	g Cash Balance	\$	76,703.97

AllegianceBank

## HISTORICAL COLLECTIONS DATA

2021		5/2022	Collections at 5/31/2022	Receivable at 5/31/2022	Collection Percentage
	1,676.17	122.04-	552,482.16	10,754.64	98.091
2020	5,007.96	35.20-	569,194.02	2,541.40	99.555
019	78.25		559,570.33	2,567.88	99.543
018	36.13		531,393.89	1,124.16	99.789
017			566,480.64	793.22	99.860
)16 )15			567,751.32	635.05	99.888
)15 )14			577,150.48 596,220.43	491.64 337.11	99.915 99.943
)14			598,220.43	328.81	99.943
013			698,937.26	281.88	99.945 99.960
011			987,519.33	566.48	99.943
010			1,454,093.59	862.60	99.941
009			1,522,906.66	812.42	99.947
008			1,474,164.14	794.53	99.946
007			1,439,191.03	619.95	99.957
006			1,280,418.91	618.59	99.952
005			1,774,756.21	688.28	99.961
004			2,007,456.15	164.64	99.992
003			1,898,821.26	786.24	99.959
002			1,765,848.46	170.52	99.990
001			1,702,889.94	176.40	99.990
000			1,606,559.30	191.10	99.988
999			1,508,261.67	199.19	99.987
998			1,418,394.68	202.86	99.986
997			1,439,047.38	211.83	99.985
996			1,404,559.60	219.32	99.984
995			1,351,231.35	223.73	99.983
994			1,272,691.77	214.91	99.983
993			1,190,627.58	212.39	99.982
992			1,118,809.31	211.68	99.981
991			1,064,724.10	199.63	99.981
990 989			1,010,235.99 1,038,281.57		$100.000 \\ 100.000$
988					100.000
987			1,084,280.96 1,084,794.90		100.000
986			1,157,367.54		100.000
985			1,158,289.16		100.000
984			970,629.19		100.000
	(Percentage o	of collections same		98.479	)

## HISTORICAL TAX DATA

Year	Taxable Value	SR/CR	Tax Rate	Adjustments	Reserve for Uncollectibles	Adjusted Levy
2021 2020 2019 2018	678,598,555 649,711,582 624,598,203 591,690,143	09 / 09 21 / 21 33 / 33 40 / 40	.083000 .088000 .090000 .090000	83,456.64 79,412.41 71,348.96 36,148.39	10.62 3.24	563,236.80 571,735.42 562,138.21 532,518.05
2017	601,692,478	52 / 52	.094300	21,498.01	122.08	567,273.86
2016	591,708,588	63 / 63		23,831.22	245.70	568,386.37
2015	564,425,627	73 / 73	.102400	50,423.60	329.61	577,642.12
2014	523,529,946	84 / 84	.114000	68,355.55	266.62	596,557.54
2013	474,682,503	63 / 63	.125000	44,328.86	324.17	593,030.14
2012	451,286,318	56 / 56	.155000	40,300.52	274.77	699,219.14
2011	449,659,888	78 / 78	.220000	131,465.45	1,166.21	988,085.81
2010	434,510,941	01 / 56	.335000	114,475.12	655.83	1,454,956.19
2009	454,980,097	01 / 51	.335000	132,656.05	464.49	1,523,719.08
2008	440,463,925	02 / 67	.335000	165,583.65	595.67	1,474,958.67
2007 2006 2005	411,626,399 366,374,335	01 / 10 01 / 82 01 / 73	.350000 .350000	137,381.75 186,042.05	882.02 1,273.32	1,439,810.98 1,281,037.50
2004 2003	386,345,294 358,713,310 339,570,610	01 / 39 04 / 35	.460000 .560000 .560000	149,733.52 196,911.56 257,924.17	1,744.16 1,173.77 1,987.94	1,775,444.49 2,007,620.79 1,899,607.50
2002	304,739,010	07 / 35	.580000	238,424.45	1,467.17	1,766,018.98
2001	284,211,440	16 / 39	.600000	137,823.36	2,202.30	1,703,066.34
2000	247,644,090	15 / 40	.650000	137,047.67	2,936.99	1,606,750.40
1999	223,008,520	11 / 34	.677500	157,458.98	2,457.95	1,508,460.86
1998	206,110,430	32 / 32	.690000	111,247.62	3,564.55	1,418,597.54
1997	199,883,920	00 / 00	.720520	68,339.32	944.39	1,439,259.21
1996	188,360,160	00 / 00	.746000	99,171.01	387.62	1,404,778.92
1995	177,642,980	00 / 00	.761000	66,551.99	408.58	1,351,455.08
1994	174,220,060	00 / 00	.731000	18,255.63	634.49	1,272,906.68
1993	165,026,400	00 / 00	.722400	1,074.65	1,261.79	1,190,839.97
1992	155,553,340	00 / 00	.720000	197.21	962.10	1,119,020.99
1991	157,621,010	00 / 00	.679000	199.63	1,608.93	1,064,923.73
1990	155,659,125	00 / 00	.650000		1,547.84	1,010,235.99
1989	159,958,894	16 / 16	.650000	498.61-	952.63	1,038,281.57
1988	155,029,730	18 / 18	.700000	620.55-	306.60	1,084,280.96
1987	155,113,920	00 / 00	.700000	953.33-	49.21	1,084,794.90
1986 1985 1984	165,338,220 165,469,880 138,661,313	00 / 00 00 / 00 00 / 00 00 / 00	.700000 .700000 .700000		17.21	1,157,367.54 1,158,289.16 970,629.19

# TAX RATE COMPONENTS

lear	Debt Service Rate	Debt Service Levy	Maintenance Rate	Maintenance Levy
2021			.083000	563,236.80
2020			.088000	571,735.42
2019			.090000	562,138.21
2018			.090000	532,518.05
2017	.009100	54,742.21	.085200	512,531.65
2016	.009600	56,779.47	.086500	511,606.90
2015	.015900	89,692.46	.086500	487,949.66
2014	.027500	143,906.44	.086500	452,651.10
2013	.030000	142,327.23	.095000	450,702.91
2012	.060000	270,665.49	.095000	428,553.65
2011	.125000	561,412.37	.095000	426,673.44
2010	.240000	1,042,356.66	.095000	412,599.53
2009	.240000	1,091,619.62	.095000	432,099.46
2008	.240000	1,056,686.79	.095000	418,271.88
2007	.250000	1,028,436.39	.100000	411,374.59
2006	.250000	915,026.77	.100000	366,010.73
2005	.360000	1,389,478.30	.100000	385,966.19
2004	.400000	1,434,014.82	.160000	573,605.97
2003	.400000	1,356,862.47	.160000	542,745.03
2002	.400000	1,217,944.17	.180000	548,074.81
2001	.510000	1,447,606.39	.090000	255,459.95
2000	.610000	1,507,873.39	.040000	98,877.01
1999	.637500	1,419,400.43	.040000	89,060.43
1998	.650000	1,336,360.02	.040000	82,237.52
1997	.680000	1,358,319.30	.040520	80,939.91
1996	.710000	1,336,987.94	.036000	67,790.98
1995	.727000	1,291,074.63	.034000	60,380.45
1994	.697000	1,213,701.75	.034000	59,204.93
1993	.690000	1,137,430.20	.032400	53,409.77
1992	.690000	1,072,395.08	.030000	46,625.91
1991	.649000	1,017,872.63	.030000	47,051.10
1990	.620000	963,609.76	.030000	46,626.23
1989	.620000	990,360.93	.030000	47,920.64
1988	.670000	1,037,811.82	.030000	46,469.14
1987	.670000	1,038,303.74	.030000	46,491.16
1986	.670000	1,107,766.12	.030000	49,601.42
1985	.670000	1,108,648.25	.030000	49,640.91
L984	.670000	929,030.84	.030000	41,598.35

Notes:

- \$ 157.24 REPORTED AS TAXES COLLECTED ON PREVIOUS REPORTS. TRANSFERRED TO REFUND OF ADJUSTMENTS DUE TO CAD C/R #21, 9. MULTIPLE ACCOUNTS 2020 35.20 2021 122.04
- \$ 1.36 REFUND TO BE ISSUED UPON TAXPAYER REQUEST. 9900-211-7626 .49 9900-220-8739 .87

Tax Exemptions:	2021	2020	2019
Homestead	.20000	.20000	.20000
Over 65	40,000	40,000	40,000
Disabled	100,000	100,000	100,000

# Last Bond Premium Paid:

Payee	Date of Check	Amount
McDonald & Wessendorff	12/14/2021	400.00
01/24/2022 - 01/24/2023		

Adjustment Summary:	2021	
10/2021	/ CORR 002	56,070.28
11/2021	/ CORR 003	23,281.88
12/2021	/ CORR 004	7,155.43
1/2022	/ CORR 005	557.26
2/2022	/ CORR 006	1,093.50-
3/2022	/ CORR 007	1,866.86-
4/2022	/ CORR 008	543.69-
5/2022	/ CORR 009	104.16-
TOTAL		83,456.64

## HARRIS COUNTY M.U.D. #132 Homestead Payment Plans

Account no.	Tax <u>Year</u>	Last Payment <u>Amount</u>	Last Payment <u>Date</u>	Balance <u>Due</u>
*Total Count	= 0			
(I) - BLI Contr	act (A) -	- Delinquent	Attorney	Contract

## Standard Payment Plans

		Last	Last	
	Tax	Payment	Payment	Balance
Account no.	Year	Amount	Date	Due

\*Total Count 0



# Myrtle Cruz, Inc.

3401 Louisiana St, STE 400 .Houston, Tx 77002-9552 . (713)759-1368 . fax 759-1264 . email first\_last@mcruz.com

# HARRIS CO. MUD # 132

GENERAL OPERATING FUND (1620P) : PNC/BBVA BANK 4940007577	
Previous cash balance, May 19th, 2022	112,560.56
previous cash balance 112,560.56 ending cash balance	112,560.56
Veritex Bank; 8/20/2021 due 8/20/2022 @0.30% Spirit of Texas; 8/22/21 due 8/22/2022 @.25% Bank of Brenham; 3/7/22 due 9/7/22 @ .30% Lone Star Capital Bank; 12/27/21 due 12/27/22 @.35% Independent Bank; 1/6/2022 due 1/6/2023 @.10% Allegiance Bank; 1/08/22 due 1/08/23 @.45%	241,564.66 244,673.62 244,587.16 225,000.00 240,000.00 240,841.11 247,297.10 240,600.63
DEMAND DEPOSIT INVESTMENTS:         5,           Logic (Texstar); xxxxx2001	,576,536.11 0.00
previous investments 7,539,494.07 interest 1,920.16 transfers 40,248.36- withdrawals < 65.48 > ending investments 7,	,501,100.39
	,613,660.95

Exhibit D

# HARRIS CO. MUD # 132

GENERAL OPERATTN	G FUND (1620R) : CENTRAL BANK 6009166	
	ance, May 19th, 2022	880,629.47
plus: 1150: wate plus: 2161: cust plus: 4202: insp plus: 4300: reg plus: 4300: pena	r & sewer revenue omer meter deposits ection fees wtr auth revenue lities & interest-svc accts rest frm closing PNC mms of Houston SPA ck 21010774 Feb 2022 3 LS1 ck 10348 1 LS1 ck 1234	5,178.15
	Total Deposits :	415,982.40
less: 05/16 dep less: 05/24 dep less: 05/27 dep	ret ret ret ret chrg	574.00
less checks compl 1170 Hudson Ene	eted at or after last meeting :         ergy; 5 acts 3/24-4/22	9,672.16
1172 West Harri	Sounty Regional Water Authority; 4/1-4/30 bllng. 6328 reg wtr auth assessm 88,759.30 6328 reg wtr auth assessm 19,950.40	108,709.70
1189 McGinnis L	ochridge; inv 256918 Atasc 1692 LLC	165.00
1189 McGinnis L	Lochridge; inv 256918 Atasc 1692 LLC	165.00 1,176,916.36
1189 McGinnis L Beginning cash ba less checks to be	ochridge; inv 256918 Atasc 1692 LLC alance, June 16th, 2022 e presented at this meeting : 05/19,05/17 AJOB Director fees/exp	165.00 1,176,916.36
1189 McGinnis L Beginning cash ba less checks to be 1190 Tim Stine;		165.00 1,176,916.36
1189 McGinnis L Beginning cash ba less checks to be 1190 Tim Stine; 1191 Mike Whita	.ochridge; inv 256918 Atasc 1692 LLC	165.00 1,176,916.36 277.05 138.53
1189 McGinnis L Beginning cash ba less checks to be 1190 Tim Stine; 1191 Mike Whita 1192 Gregg Miel	Lochridge; inv 256918 Atasc 1692 LLC         alance, June 16th, 2022         e presented at this meeting :         05/19,05/17 AJOB Director fees/exp         6310 director fees         150.00         6310 05/17 AJOB         150.00         6310 05/17 AJOB         150.00         6310 director fees         150.00         6514 payroll taxes         6310 director fees         150.00         6514 payroll taxes         150.00         6514 payroll taxes         11.47-         1ke; 05/19 Director fees/exp	165.00 1,176,916.36 277.05 138.53 138.53
1189 McGinnis L Beginning cash ba less checks to be 1190 Tim Stine; 1191 Mike Whita 1192 Gregg Miel 1193 Darrell Ja 1194 Norton Ros	.ochridge; inv 256918 Atasc 1692 LLC         alance, June 16th, 2022         e presented at this meeting :         .05/19,05/17 AJOB Director fees/exp         6310 director fees         .05/19,05/17 AJOB Director fees/exp         6310 director fees         .05/19 Director fees/exp         6310 director fees         .05/19 Director fees/exp         6310 director fees         .05/19 Director fees/exp	165.00 1,176,916.36 277.05 138.53 138.53 103.53 8,539.86
1189 McGinnis L Beginning cash ba less checks to be 1190 Tim Stine; 1191 Mike Whita 1192 Gregg Miel 1193 Darrell Ja 1194 Norton Ros 1195 Myrtle Cru	.ochridge; inv 256918 Atasc 1692 LLC         alance, June 16th, 2022         e presented at this meeting :         . 05/19,05/17 AJOB Director fees/exp         6310 director fees         . 05/19,05/17 AJOB         . 05/19,05/17 AJOB         . 05/19,05/17 AJOB         . 05/19,05/17 AJOB         . 05/17 AJOB         . 05/17 AJOB         . 05/19 Director fees         . 05/19 Director fees/exp	165.00 1,176,916.36 277.05 138.53 138.53 103.53 8,539.86 2,163.35

.

## HARRIS CO. MUD # 132

HAKKIS CO. MUD # 132	
Cash Report for Meeting of June 16th, 2022 Page : 3	
6135 r&m water 44,270.71 6135 r&m water plant 8,455.15 6275 inspections 300.00 6324 laboratory expenses 880.00 6342 chemicals wp 4,291.65 6235 AMR meter repl 180.40 1108 RCF The: 4220678 (5220605 (522) (52 (52 (1401 ong thru, 5/20)	
1198 BGE Inc;       4220678/5220695/852/57/59/1401 eng thru 5/20         6322       5220859 gen eng       7,879.81         6322       5220695 LS1 site       2,596.47         6322       5220857 pt hole2       2,379.65         6322       5220878 pt hole2       2,379.65         6322       5220852 topo 8/9h       510.20         6322       5221401 ss rehab       12,477.57	26,337.44
1199 Atascocita Joint Operations Board; Jun Sch B&C 6201 schedule B cost 20,675.91 6201 schedule C cost 18,019.76	38,695.67
1200 Android Construction Serv LLC; PayEst 14 waterline replPH2 1201 Compact TX Contracting Inc; PayEst 2final Golf Crse Drainage 1202 Opendoor Labs Inc; 19931 Eighteenth Fairway dr, pym ref 1203 Clifton Horn; 8114 Pine Green, dep ref 2161 customer meter depos 75.00 1150 less final bill 39.40-	
1204 Stacy Hopfensperger; 20519 Riverside Pines dr, dep ref 2161 customer meter depos 65.00 1150 less final bill 54.84-	10.16
1205 Adrianne Perkins; 8311 Shoregrove dr, dep ref 2161 customer meter depos 65.00 1150 less final bill 59.70-	5.30
1206 Renu Property MGT Texas LLC; 8223 Magnolia Glen dr, pymtref.1207 Rosario Moran; 20334 Spoonwood dr, dep ref1208 Michael Nasra; 6803 Kingwood Glen dr, dep ref2161 customer meter depos2161 customer meter depos1150 less final bill56.00-	65.00 65.00 9.00
1209 Bridge Tower Properties LLC; 18819 Atasca Oaks dr, dep ref 2161 customer meter depos 75.00 1150 less final bill 56.00-	19.00
1210 Back Nora Jansone; 18734 Atasca Oaks dr, dep ref 2161 customer meter depos 65.00 1150 less final bill 56.00-	9.00
1211 Texas State Comptroller; unclaimed property 1212 West Harris County Regional Water Authority; billing 1213 Hudson Energy; 5 acts 1214 CenterPoint Energy; 5 loc	
previous cash balance 880,629.47 05/09-05/31 13 receipts 415,982.40 25 current checks < 214,825.75 other disbursements < 119,695.51 ending cash balance	962,090.61
= GENERAL OPERATING FUNDS AVAILABLE June 16th, 2022	\$962,090.61

\$962,090.61

## Operating Budget for Fiscal Year Ending 5/31/2022 Comparison as of 05/19/2022 Recap of Revenues and Expenditures

June 16, 2022 report

	1110	.,					
						12 months	
	Cur	rent Period		Annual	Fiscal	Year-to-Date	1
REVENUES	Actual	Budget	Variance	Budget	Actual	Budget	Variance
Operating Revenue	371,093.91	314,500	56,594	4,836,300	4,978,537.73	4,836,300	142,238
Water Revenue	84,994.61	55,000	29,995	700,000	661,690.02	700,000	(38,310)
Sewer Revenue	50,480.96	55,000	(4,519)	660,000	634,817.78	660,000	(25, 182)
Surface Water Conversion	82,547.51	72,000	10,548	1,051,300	962,474.25	1,051,300	(88,826)
Shared LS(#1)	7,860.33	6,500	1,360	78,000	108,046.76	78,000	30,047
Penalty & Interest	5,178.15	6,000	(822)	72,000	73,372.18	72,000	1,372
Maintenance Taxes	0.00	0	0	510,000	505,000.00	510,000	(5,000)
Strategic Partnership Rev	140,032.35	120,000	20,032	1,765,000	2,032,891.84	1,765,000	267,892
Miscellaneous	0.00	0	0	0	244.90	0	245
Non-Operating Revenue	4,043.58	4,500	(456)	54,000	171,146.45	54,000	117,146
Taps & Inspections	2,099.11	2,500	(401)	30,000	159,480.70	30,000	129,481
Interest Income	1,944.47	2,000	(56)	24,000	11,665.75	24,000	(12,334)
Miscellaneous	0.00	0	0	0	0.00	0	0
TOTAL REVENUES	375,137.49	319,000	56,137	4,890,300	5,149,684.18	4,890,300	259,384

May 2022

	Current Period		Annual	Fiscal Year-to-Date			
EXPENDITURES	Actual	Budget	Variance	Budget	Actual	Budget	Variance
	· · · · · · · · · · · · · · · · · · ·						
Operating	293,630.68	273,457	(20,174)	3,233,739	3,315,531.91	3,233,739	(81,793)
District Management	657.64	2,064	1,406	55,183	63,754.99	55,183	(8,572)
District Consultants	45,929.69	25,935	(19,995)	330,720	370,121.96	330,720	(39,402)
District Operations	247,043.35	245,458	(1,585)	2,847,836	2,881,654.96	2,847,836	(33,819)
Non-Operating	39,564.35	177,500	137,936	2,910,500	2,335,844.19	2,910,500	574,656
TOTAL EXPENDITURES	333,195.03	450,957	117,762	6,144,239	5,651,376.10	6,144,239	492,863
SURPLUS OR (DEFICIT)	41,942.46	(131,957)	173,899	(1,253,939)	(501,691.92)	(1,253,939)	752,247
Net Operating Income	77,463.23	41,043	36,420	1,602,561	1,663,005.82	1,602,561	60,445
Net Non-Operating Income	(35,520.77)	(173,000)	137,479	(2,856,500)	(2,164,697.74)	(2,856,500)	691,802

### () indicates an unfavorable variance

Beginning Balance	8,532,684.10		8,099,504.63
Net Surplus or (Deficit)	41,942.46		(501,691.92)
Deposits Received	1,600.00		27,383.55
Deposits Refunded	(475.00)		(11,320.60)
TxDOT Reimbursement	0.00		961,875.90
Ending Balance	8,575,751.56		8,600,765.56
-		0.00	
Cash Report Balance	8,575,751.56		
Customer Deposits	212,615.09		962,090.61 OR
Operating Reserve	2,000,000.00		<u>7,613,660.95</u> OP
Capital Projects Reserve	4,000,000.00		8,575,751.56
Debt Service Reserve	0.00		
Net Funds Available	2,363,136.47		

#### HARRIS COUNTY M.U.D. # 132

Operating Budget for Fiscal Year Ending 5/31/2022 Comparison as of 05/19/2022 Breakout of Expenditures

		rrent Period Budaet	Varianco	Annual Budget	Actual	Fiscal N Budget	ear-to-Date Variance
EXPENDITURES	Actual	Budget	Variance	Budget	Actual	Duugei	vallance
DISTRICT MANAGEMENT	657.64	2,064.00	1,406	55,183	63,754.99	54,993	(8,762)
Director Fees	750.00	1,050.00	300	13,350	14,250.00	13,800	(450)
Payroll Tax	-92.36	364.00	456	503	1,088.99	(137)	(1,226)
Election Expense	0.00	0.00	0	3,000	0.00	3,000	3,000
Travel Expenses/Registration	- 0.00	650.00	650	650	6,217.00	650	(5,567)
Membership Dues	0.00	0.00	0	680 37,000	700.00 41,499.00	680 37,000	(20)
Insurance & Bonds	0.00	0.00	0	37,000	41,499.00	37,000	(4,499)
DISTRICT CONSULTANTS	45,929.69	25,935.00	(19,995)	330,720	370,121.96	331,220	(38,902)
Legal Fees	8,539.86	5,500.00	(3,040)	60,000	85,591.16	60,500	(25,091)
Auditing Fees	0.00	0.00	0	17,500	17,500.00	17,500	0
Engineering - General	23,957.79	7,000.00	(16,958)	92,000	105,224.58	92,000	(13,225)
Financial Advisor Fees	0.00	0.00	0	0	0.00	0	0
Accounting Fees	2,000.00	1,935.00	(65)	23,220 <b>138,000</b>	24,915.00 <b>136,891.22</b>	23,220 138,000.00	(1,695)
Operator Operator Fees - General	<b>11,432.04</b> 11,432.04	<b>11,500.00</b> 11,500.00	<i>68</i> 68	138,000	136,891.22	138,000.00	<i>1,109</i> 1,109
Operator Fees - Special	0.00	0.00	08	130,000	0.00	100,000	1,109
	0.00	0.00	U	Ū	0.00	-	Ť
DISTRICT OPERATIONS	247,043.35	245,458.00	(1,585)	2,847,836	2,881,654.96	2,856,486	(25,169)
– Repairs and Maintenance	81,807.76	70,000.00	(11,808)	840,000	1,013,772.70	840,000	(173,773)
R&M - Water Plant	8,455.15	15,000.00	6,545	180,000	147,627.84	180,000	32,372
R&M - Water Distribution	44,270.71	25,000.00	(19,271)	300,000	567,929.79	300,000	(267,930)
R&M - Wastewater Collection	28,916.90 0.00	25,000.00 5,000.00	(3,917)	300,000 60,000	291,553.75 6,496.32	300,000 60,000	8,446
R&M - Storm Water Collection R&M - General	165.00	0.00	5,000 (165)	00,000	165.00	00,000	53,504 (165)
Atascocita Central Plant	38,695.67	38,708.00	12	396,886	362,765.56	396,886	34,120
Purchased Sewer Service "B"	20,675.91	21,370.00	694	256,330	255,796.84	256,330	533
Purchased Sewer Service "C"	18,019.76	17,338.00	(682)	208,056	207,836.77	208,056	219
Major Repairs / Adjustments	0.00	0.00	0	-67,500	-100,868.05	(67,500)	33,368
R&M - Shared Lift Stations **	0.00	2,500.00	2,500	30,000	65,238.38	30,000	(35,238)
Bulk Water Purchased	0.00	0.00	0	0	0.00	0	0
Laboratory Fees	880.00	500.00	(380)	6,000 36,000	7,593.76 47,081.38	6,000 36,000	(1,594)
Chemicals Permits & Assessments	4,291.65 0.00	3,000.00 0.00	(1,292) 0	38,000 13,400	47,081.38	38,000 19,800	(11,081) 6,502
WHCRWA	108,709.70	110,000.00	1,290	1,274,500	1,149,187.40	1,278,000	128,813
Utilities	9,672.16	10,000.00	328	118,300	107,001.05	118,300	11,299
Office Expense, Postage	2,986.41	4,000.00	1,014	51,000	47,510.50	50,500	2,990
District Communications	0.00	250,00	250	3,750	800.00	3,000	2,200
Drainage Channel Maint(Stuckey's)	0.00	6,500.00	6,500	78,000	55,014.37	78,000	22,986
Miscellaneous	0.00	0.00	0	0	12,391.96	0	(12,392,
NON-OPERATING	39,564.35	177,500	137,936	2,910,500	2,335,844	2,771,500	693,898
Cost of Taps and Inspections	300.00	1.500.00	1,200	19,000	57,713.42	19,000	(38,713)
Major Projects	36,884.70	150,000.00	113,115	2,435,000	1,995,149.21	2,335,000	598,093
131-151 Interconnect	0.00	0.00	0	0	0.00	0	. 0
WP#2 HPT Addition	0.00	0.00	0	0	0.00	0	0
Waterline Replacement Ph. 1	0.00	0.00	0	0	0.00	0	0
Waterline Replacement Ph. 2	30,501.00	0.00	(30,501)	1,470,000	1,321,906.79	1,470,000	148,093
Waterline Replacement Ph. 3	0.00	150,000.00	150,000	550,000	0.00	450,000	450,000
Lift Station Nos. 2 & 3 Rehab Water Plant Rehabilitation	0.00 0.00	0.00 0.00	0 0	180,000 120,000	132,778.13 227,700.00	180,000 120,000	47,222
FM 1960 Utility Relocation	0.00	0.00	0	120,000	209,070.79	120,000	(107,700) (209,071
Smart Meters	180.40	0.00	(180)	115,000	20,868.50	115,000	94,132
Point Holes 8 & 9 Drainage Impr	6,203.30	0.00	(6,203)	0	82,825.00	0	(82,825
Weir & Slope Rebuild	0.00	26,000.00	0	0	0	72,000	C
Engineering on Major Projects	2,379.65	26,000.00	23,620	456,500	282,981.56	417,500	134,518
WP#2 HPT Addition	0.00	0.00	0	0	0.00	0	6
Waterline Replacement Ph. 2	0.00	0.00	0	60,000	65,157.83	60,000	(5,158
Waterline Replacement Ph. 3 Waterline Replacement Ph. 4	0.00 0.00	10,000.00 15,000.00	10,000	127,000 120,000	56,299.41 0.00	123,000 85,000	66,701
Lift Station Nos. 2 & 3 Rehab	0.00	0.00	15,000 0	7,500	16,411.14	7,500	85,000 (8,91)
Water Plant Rehabilitation	0.00	0.00	0	30,000	45,541.87	30,000	(15,54)
FM 1960 Utility Relocation	0.00	0.00	0	100,000	47,832.90	85,000	37,16
•	0.00	0.00	0	12,000	5,189.44	23,000	17,81
Legal-FM 1960 Utility Reloc			1.000	, 0	0.00	4,000	
Legal-FM 1960 Utility Reloc RRA/ERA AWIA <b>S/B 0.00</b>	0.00	1,000.00	1,000				4,000
RRA/ERA AWIA S/B 0.00 Kings River Dr Drainage Impr	0.00	0.00	0	0	42,385.46	0	4,000 (42,38:
RRA/ERA AWIA S/B 0.00							

Cash Report Balance Customer Deposits On File Operating Reserve <b>Capital Projects Reserve</b> Debt Service Reserve Net Funds Available	Beginning Balance SURPLUS OR (DEFICIT) Deposits Received Deposits Refunded TxDOT Reimbursement Ending Cash Report Balance	TOTAL REVENUES TOTAL EXPENDITURES	Non-Operating Revenue Taps & Inspections Interest Income Miscellaneous	<b>REVENUES</b> Operating Revenue Water Revenue Surface Water Conversion Shared Lift Station (#1) Penalty & Interest Maintenance Taxes Strategic Partnership Rev Miscellaneous
7,969,427 204,701 2,000,000 4,000,000 0 1,764,727	8,099,505 ( <b>131,954</b> ) 2,352 -475 0 7,969,427	379,498 511,453	2,820 2,406 415 0	Actuals June 376,678 32,113 49,907 71,499 6,307 5,105 0 211,645
7,827,820 204,701 2,000,000 4,000,000 0 1,623,120	7,969,427 (142,557) 1,480 -530 0 7,827,820	391,390 533,946	4,256 2,385 1,870.39 0	Actuals July 387,134 57,632 55,099 87,618 21,905 5,106 10,000 149,631 143
7,901,549 204,701 2,000,000 4,000,000 0 1,696,849	7,827,820 72,639 1,090 0 7,901,549	354,499 281,860	2,883 2,245 638 0	Actuals August 351,616 40,321 50,908 81,956 6,086 6,752 0 165,594
7,464,527 204,701 2,000,000 4,000,000 0 1,259,826	7,901,549 ( <b>437,909</b> ) 2,032 -1,145 0 7,464,527	469,603 907,512	4,969 4,525 444 0	Actuals September 79,758 59,063 121,955 0 6,420 5,000 192,437 0
7,351,758 204,701 2,000,000 4,000,000 0 1,147,057	7,464,527 (112,893) 2,050 -1,926 0 7,351,758	463,250 576,142	70,961 70,782 179 0	Actuals October 392,289 57,866 53,904 96,709 17,862 7,180 0 158,767 0
7,393,777 204,701 2,000,000 4,000,000 0 1,189,077	7,351,758 <b>39,889</b> 3,125 -995 0 7,393,777	373,474 333,585	3,012 2,835 177 0	Actuals 370,462 44,873 55,911 83,551 10,161 6,845 15,000 154,121 0
7,416,885 204,701 2,000,000 4,000,000 1,212,185	7,393,777 <b>22,067</b> 1,442 -400 0 7,416,885	486,702 464,635	62,287 62,108 179 0	Actuals December 424,414 71,875 52,351 69,604 7,749 7,749 7,481 30,000 185,353 0
7,588,831 204,701 2,000,000 4,000,000 0 1,384,130	7,416,885 <b>170,251</b> 1,694 0 7,588,831	559,076 388,825	<b>5,918</b> 2,781 3,137 0	Actuals January 553,158 53,727 52,733 70,670 4,264 5,556 220,000 146,207 0
7,853,294 208,087 2,000,000 4,000,000 0 1,645,207	7,588,831 263,838 5,115 -4,490 0 7,853,294	792,005 528,167	<b>47,100</b> 2,192 411 44,498	Actuals February 744,904 50,373 64,029 4,532 7,069 190,000 392,996 0
7,751,532 210,890 2,000,000 4,000,000 0 1,540,642	7,853,294 (103,331) 2,455 -885 0 7,751,532	328,816 432,148	-40,580 2,844 1,074 (44,498)	Actuals March 59,396 52,428 70,905 17,651 7,960 25,000 136,107 0
8,532,684 212,070 2,000,000 4,000,000 0 2,320,614	7,751,532 (183,674) 2,950 0 961,876 8,532,684	176,234 359,908	3,475 2,277 1,197 0	Actuals April 43,281 51,659 61,431 3,669 2,719 10,000 0 0
8,575,752 212,615 2,000,000 4,000,000 0 2,363,136	8,532,684 <b>41,942</b> 1,600 -475 0 8,575,752	375,137 333,195	4,044 2,099 1,944 0	Forecast May 371,094 84,995 50,481 82,548 7,860 5,178 5,178 0 140,032 0
8,575,752 212,615 2,000,000 4,000,000 0 2,363,136	8,099,505 ( <b>501,692</b> ) 27,384 -11,321 <u>961,876</u> 8,575,752	5,149,684 5,651,376	171,146 159,481 11,666 10,00 10,00 10,00 10,00 10,00	<b>Total</b> Actuals 4,978,538 661,690 634,818 962,474 108,047 73,372 505,000 2,032,892 245

HARRIS COUNTY M.U.D. # 132 Total Actuals for year end 5/31/2022 Recap of Revenues and Expenditures

NON-OPERATING Cost of Taps and Inspections Major Projects 131-151 Interconnect WP#2 HPT Addition Waterline Replacement Ph. 1 Waterline Replacement Ph. 2 Water Plant Rehabilitation FM 1960 Utility Relocation Smart Meters Point Holes 8 & 9 Drainage Impr Weir & Stope Rebuild Engineering on Major Projects WP#2 HPT Addition Waterline Replacement Ph. 3 Waterline Replacement Ph. 3 Waterline Replacement Ph. 4 Lift Station Nos. 2 & 3 Rehab Water Plant Rehabilitation FM 1960 Utility Relocation Legal-FM 1960 Utility Relocation RRAJERA AWIA Kings River Dr Drainage Impr Point Holes 2 Drainage Channel TOTAL EXPENDITURES	DISTRICT OPERATIONS Repairs and Maintenance R&M Water Distribution R&M Water Distribution R&M Storm Water Collection R&M General Atsococita Central Plant Purchased Sewer Service "C" Purchased Sewer Service "C" Purchased Sewer Service "C" Major Repairs / Adjustments Shared Lift Stations Operations Bulk Water Purchased Laboratory Fees Chemicals Permits & Assessments WHCRWA Utilities Office Expense, Postage District Communications Drainage Channel Maintenenace Miscellaneous"	EXPENDITURES DISTRICT MANAGEMENT Director Fees Payroll Tax Election Expense Travel Expenses/Registration Membership Dues Insurance & Bonds DISTRICT CONSULTANTS Legal Fees Auditing Fees Engineering Fees Financial Advisor Fees Accounting Fees Operator Operator Fees - General Operator Fees - Special
221,805 1,541 168,362 57,708 57,708 51,912 51,912 12,100 12,100 12,5000 12,5000 12,5000 12,5000 12,5000 12,5000 12,5000 12,50000	246,721 24,979 4,492 15,671 4,816 21,375 17,178 40,599 40,599 40,599 3,008 3,008 107,692 3,841 3,780 223,734 0	Actuals 4,506 2,100 2,100 2,039 2,039 2,039 3,573 3,573 3,573 3,573 3,573 3,573 3,573 3,573 3,573 3,573 3,573 3,14,000 7,578 11,335 11,335 11,335 11,335
265,226 1,133 215,563 40,950 40,950 40,950 40,950 8,100 14,090 14,090 14,090 1,105 4,364 18,000 2,868 0 2,868 0 533,946	236,355 92,927 9,920 59,704 23,303 27,375 16,617 16,617 16,617 16,617 16,617 16,617 16,617 16,617 16,617 16,617 16,617 1,375 0 93,156 4,580 0 93,156 114 4,880 1,999 1,999	Actuals July 3,115 1,500 (115) 1,730 1,730 1,730 1,730 1,765 8,071 7,447 7,447 7,447 7,447 1,765 11,765 11,765
108,331 1,589 1,589 1,589 1,589 0 106,742 0 106,742 0 8,100 6,470 6,470 6,470 6,470 7,375 2,355 82,442 0 7,375 2,355 82,442 0 0 7,375 2,355 82,442 0 0 7,375 2,355 82,442 0 0 0 7,375 0 0 0 0 0 0 0 0 0 0 0 0 0 0 0 0 0 0 0	147,128 61,450 2,913 27,121 38,282 21,375 16,907 16,907 2,952 2,952 20,300 19,337 4,201 0 0 0 0 0 20,300 20,5000 20,5000 20,5000 20,5000 20,5000 20,5000 20,5000 20,50000000000	Actuals August 1,050 (80) 0 0 0 0 0 0 0 0 0 0 0 0 0 0 0 0 0 0
576,385 3,723 618,122 0 456,143 0 161,979 0 (45,460) 9,600 6,250 6,250 0 (58,442) (58,442) (2,868) 0 (2,868) 0 (2,868) 0 (2,868) 0 (2,865) 0 (2,85	<b>296,875</b> <b>161,978</b> <b>16,599</b> 105,559 105,557 39,422 0 <b>(61,319)</b> 21,375 <b>18,174</b> (100,868) 0 7,066 7,066 5,941 0 11,556 5,941 14,721	Actuals September 1,118 900 643 643 0 (425) 0 (425) 0 (425) 0 (425) 0 0 (425) 0 0 1,423 3,135 7,423 3,500 8,796 8,796 1,148 0 0 1,148 0 0 0 0 1,148 1 8 1 1 1 8 1 1 1 1 8 1 1 1 1 1 1 1
168,804 121,285 121,824 121,824 0 74,898 1,423 32,695 6,250 6,250 6,250 6,250 6,250 6,142 6,109 1,460 6,112 6,109 1,109 1,109 1,109 1,109	<b>332,555</b> <b>51,868</b> <b>12,143</b> <b>12,143</b> <b>12,143</b> <b>17,216</b> <b>17,216</b> <b>17,158</b> <b>17,158</b> <b>17,158</b> <b>17,158</b> <b>17,158</b> <b>17,158</b> <b>17,158</b> <b>17,255</b> <b>17,158</b> <b>17,266</b> <b>17,266</b> <b>17,266</b> <b>17,266</b> <b>17,276</b> <b>17,276</b> <b>17,276</b> <b>17,276</b> <b>17,276</b> <b>17,276</b> <b>17,276</b> <b>17,276</b> <b>17,276</b> <b>17,276</b> <b>17,276</b> <b>17,276</b> <b>17,276</b> <b>17,276</b> <b>17,276</b> <b>17,276</b> <b>17,276</b> <b>17,276</b> <b>17,276</b> <b>17,276</b> <b>17,276</b> <b>17,276</b> <b>17,276</b> <b>17,276</b> <b>17,276</b> <b>17,276</b> <b>17,276</b> <b>17,276</b> <b>17,276</b> <b>17,276</b> <b>17,276</b> <b>17,276</b> <b>17,276</b> <b>17,276</b> <b>17,276</b> <b>17,276</b> <b>17,276</b> <b>17,276</b> <b>17,276</b> <b>17,276</b> <b>17,276</b> <b>17,158</b> <b>17,158</b> <b>17,276</b> <b>17,158</b> <b>17,158</b> <b>17,158</b> <b>17,158</b> <b>17,158</b> <b>17,158</b> <b>17,158</b> <b>17,158</b> <b>17,158</b> <b>17,158</b> <b>17,158</b> <b>17,158</b> <b>17,158</b> <b>17,158</b> <b>17,158</b> <b>17,158</b> <b>17,158</b> <b>17,158</b> <b>17,158</b> <b>17,158</b> <b>17,158</b> <b>17,158</b> <b>17,158</b> <b>17,158</b> <b>17,158</b> <b>17,158</b> <b>17,158</b> <b>17,158</b> <b>17,158</b> <b>17,158</b> <b>17,158</b> <b>17,158</b> <b>17,158</b> <b>17,158</b> <b>17,158</b> <b>17,158</b> <b>17,158</b> <b>17,158</b> <b>17,158</b> <b>17,158</b> <b>17,158</b> <b>17,158</b> <b>17,158</b> <b>17,158</b> <b>17,158</b> <b>17,158</b> <b>17,158</b> <b>17,158</b> <b>17,158</b> <b>17,275</b> <b>17,158</b> <b>17,158</b> <b>17,158</b> <b>17,158</b> <b>17,158</b> <b>17,158</b> <b>17,158</b> <b>17,158</b> <b>17,158</b> <b>17,168</b> <b>17,168</b> <b>17,168</b> <b>17,178</b> <b>17,188</b> <b>17,59</b> <b>17,188</b> <b>17,59</b> <b>17,199</b> <b>17,199</b> <b>17,199</b> <b>17,199</b> <b>17,199</b> <b>17,199</b> <b>17,199</b> <b>17,199</b> <b>17,199</b> <b>17,199</b> <b>17,199</b> <b>17,199</b> <b>17,199</b> <b>17,199</b> <b>17,199</b> <b>17,199</b> <b>17,199</b> <b>17,199</b> <b>17,199</b> <b>17,199</b> <b>17,199</b> <b>17,199</b> <b>17,199</b> <b>17,199</b> <b>17,199</b> <b>17,199</b> <b>17,199</b> <b>17,199</b> <b>17,199</b> <b>17,199</b> <b>17,199</b> <b>17,199</b> <b>17,199</b> <b>17,199</b> <b>17,199</b> <b>17,199</b> <b>17,199</b> <b>17,199</b> <b>17,199</b> <b>17,199</b> <b>17,199</b> <b>17,199</b> <b>17,199</b> <b>17,199</b> <b>17,199</b> <b>17,199</b> <b>17,199</b> <b>17,199</b> <b>17,199</b> <b>17,199</b> <b>17,199</b> <b>17,199</b> <b>17,199</b> <b>17,199</b> <b>17,199</b> <b>17,199</b> <b>17,199</b> <b>17,199</b> <b>17,199</b> <b>17,199</b> <b>17,199</b> <b>17,199</b> <b>17,199</b> <b>17,199</b> <b>17,199</b> <b>17,199</b> <b>17,199</b> <b>17,199</b> <b>17,199</b> <b>17,199</b> <b>17,199</b> <b>17,199</b> <b>17,199</b> <b>17,199</b> <b>17,199</b> <b>17,199</b> <b>17,199</b> <b>17,199</b> <b>17,199</b> <b>17,199</b> <b>17,199</b> <b>17,199</b> <b>17,199</b> <b>17,199</b> <b>17,199</b> <b>17,199</b> <b>17,199</b> <b>17,199</b> <b>17,199</b> <b>17,199</b> <b>17,199</b> <b>17,199</b> <b>17,199</b> <b>17,199</b> <b>17,199</b> <b>17,199</b> <b>17,</b>	Actuals 42,892 750 (57) 6,540 41,499 41,499 31,892 6,540 11,027 2,650 11,675 11,675 11,675
183,356 146,869 58,403 58,403 53,505 53,505 34,961 0 34,972 34,972 34,972 34,972 4,800 (1,109) (1,109) 13,346 3333,585 0	124,918 55,217 9,928 27,942 18,242 18,242 18,242 17,944 17,944 17,944 17,944 17,944 5,467 5,467 7,308 9,503 3,885 2,674 0 0	Actuals November 831 (69) (69) (69) (69) (69) (69) (69) (69)
196,277 164,997 164,997 19,545 10,709 49,545 10,709 26,286 4,800 4,800 5,583 3,750 0 12,152 0 12,152 0	241,003 81,488 7,580 59,883 14,025 21,375 21,375 17,183 0 93,219 93,219 11,417 3,752 3,752 3,752 3,752 3,752 3,753 0 93,219 11,417 3,690 3,037 0 8,037 0 0	Actuals December 1,631 900 321 0 410 0 5,723 6,594 0 5,737 2,065 11,327 11,327
131,784 91,701 0 34,120 56,745 56,745 836 839,547 0 4,758 6,360 6,360 6,360 6,360 2,484 4,758 6,360 2,484 10,624 10,624	225,723 84,195 30,2185 50,196 21,375 17,383 21,375 17,383 21,375 17,383 91,925 91,925 91,925 3,862 3,862 1,037 1,884	Actuals January 1,905 (103) (103) (103) (103) (103) (103) (103) (103) (1103) (103) (1103) (1101) (1000) (1101) (1000) (1101) (1000) (1101) (1000) (10
170,050 132,6414 131,942 0 109,172 0 22,770 11,694 11,694 11,694 800 11,694 0 11,694 2,055 2,055 3,155 528,167	327,731 87,219 87,367 68,3867 68,380 11,522 21,375 21,375 21,375 21,375 21,375 3,712 3,712 3,712 3,712 3,712 3,713 166,859 166,859 166,859 166,859 166,859 166,859 166,859 1,537 750 1,537	Actuals February 3,467 (138) (138) 0 1,800 (138) 0 1,800 1,800 2,6,919 5,710 7,767 7,767 2,038 11,404 11,404
158,042 2,796 192,296 115,673 0 115,673 0 115,673 0 115,673 0 115,673 0 115,673 0 115,673 0 115,673 0 16,622 76,622 0 16,622 0 16,622 0 16,622 0 16,623 0 0 14,5,673 0 0 0 0 2,568 0 0 0 0 0 0 0 0 0 0 0 0 0 0 0 0 0 0 0	238,876 153,785 19,6734 87,668 46,408 46,408 21,375 21,375 21,375 21,375 5,124 5,1245 5,1245 5,1285	Actuals March 750 562 0 0 562 0 0 0 11,259 0 11,259 0 11,259 0 2,000 10,963 10,963
<b>96,736</b> <b>85,567</b> <b>85,567</b> <b>85,567</b> <b>10,735</b> <b>10,735</b> <b>10,735</b> <b>10,735</b> <b>10,735</b> <b>10,735</b> <b>10,735</b> <b>10,735</b> <b>10,735</b> <b>10,735</b> <b>1,784</b> <b>359,908</b>	235,211 96,343 44,107 35,3167 35,3167 10,364 6,496 21,375 21,375 16,817 0 0 85,678 95,678 95,678 4,617 0 0 0 157 0 0 0 0 0 0 0 0 0 0 0 0 0 0 0 0 0 157 0 157 0 0 0 0 0 0 157 0 157 0 157 0 157 0 157 0 157 0 157 157 157 157 157 157 157 157 157 157	Actuals April 1,350 (150) 0 26,611 8,093 5,404 11,113 11,113 0
39,564 36,885 0 30,501 30,501 180 6,203 2,380 2,380 0 2,380 0 2,380 0 2,380 0 0 0 0 0 0 0 0 0 0 0 0 0 0 0 0 0 0	247,043 81,800 8,807 28,917 28,917 28,917 20,676 20,676 20,676 18,020 108,710 108,710 2,967 2,9777 2,9777 2,9777 2,97777 2,97777 2,97777777777	Actuals May 858 750 (92) 0 0 23,958 23,958 23,958 2,000 71,432 11,432
2,316,360 1,975,665 0 1,321,907 1,321,907 132,778 227,700 209,071 132,778 2,325 82,325 82,325 82,325 82,325 82,325 82,325 82,325 82,325 82,325 82,325 82,325 82,325 44,411 45,542 47,833 5,183 5,185 4,184 42,385 4,1854,185 4,1854,185	2,881,655 1,013,773 147,628 567,930 291,554 6,496 65,238 65,238 65,238 1,149,187 107,001 47,081 47,081 47,081 47,081 13,298 1,149,187 107,001 47,511 12,392 800 55,014 12,392 800	Total Actuals 63,755 14,250 6,217 6,217 41,499 370,122 370,122 370,122 370,122 370,122 370,122 370,122 370,122 370,122 105,225 136,891 136,891 136,891 0

# HARRIS COUNTY M.U.D. # 132 Total Actuals for year end 5/31/2022 Breakout of Expenditures

-7-

#### HC MUD 132 - City of Houston SPA Revenue

2013-2014	\$1,474,848.66
2014-2015	\$1,371,303.15
2015-2016	\$1,662,643.30
2016-2017	\$1,689,937.27
2017-2018	\$1,789,328.31

201	8-20	19
-----	------	----

Report date	Chck date	SPA date	Amount
7/19/2018	6/7/18	Mar 2018	177,157.32
8/16/2018	7/6/18	Apr 2018	132,507.43
9/20/2018	8/14/18	May 2018	144,374.99
10/18/2018	9/7/18	Jun 2018	158,981.06
11/15/2018	10/10/18	Jul 2018	132,991.92
12/13/2018	11/9/18	Aug 2018	132,986.54
1/17/2019	12/10/18	Sept 2018	147,739.96
2/21/2019	1/9/19	Oct 2018	145,314.89
3/21/2019	2/7/19	Nov 2018	129,390.52
4/18/2019	3/7/19	Dec 2018	196,350.53
5/16/2019	4/4/19	Jan 2019	113,547.83
6/20/2019	5/10/19	Feb 2019	132,871.83
	Total		\$1,744,214.82

2019-2020			
Report date	Chck date	SPA date	Amount
7/18/2019	6/7/19	Mar 2019	152,017.84
8/15/2019	7/15/19	Apr 2019	139,490.52
9/19/2019	8/8/19	May 2019	138,741.56
10/17/2019	9/16/19	June 2019	161,104.01
11/21/2019	10/10/19	July 2019	136,418.68
12/19/2019	11/13/19	Aug 2019	133,792.89
1/16/2020	12/6/19	Sep 2019	155,461.86
2/20/2020	1/13/20	Oct 2019	137,557.60
3/19/2020	2/7/20	Nov 2019	149,539.09
4/16/2020	3/7/20	Dec 2019	205,115.59
5/21/2020	4/14/20	Jan 2020	125,736.55
6/18/2020	5/8/20	Feb 2020	113,811.76
	Total		\$1,748,787.95

#### 2020-2021

2020-2021				2021-2022			
Report date	Chck date	SPA date	<u>Amount</u>	Report date	Chck date	SPA date	<u>Amount</u>
7/16/2020	7/10/20	Mar 2020	147,691.11	7/15/2021	6/8/21	Mar 2021	211,645.44
8/20/2020	7/10/20	Apr 2020	122,005.57	8/19/2021	7/12/21	Apr 2021	149,631.07
9/17/2020	8/7/20	May 2020	148,029.99	9/16/2021	8/9/21	May 2021	165,594.24
10/15/2020	9/10/20	Jun 2020	169,937.67	10/21/2021	9/9/21	Jun 2021	192,436.73
11/19/2020	10/14/20	Jul 2020	138,251.12	11/18/2021	10/11/21	Jul 2021	158,767.15
12/17/2020	11/6/20	Aug 2020	138,697.72	12/16/2021	11/3/21	Aug 2021	154,121.05
1/21/2021	12/7/20	Sept 2020	164,238.83	1/20/2022	12/9/21	Sept 2021	185,353.35
2/18/2021	1/8/21	Oct 2020	141,481.17	2/17/2022	1/7/22	Oct 2021	146,207.46
3/18/2021	2/5/21	Nov 2020	147,791.40	3/17/2022	2/9/22	Nov 2021	169,434.08
4/15/2021	3/5/21	Dec 2020	205,706.02	3/17/2022	3/8/22	Dec 2021	223,561.46
5/20/2021	4/8/21	Jan 2021	130,554.68	4/21/2022	4/7/22	Jan 2022	136,107.46
6/16/2021	5/7/21	Feb 2021	128,503.35	6/16/2022	5/27/22	Feb 2022	140,032.35
	Total		\$1,782,888.63		Total		\$2,032,891.84

Total Collected

\$15,296,843.93



Water District Bookkeeping

6/14/2022

Billing APRIL/MAY 2022

#### HARRIS COUNTY MUNICIPAL UTILITY DISTRICT # 132 PRORATA SHARE OF COSTS FOR 8411 FM 1960 E LIFT STATION #1

Billing for invoices p	aid through cash reports for:	HC #132	HC #151	HC #153	Total	
MARCH/APRIL 202	22					-
End of Fiscal Year !	5/31/22	2,058	380	1,292	3,729	Connections
		55.18%	10.18%	34.64%	100.00%	]
	UTILITIES			070 50	0 540 05	CK#
3/24-4/22/22	Hudson Energy @8411 FM1960E	1,389.90	256.42	872.53	2,518.85	
	Hudson Energy @8411 FM1960E	0.00	0.00	0.00	0.00	
3/23-4/21/22	CenterPoint @8411 FM1960E 6989363-4	25.74	4.75	16.16	46.64	
	CenterPoint @8411 FM1960E 6989363-4	0.00	0.00	0.00	0.00	
	OPERATIONS					
MAR	Repairs and Maintenance LS1/ST	1,617.17	298.35	1,015.20	2,930.72	1181
APR	Repairs and Maintenance LS1/ST	11,160.80	2,059.02	7,006.34	20,226.16	1197
	Mowing LS1 Stuckeys inv	0.00	0.00	0.00	0.00	
	Mowing LS1 Stuckeys inv	0.00	0.00	0.00	0.00	
	CURRENT BALANCE DUE	14,193.60	2,618.54	8,910.23	25,722.37	_
						=
	PRIOR BALANCE DUE		0.00	0.00		
	TOTAL BALANCE DUE		2,618.54	8,910.23		
	<u> </u>		L			

Please make your check payable to: Harris County MUD #132 c/o Myrtle Cruz, Inc 3401 Louisiana Street Ste 400 Houston, TX 77002-9552

If you have any questions, please don't hesitate to call or email: Karrie Kay, bookkeeper for the district 713-759-1368 x125 <u>karrie kay@mcruz.com</u>

#### HC MUD 132 TexStar Logic Rate Sheet

		•	one tai de gio i te			
LOGIC.ORG						
Report date	<u>Rate</u>	<u>Net.Asset.Value.</u>	<u>Deposits</u>	<u>Withdrawals</u>	<u>Account Balance</u>	<u>Market Balance</u>
2016 AVG/Total	0.6951	1.000280	\$2,157,027.62	-\$377,981.89	\$1,779,045.73	\$1,779,492.27
2017 AVG/Total	1.1643	1.020593	\$1,544,156.21	\$0.00	\$3,323,201.94	\$3,908,750.12
2018 AVG/Total	2.0575	1.275583	\$2,303,394.52	\$0.00	\$5,626,596.46	\$7,314,575.40
2019 AVG/Total	2.3387	1.150061	\$1,149,687.06	\$1,546,381.64	\$8,322,665.16	\$8,323,214.46
2020 AVG/Total	0.7475	1.000779	\$569,625.62	-\$2,524,678.87	\$6,367,611.91	\$6,369,719.59
2021 AVG/Total	0.0570	1.000075	\$3,883.21	-\$1,260,000.00	\$5,111,495.12	\$5,111,878.48
Current Year						
1/31/2022	0.0875	0.999688	\$341.14	\$460,720.00	\$5,572,556.26	\$5,570,817.62
2/28/2022	0.1080	0.999131	\$190,406.84	-\$225,000.00	\$5,537,963.10	\$5,533,150.61
3/31/2022	0.2493	0.999587	\$25,469.84	\$0.00	\$5,563,432.94	\$5,561,135.24
4/30/2022	0.4195	0.999481	\$11,183.01	\$0.00	\$5,574,615.95	\$5,571,722.72
5/31/2022	0.8113	0.999515	\$1,920.16	\$0.00	\$5,576,536.11	\$5,573,831.49

Prepared for the reporting period ("Period") from	INVESTMENT REPORT, AUTHORIZATION AND REVIEW
5/1/2022	REVIEW
ť	
5/31/2022	

Harris County MUD #132

Report for

	ор Го	fund		AAAm
	OP Logic (TexStar)		Investment Pools	
0.4195%	0.4195%		Rate	
5,574,615.95	5,574,615.95	Book	Beginni	
	0.99948	N.A.V.	Beginning Value for Period	
5,571,722.72	5,571,722.72	Market	Period	
0.00	0.00	Market Value	Gain (Loss) to	
1,920.16	1,920.16	(Withdrawals)	Deposits or	
5,576,536.11	5,576,536.11	Book	Endin	
	0.999515	N.A.V.	Ending Value for Period	
5,573,831.49	5,573,831.49	Market	Priod	

posits         Purchase         Term in         Begin Value         Interest accrued         Deposits or         Ending Value         Date or           0.25%         244,587.16         365         245,009.32         51.93         0.00         245,061.26         8/22/2021         8           0.30%         244,673.62         365         245,184.42         62.34         0.00         245,246.76         8/22/2021         8           0.45%         241,564.66         365         240,643.34         24.52         0.00         245,246.76         8/20/2021         8           I Bank         0.35%         240,000.00         365         240,287.67         73.92         0.00         240,361.59         12/27/2021         1           Nk         0.10%         247,297.10         365         240,916.99         23.03         0.00         240,361.59         12/27/2021         1           0.2892%         1,699,564.28         365         1,702,132.56         446.51         0.00         1,702,579.07	39	wam:	7,279,115.18	1,920.16	446.51	7,273,855.28	365	7,274,180.23	0.3891%	total investments
posits         Purchase         Term in         Begin Value         Interest accrued         Deposits or         Ending Value         Date of           0.25%         244,587.16         365         245,009.32         51.93         0.00         245,061.26         8/22/2021           0.30%         244,673.62         365         245,184.42         62.34         0.00         245,246.76         8/22/2021           1k         0.12%         240,600.63         365         242,449.18         24.52         0.00         242,544.09         7/8/2022           al Bank         0.35%         240,841.11         365         240,287.67         73.92         0.00         240,361.59         12/27/2021           1k         0.10%         240,841.11         365         240,287.67         73.92         0.00         240,361.59         12/27/2021           1k         0.10%         240,841.11         365         240,287.67         73.92         0.00         240,361.59         12/27/2021           1k         0.45%         247,297.10         365         240,916.99         23.03         0.00         240,940.03         1/6/2022           1/2/2022         1/2/27,757.48         1/8/2022         115.85         0.00         247,757.48 <td>162</td> <td></td> <td>1,702,579.07</td> <td>0.00</td> <td>446.51</td> <td>1,702,132.56</td> <td>365</td> <td>1,699,564.28</td> <td>0.2892%</td> <td></td>	162		1,702,579.07	0.00	446.51	1,702,132.56	365	1,699,564.28	0.2892%	
Purchase         Term in         Begin Value         Interest accrued         Deposits or         Ending Value         Date of           0.25%         244,587.16         365         245,009.32         51.93         0.00         245,061.26         8/22/2021           0.30%         244,673.62         365         245,184.42         62.34         0.00         245,246.76         8/22/2021           0.12%         240,660.63         365         242,449.18         94.90         0.00         240,667.87         3/8/20/2021           0.45%         241,564.66         365         242,449.18         94.90         0.00         242,544.09         7/8/2021           0.35%         240,000.00         365         240,287.67         73.92         0.00         240,361.59         12/27/2021           0.10%         240,841.11         365         240,916.99         23.03         0.00         240,940.03         1/6/2022	1/8/2023	1/8/2022	247,757.48	0.00	115.85	247,641.62	365	247,297.10	0.45%	OA Allegiance Bank
Purchase         Term in         Begin Value         Interest accrued         Deposits or         Ending Value         Date of           0.25%         244,587.16         365         245,009.32         51.93         0.00         245,061.26         8/22/2021           0.30%         244,673.62         365         245,184.42         62.34         0.00         245,246.76         8/22/2021           0.12%         240,600.63         365         240,643.34         24.52         0.00         245,246.76         8/20/2021           0.45%         241,564.66         365         242,449.18         94.90         0.00         242,544.09         7/8/2021           0.35%         240,000.00         365         240,287.67         73.92         0.00         240,361.59         12/27/2021	1/6/2023	1/6/2022	240,940.03	0.00	23.03	240,916.99	365	240,841.11	0.10%	OA Independent Bank
Deposits         Purchase         Term in         Begin Value         Interest accrued         Deposits or         Ending Value         Date of           0.25%         Value         Days         for Period         this period         (Withdrawals)         for Period         Purchase           0.25%         244,587.16         365         245,009.32         51.93         0.00         245,061.26         8/22/2021           ank         0.12%         240,600.63         365         240,643.34         24.52         0.00         240,667.87         3/8/20/2021           ank         0.45%         241,564.66         365         242,449.18         94.90         0.00         242,544.09         7/8/2021	12/27/2022	12/27/2021	240,361.59	0.00	73.92	240,287.67	365	240,000.00	0.35%	OA Lone Star Capital Bank
Deposits         Purchase         Term in         Begin Value         Interest accrued         Deposits or         Ending Value         Date of           0.25%         Value         Days         for Period         this period         (Withdrawals)         for Period         Purchase           0.25%         244,587.16         365         245,009.32         51.93         0.00         245,061.26         8/22/2021           0.30%         244,673.62         365         245,184.42         62.34         0.00         245,246.76         8/20/2021           ank         0.12%         240,600.63         365         240,643.34         24.52         0.00         240,667.87         3/8/2022	7/8/2022	7/8/2021	242,544.09	0.00	94.90	242,449.18	365	241,564.66	0.45%	OA Texan Bank
Deposits         Purchase         Term in         Begin Value         Interest accrued         Deposits or         Ending Value         Date of           0.25%         244,587.16         365         245,009.32         51.93         0.00         245,061.26         8/22/2021           0.30%         244,673.62         365         245,184.42         62.34         0.00         245,246.76         8/20/2021	3/8/2023	3/8/2022		0.00	24.52	240,643.34	365	240,600.63	0.12%	OA Wallis State Bank
Deposits         Purchase         Term in         Begin Value         Interest accrued         Deposits or         Ending Value         Date of           Value         Days         for Period         this period         (Withdrawals)         for Period         Purchase           0.25%         244,587.16         365         245,009.32         51.93         0.00         245,061.26         8/22/2021	8/20/2022	8/20/2021		0.00	62.34	245,184.42	365	244,673.62	0.30%	OA Veritex Bank
Purchase Term in Begin Value Interest accrued Deposits or Ending Value Date of Value Days for Period this period (Withdrawals) for Period Purchase	8/22/2022	8/22/2021	245,061.26	0.00	51.93	245,009.32	365	244,587.16	0.25%	OA Spirit of Texas
Purchase Term in Begin Value Interest accrued Deposits or Ending Value Date of	Maturity	Purchase	for Period	(Withdrawals)	this period	for Period	Days	Value		fund
	Date of	Date of	Ending Value	Deposits or	Interest accrued	Begin Value	Term in	Purchase		Certificates of Deposits

Review. Compliance Statement. This report and the District's Investment Policy are submitted to the Board for its review and to make any changes in the District's Investment Policy and the Public Funds Investment Act. The investments (reported on above) for the Period are in compliance with the investment strategy expressed

thereto as determined by the Board to be necessary and prudent for the management of District funds.

Myrtle Cruz, Inc. VinvestxIs version 2.4 please sign & date) Mary Jarmon - Recent PFIA Training Date: 10/20/21

Signatures.

Karrie Kay Bookkeeper (Myrtle Cruz, Inc.)

-11-



## CENTRAL BANK - PUBLIC FUNDS DEPOSIT COLLATERAL REPORT DISTRICTS WITH COLLATERAL PLEDGED

#### Effective Date: 04/29/2022

Accounts Through: 05/01/2022 7:00 PM

Forecasting Through:

#### ICS Accounts Through: 05/01/2022 7:00 PM

#### HARRIS CO MUD 132

Tax ID:746246462FHLB Pledge Code:201581st Consultant:MCI2nd Consultant:



#### DEPOSITS

Acct No	Funds Type C	lass	Balance	Interest	Total	Current Month Average	Prior Month Average	ICS Acct No	ICS Balance
Demand 1 6009166	•	65	\$9,231.70	\$0.00	\$9,231.70	\$111,561.64	\$103,246.75	776009166	\$376,773.98
Subtotal De	emand Deposit	s	\$9,231.70	\$0.00	\$9,231.70	\$111,561.64	\$103,246.75		\$376,773.98
Total Dep	oosits		\$9,231.70	\$0.00	\$9,231.70	\$111,561.64	\$103,246.75		\$376,773.98

#### SECURITIES

Safekeeping CH	Agency LOC	CUSIP 10010618	<b>Pool No.</b> LOC110618	<b>Maturity</b> 12/02/2021	Date Pledged 11/17/2021	Units Pledged 165,000	Market Value \$0.00	
CH FHLB-D	LOC ANNETTA	10010693 03589KBP2	LOC110693 ANNI	11/30/2021 08/01/2026	11/18/2021 11/23/2021	180,000	\$0.00 \$0.00 \$14,226.49	
FHLB-D	CYPHILLI	232789TW7	CYP1	09/01/2026	01/21/2022	150,000	\$152,133.99	
Total Securit	ties Pledged					509,000	\$166,360.48	

#### DEPOSIT COLLATERAL CALCULATION

Subtotal Demand Deposits:	Account Balances	FDIC Insurance	Collateral Required
	\$9,231.70	\$9,231.70	\$0.00
Subtotal Time/Svgs/MMA:	\$0.00	\$0.00	\$0.00
Subtotal Bond Fund Deposits:	\$0.00	\$0.00	\$0.00
TOTALS:	\$9,231.70	\$9,231.70	\$0.00

## DEPOSIT COLLATERAL POSITION

	Deposits Requiring Collateral	Securities Pledged	Excess Collateral	% Pledged
At 100 %	\$0.00	\$166,360.48	\$166,360.48	5
At 105 %	\$0.00	\$166,360.48	\$166,360.48	

•





# HOLDINGS BY THIRD PARTY

FHFA ID: 15662

Harris County MUD 132

STATEMENT OF ACCOUNT WITH:

Federal Home Loan Bank of Dallas 8500 Freeport Parkway South Suite 100 Irving, TX - 75063-2547

 Pledge Code:
 20158

 Stmt As Of:
 04/29/2022

 Date Priced:
 05/04/2022

2 Mg Stelens

GUSIP	Issue Description	Plenge Date	Par	Gurrent Face	Ifate I	Malumby Date	Marker Value	
03589KBP2	ANNETTA TEX GO REF BDS 2017	11/23/2021	14,000	14,000.00	3.00	08/01/2026	14,202.16	
232789TW7	CYPRESS HILL MUN UTIL DIST NO 1		150,000	150,000.00	3,00	09/01/2026	150,655.50	·
		Fa	Current ace Total:	164,000.00	. •	Market Value Total:	164,857.66	

In enformation of electron data state and a subay range. Sellence is the reliability materials





# Harris County MUD 132 Operations Report for the month of May

. 6/16/2022

alla Jakis

Allen Jenkins Senior Account Manager

## **Executive Summary**

## **Previous Meeting Action Item Status**

Item	Location	Description	Status

# **Current Items Requiring Board Approval**

Request	Location	Description	Est. Cost
Fuel Surcharge Agreement			

## **Compliance Summary**

- Water Distribution -- Monthly Bacteriological Samples were taken throughout the district. All came back compliant (no coliform found; no E. coli found).
- Current Annual Avg. CL2 Res. = 2.14 Mg/I
- Wastewater Collection compliant

#### **Operations Summary:**

- Potable Water Production
- Total water Billed for the month 28,667,000
- Total water Pumped for the month 31,947,000
- Accountability 97.4%
- Potable Water Distribution
- Repaired 6 water line leaks throughout the district
- Performed 1 Level & Sods throughout the district
- Performed acoustic testing on all interconnect valves
- Performed the well testing on wells 2 & 3

• Pressure washed and cleaned WP # 1

- Sanitary Sewer Collection
- Repaired a manhole at 20115 Magnolia Bend
- Televised the storm sewer on Spoonwood
- Purchased degreaser for the sewer system throughout the district

#### Builder Services / Inspection

- <u>Customer Care</u>
- Delinquent letters mailed 81 on 5/9
- Delinquent Tags Hung 31 on 5/24
- Disconnects for non-Payment 9 on 5/31
- There are no accounts for Consideration to write offs this month
- There are 3 accounts for Consideration to send to Collections this month totaling \$ 351.17



2002 West Grand Parkway North Suite 100 Katy, Texas 77449 713-805-9232

June 10, 2022

Harris County MUD # 132 1301 McKenney, Suite 5100 Houston Texas 77010

#### RE: Inframark Fuel Costs

Dear Board

As you may know, fuel prices have risen dramatically during 2022. Inframark's expense for fuel is normally included in our billable equipment and truck rates set forth in our Services Contract. However, the unprecedented increase in fuel prices has outpaced the normal financial exercise to update said rates and have them approved via amendments or as part of an annual CPI adjustment.

To combat this increase in fuel expense, which is currently over 40% and continues to increase, I would like to respectfully request a temporary flat percentage fuel surcharge. The amount of the surcharge would be 0.4% (four tenths of one percent) of the invoiced amount each month and this would be added as a line item on each invoice<sup>1</sup>. The charge would be minimal but overall would help lift the burden of this monthly expense on Inframark. As an example, in a month where total charges (base fee invoice plus T&M invoice) are \$50,000, you would see a fuel surcharge of \$200.00. The surcharge would fluctuate based on the total monthly bill. This surcharge, again, would be temporary until we see a return of fuel prices to a more normalized amount.

The trigger to remove the fuel surcharge will be when the U.S per gallon fuel price falls below \$2.549, which is based on the U.S. Department of Energy, Weekly U.S. Regular Conventional Retail Gasoline Prices<sup>2</sup>. If prices continue to fluctuate, we will adjust the surcharge up or down proportionately when the price moves+/- 10% over the prior month.

Please sign a copy of this letter on the below noted line to serve as the Board's agreement to this fuel surcharge of 0.4% (four tenths of one percent) of the total invoiced amount each month until we see a return of fuel prices to a more normalized amount based on the trigger as detailed above.

Respectfully,

Todd Burrer Vice President – Texas MUDs Inframark, LLC

Agreed and accepted this \_\_\_\_\_ day of \_\_\_\_\_, 2022

<sup>&</sup>lt;sup>1</sup> This surcharge is an estimate only and represents a generalized approximation for the fuel costs incurred for your district by Inframark, LLC. Inframark, LLC does not represent this surcharge is for actual fuel used for or actual fuel costs incurred for your district and Inframark is not charging your district for the actual increase fuel cost impact at your district. <sup>2</sup> US DOE fuel price can be obtained at US DIE/EIA Historical Regular Conventional Retail Gasoline Prices.

May OPERATIONS REPORT H.C.M.U.D. NO. 132 FOR THE MONTH OF May 2022



OPERATIONS EXPENSES:		May 2022	12 MONTHS YTD
BASIC OPERATIONS		\$11,410.00	\$136,062.50
POSTAGE, MAILING, COPIES, ETC.		2,717.58	42,341.69
WATER TAPS NO.	0 RESIDENTIAL, 0 COMMERCIAL	0.00	45,420.82
SEWER TAPS NO.	0 RESIDENTIAL, 0 COMMERCIAL	0.00	300.00
WATER PLANT MAINTENANCE		12,746.80	194,799.21
WATER LINE MAINTENANCE		45,450.71	806,266.10
SEWER LINE MAINTENANCE/DRAIN	IAGE DITCH	5,620.91	72,712.17
TEMPORARY METER		0.00	17,159.85
BUILDER LOT INSPECTION		0.00	0.00
LIFT STATION MAINTENANCE		23,296.00	229,204.08
ADMINISTRATIVE		22.04	867.73
CREDIT MEMO		0.00	0.00

TOTAL AMOUNT INVOICED

\$101,264.04 \$1,545,134.15

MAINTENANCE COSTS FOR LIFT S	TATION NUMBER 1	1	\$20,226.16	\$186,036.02
BUILDER DAMAGES	CURRENT	30-60 DAYS	60-90 DAYS	OVER 90 DY
WEBBER LLC ANDROID CONSTRUCTION STANLEY UTILITY CORP	\$0.00 \$3,080.03 \$119.44 \$5,647.95	\$0.00 \$12,210.58 \$184.32 \$0.00	\$0.00 \$0.00 \$0.00 \$0.00	\$0.00 \$4,693.64 \$0.00 \$0.00 \$0.00
	· • ·	· · · · ·		\$

TAP ACTIVITES			
WATER TAP FEES	0 RESIDENTIAL, 0 COMMERCIAL	\$0.00	\$40,316.11
SEWER TAP FEES	0 RESIDENTIAL, 0 COMMERCIAL	0.00	\$1,910.00
OTHER FEES/TEMP MTR	0 RESIDENTIAL, 1 COMMERCIAL	300.00	\$87,453.79
ASSESSMENT FEES/BUILDER	0.00	\$2,600.00	
ENDING NUMBER OF WATER (	CONNECTIONS RESIDENTIAL		1742
ENDING NUMBER OF WATER (	CONNECTIONS COMMERCIAL		208
ENDING NUMBER OF SEWER	CONNECTIONS		1864

#### WATER BILL RECEIVABLES

30 DAY	\$17,952.56
60 DAY	2,588.04
90 DAY	4,386.23

#### WATER PLANT OPERATIONS:

	BEGINNING	ENDING	GALLONS	GALLONS
TOTAL WATER PUMPED	4/27/2022	5/26/2022	31,947,000	344,527,000
AMOUNT FLUSHED & WATER BRE	AKS & 151 Interconr	nect	2,451,000	20,470,525
AMOUNT BILLED			28,667,000	288,534,000
ESTIMATED INTERCONNECTION	JSAGE THIS PERIO	D FROM 152	0	0
PERCENT BILLED VS. PUMPED (IN	ICLUDES INTERCO	NN)	97.41%	89.69%
GALLONS COMMERCIAL, APARTI	IENTS, IRRIGATION		9,870,000	117,868,000
GALLONS RESIDENTAIL			18,797,000	173,125,000

## HARRIS COUNTY MUNICIPAL UTILITY DISTRICT NO. 132 MAJOR MAINTENANCE SUMMARY May 2022

### LIFT STATION MAINTENANCE

1. Performed annual electrical load test on the generator at Lift Station 2 on May 10, 2022.

Cost: \$1,099.75

2. Cleaned Lift Station 1 on April 19, 2022 per preventative maintenance schedule. Cost: \$17, 282.94

## **SEWER LINE MAINTENANCE**

1. Exposed the sewer connection at the manhole at 20115 Magnolia Bend on April 22, 2022 sealed the connection at the manhole, backfilled, repaired the sprinkler system and cleaned the area.

Cost: \$1,676.69

- Televised the storm drain at 20406 Spoonwood Drive on April 30, 2022. Cost: \$2,261.07
- 3. Purchased degreaser for the sanitary sewer mains on May 5, 2022. Cost: \$1,357.94



1. Exposed and repaired 1 <sup>1</sup>/<sub>2</sub> service line at 8001 FM 1960 East on April 20, 2022. Backfilled and cleaned the area.

Cost: \$3,636.70

- Exposed and repaired the service line at 20927 Atascocita Point on April 8, 2022. Backfilled, cleaned the area, leveled the ditch and flagged off the area. Cost: \$2,580.44
- 3. Isolated, exposed and repaired the broken water main at 19511 Sandy Shore on April 14, 2022. Backfilled and cleaned the area.

Cost: \$1,118.73

4. Removed a section of the driveway at 20319 Atascocita Shore on April 21, 2022, isolated, exposed, removed and replaced the service line. Turned the water on, checked for leaks, backfilled and cleaned the area.

#### Cost: \$5,620.48

- 5. Verified commercial meter sizes for Accurate Meter on May 5, 2022. Cost: \$1,445.81
- 6. Removed a section of the driveway at 8107 Rebawood on April 27, 2022, exposed, removed and replaced the leaking service line.

#### Cost: \$2,882.31

7. Performed acoustic testing on the interconnect valves throughout the district on May 19, 2022.

#### Cost: \$1,650.00

8. Exposed and repaired the service line leak at 19511 Sandy Shore on May 9, 2022. Backfilled and cleaned the area.

#### Cost: \$2,939.47

9. Exposed and repaired the service line at 16 Kings River Court on May 5, 2022. Backfilled and cleaned the area.

Cost: \$1,149.17



## WATER PLANT MAINTENANCE

1. Performed well performance testing on well 2 and 3 at Water Plant 1 on May 5, 2022.

Cost: \$1,430.00

2. Pressure washed and cleaned Water Plant 1 on May 17, 2022. Cost: \$3,244.13

## ADMINISTRATIVE MAINTENANCE

1. There are no major maintenance items to report this month.

TX DOT Repairs

1. There are no major maintenance items to report this month.

#### HARRIS COUNTY MUNICIPAL UTILITY DISTRICT NO. 132 HISTORICAL MAJOR MAINTENANCE SUMMARY May-22

REPAIR	WATER PLANT #1 DESCRIPTION	COST
		\$1.680.12
Feb-15 Mar-15	INSTALLED SECURITY SYSTEM REPAIR LEAK ON PO4 PUMP REPLACED RP3 OVERI OAD RELAY	\$685.36 \$740.74
Jun-15	REPLACED BP3 OVERLOAD RELAY REPLACED MERCOID SWITCH	\$975.87 \$600.49
Jun-15	REPLACED AR LINE INSTALLED WELL LOANER MOTOR REPAIRED WELL 1	\$1 320 23
Oct-15	REPAIRED WELL 1 WASHED AND CLEANED HPT INSTALLED WIRELESS PHONE SERVICE	\$53,468.64 \$1,007.26 \$741.03
Feb-16	WIRED IN BOOSTER PUMP 1	\$549.83
Jun-16 Jun-16	INSTALLED ALTITUDE GAUGE REPLACED 12° CHECK VALVE INSTALL AUTO DIALER LOANER	\$591.72 \$3,424.14
		\$942.36 \$15,892.56
Sep-16 Nov-16	REPAIRED ATS	\$4,949.32 \$550.00
Jan-17 Jan-17	REPAIRED AUTO DIALER REPLACED SOIL AND SEED	\$1,615.31 \$1,354.62
Feb-17 Mar-17	REMOVED MANWAY CLEANED THE GST AND HPT	\$546.88 \$2,254.55
Apr-17	REPAIRED BLEACH TANK DISPLAY CONNECTED AIR COMPRESSOR TO HPT	\$727.59 \$1,504.71
Sep-17 Oct-17	REMOVED MANWAY	\$559.50 \$667.10
Aug-17		\$4,770.49 \$769.91
Sep-17	CLEANED GST AND HPT	\$6,234.49
Nov-17	REPLACED BP CONTACTS & WP2 REMOVED MANWAY CLEANED THE GST	\$671.69
Sep-17	REPLACED WELL MOTOR	\$1,782.73 \$42,445.70
Dec-17 Dec-17	REMOVED MANWAY CLEANED GST 1, HPT 1 AND 3 CLEANED WELL CONTACT	\$559.82 \$3,054.39
Apr-18	REPAIRED HOA BP3	\$908.26 \$624.88
Apr-18 Apr-18	REINSTALLED MANWAY REPLACED GASKET, REINSTALLED MANWA	\$873.74 \$1.357.94
Apr-18	REPLACED GASKET, REINSTALLED MANWA REPLACED BATTERIES REINSTALLED MANWAY	\$1,357.94 \$585.43 \$891.83
May-18	REPLACED MANWAY GASKET REMOVED MANWAY GST 2	\$858.36 \$836.65
Jun-18	CLEANED GST 2 REINSTALLED MANWAY	\$5,101.70 \$582.67
Aug-18	REPLACED AIR CONDITIONER REPLACED AIR COMPRESSOR BELT	\$082.67 \$1,117.29 \$2,257.20
Aug-18	REPLACED BP2 PACKING	\$647.68
Dec-18	REPAIRED LEAKING AIR RELEASE VALVE REPLACED SOFT START	\$613.61 \$10,621.02
Jan-19	REPLACED AIR RELEASE VALVE REPAIRED WELL MOTOR	\$579.31 \$29,801.20
May-19 Jun-19	REPLACED HOA SWITCH REPLACED BLEACH PUMP	\$877.35 \$2,400.00
Jun-19	REPLACED AC PRESSURE SWITCH	\$1,031.91 \$2,400.00
Aug-19 Oct-19	REPLACED SOIL FROM BLEACH LEAK ADJUST A/C BELT	\$2,453.95 \$732.37
Oct-19	CALIBRATE PLC REPLACE A/C BELT	\$2,878.74
Oct-19	REPLACE A/C BELT WELL TESTING REPLACED GENERATOR BATTERIES	\$1,274.35 \$1,210.00 \$1,147.01
May-20	REPLACED BRAMOTOR	\$17,385,50
May-20 May-20	REPAIRED GENERATOR EXHAUST PURCHASED BLEACH PUMP ROLLER	\$3,755.30 \$1,949.24
Jun-20	SEALED WELL BASE REPAIRED BULK HEAD	\$617.11 \$508.83
Mar-21	BYPASSED CONTROLS AND ADJUSTED SOFT START REPAIR LANSCAPE/SPRINKLER	\$1,923.82 \$2,725.80 \$1,263.71
May-21 Sep-21	REPLACED HPT 3 PROBE ENCLOSURE REPLACED A/C PRESSURE SWITCH	\$1.014.23
Oct-21 Oct-21	REPLACED WELL TIMER REPLACED HPT1 AIR LINE	\$1.652.09
Nov-21 Feb-22	REPLACED JACKET HEATER INSTALL TEMP AIR LINE TO HPT2	\$1,344.57 \$1,918.11 \$1,004.11
May-22 May-22	REPLACED APPLIED WIT I PROBE ENLLUSINE REPLACED AVENTS REPLACED AVENTS REPLACED HPTI AR LINE REPLACED JACKET HEATER INSTALL TEMP AIR LINE TO HPT2 WELL TESTING PRESSURE WASH AND CLEAN	\$1,004.11 \$1,430.00 \$3,244.13
	TOTAL	\$280,963.69
FPAIR	LIFT STATION #1	
DATE		
	DESCRIPTION	COST
Jan-15	INSTALLED SECURITY SYSTEM	\$1 288 06
Jan-15	INSTALLED SECURITY SYSTEM	\$1,288.06 \$667.04 \$610.57
Jan-15 Jan-15 Mar-15 Jan-16	INSTALLED SECURITY SYSTEM REPLACED GENERATOR BATTERIES RESET GENERATOR ANNUCIATOR RESET LIFT PUMP 3 MONTORED LIFT STATION	\$1,288.06 \$667.04 \$610.57 \$1,482.46 \$3,005.93
Jan-15 Jan-15 Jan-16 Feb-16 Apr-16	INSTALLED SECURITY SYSTEM REPLACED GENERATOR BATTERIES RESET GENERATOR ANNUCIATOR RESET LIFT PUMP 3 MONTORED LIFT STATION FABRICATED PANEL INSTALLED BATTERY CHARGER	\$1,288.0 \$667.0 \$610.5 \$1,482.4 \$3,005.9 \$830.6 \$555.1
Jan-15 Jan-15 Jan-16 Feb-16 Apr-16 Apr-16 May-16	INSTALLED SECURITY SYSTEM REPLACED GENERATOR RATTERIES RESET GENERATOR ANNUCATOR RESET LIF PLWP 3 MONTORED LIFT STATION FABRICATED PANEL INSTALLED BATTERY CHARGER DERAGGED LIFT PLWPS REPLACED NATURAL GAS LINE	\$1,288.0 \$667.0 \$610.5 \$1,482.4 \$3,005.9 \$830.6 \$555.11 \$2,080.8 \$1,130.4
Jan-15 Jan-15 Jan-16 Feb-16 Apr-16 Apr-16 May-16 Jun-16	INSTALLED SECURITY SYSTEM REPLACED GENERATOR RATTERIES RESST GENERATOR ANNUCATOR RESST LIFT PLUMP 3 MONTORED LIFT STATION FABRICATED PANEL INSTALLED BATTERY CHARGER DERAGGED LIFT PLUMPS REPLACED NATURE. GAS LINE MODERED CHECKY VALVE ENDENTIAL IED FOR	\$1,288.01 \$667.0- \$610.5; \$1,482.41 \$3,005.9; \$830.6; \$555.11 \$2,080.8! \$1,130.41 \$756.5] \$1,629.11
Jan-15 Jan-15 Jan-16 Feb-16 Apr-16 Apr-16 May-16 Jun-16 Jun-16 Jun-16 Aug-16	INSTALLED SECURITY SYSTEM REPLACED GENERATOR BATTRIES RESIT GENERATOR AND CATOR RESIT GENERATOR AND CATOR MONITORED LIFT STATION INSTALLED BATTRIY CHARGE DERAGED LIFT UMPS REPLACED NATURAL GAS LINE MONTED CHECK VALVE CLEANED LIFT STATION CLEANED LIFT STATION	\$1,288.0 \$667.0 \$610.5 \$1,482.4 \$330.05.9 \$555.11 \$2,060.8 \$1,130.4 \$756.5 \$1,629.11 \$2,402.6
Jan-15 Jan-15 Mar-15 Jan-16 Feb-16 Apr-16 Apr-16 Jun-16 Jun-16 Jun-16 Aug-16 Jun-16 Jun-16	NOTALID SECURITY SYTEM RESET CORENT/COR ANNELOTOR RESET CORENT/COR ANNELOTOR RESET CORENT/COR ANNELOTOR MONTORIC UFF STATION INFORMATION ANNELOTOR INFORMATION DERAGODI LIFT FUMPS RENOTALID LIFT COMMON RENOTALID LIFT STATION CLAMAGE UFF TATION CLAMAGE UFF	\$1,288.0 \$667.0 \$610.5; \$1,482.4 \$3,005.9; \$830.6; \$555.11 \$2,000.8; \$1,130.44 \$756.5; \$1,629.11 \$28,429.5; \$1,402.61 \$2,012.4 \$85.987.5;
Jan-15 Jan-15 Mar-15 Jan-16 Feb-16 Apr-16 Apr-16 Jun-16 Jun-16 Jun-16 Aug-16 Aug-16 Aug-16 Aug-16 Aug-16	INSTALLED SECURITY SYSTEM REPLACE DERINATION BALTERIES MONTONED UNIT STATUM MONTONED UFF STATUM MONTONED UFF STATUM MONTONED UFF PUMPS DERAGDED UFF PUMPS REPLACED NATURAL AGA LINE MODIFIED CHECK VALVE REPLACED NATURAL AGA LINE MODIFIED CHECK VALVE REPLACED NATURAL AGA LINE CLEAMED BOTH (PS) CLEAMED BOTH (PS) HIGHNEL UFF PUMPS MOTALLED SCHEMEN	\$1,288.00 \$667.0 \$610.5 \$1,482.4 \$3,005.93 \$830.6 \$555.11 \$2,060.81 \$1,130.41 \$756.51 \$1,629.11 \$28,429.51 \$1,402.61 \$2,012.41 \$85,967.55 \$1,003.72
Jan-15 Jan-15 Jan-16 Feb-16 Apr-16 Apr-16 Jun-16 Jun-16 Jun-16 Jun-16 Aug-16 Jun-16 Aug-16 Aug-16 Aug-16 Sep-16 Jun-16	INSTALLED SECURITY SYSTEM REPLACED COMERATOR BATTERES REPLACED COMERATOR BATTERES INSTALLED COMERATOR BATTERES INSTALLED COMERATOR INSTALLED COMERATOR INSTALLED COMERATOR INSTALLED COMERATOR INSTALLED COMERATOR INSTALLED 23 INSTALLED 23 INSTALLED 23 INSTALLED 24 INSTALLED 24 INSTALLED 24 INSTALLED 25 INSTALLED 25 INSTAL	\$1,288.0 \$667.0 \$610.5 \$1,482.4 \$330.05.9 \$330.6 \$555.11 \$22,060.8 \$1,130.4 \$756.5 \$1,629.11 \$28,429.51 \$1,402.6 \$2,012.44 \$85,987.5 \$1,280.71 \$6,292.4 \$1,903.77
Jan-15 Jan-15 Jan-16 Feb-16 Apr-16 Apr-16 Jun-16 Jun-16 Jun-16 Jun-16 Aug-16 Jun-16 Aug-16 Aug-16 Aug-16 Sep-16 Jun-16	NOTALIDO SECURTY OFTEN RESET CONFINCTION REINTENES RESET CONFINCTION ANNELATORO RESET CONFINITORIA MONTORE LIFT STATION INTERLED ANTERNA DERAGODI LIFT FUMPS REINCENALIDA LAS LERANDE LIFT STATION CLEANED LIFT STA	\$1,288.00 \$667.0.5 \$610.5; \$1,482.44 \$33,005.9; \$555.11 \$2,008.88 \$1,130.44 \$756.5; \$1,629.11 \$28,429.5; \$1,402.68 \$2,012.44 \$85,587.55 \$1,402.67 \$1,280.77; \$1,280.7
Jan-15 Jan-15 Jan-16 Apr-16 Apr-16 Apr-16 Jun-16 Jun-16 Jun-16 Jun-16 Jun-16 Aug-16 Aug-16 Aug-16 Aug-16 Aug-16 Aug-17 Aug-17 Aug-17 Aug-17	INSTALLED SECURITY SYSTEM REFULGE DERINATIONE BATTERIES REFULGE DERINATIONE BATTERIES MONTONED LIFT STATION MONTONED LIFT STATION FARECATED PUMPS DERAODED LIFT PUMPS REFULCED NATIONEL AGS LINE REFULCED NATIONEL AGS LINE REFULCED NATIONEL AGS LINE CLEANED LIFT STATION CLEANED LIFT STATION CLEANED LIFT STATION CLEANED LIFT STATION REFULCED RELAYS REFULCED RELAYS REFULCED RELAYS REFULCED RELAYS REFULCED RELAYS REFULCED RELAYS REFULCED RELAYS	\$1,288.01 \$607.0 \$105.5 \$1,482.4 \$3005.9 \$830.65 \$1,482.4 \$2,000.8 \$1,130.4 \$756.5 \$1,422.6 \$2,422.6 \$2,422.6 \$2,422.6 \$1,402.6 \$2,422.6 \$1,402.6 \$2,422.6 \$1,402.6 \$2,422.6 \$1,402.6\$ \$1,402.6\$\$1,402.6\$ \$1,402.6\$ \$1,402.6\$ \$1,402.6\$ \$1,402.6\$ \$1,402.6\$ \$1,402.6\$\$1,402.6\$ \$1,402.6\$\$1,402.6\$ \$1,402.6\$ \$1,402.6\$ \$1,402.6\$ \$1,402.6\$ \$1,402.6\$\$1,402.6\$ \$1,402.6\$\$1,402.6\$ \$1,402.6\$\$1,402.6\$ \$1,402.6\$\$1,402.6\$ \$1,402.6\$\$1,402.6\$ \$1,402.6\$\$1,402.6\$\$1,402.6\$ \$1,402.6\$\$1,402.6\$\$1,402.6\$\$1,4
Jan-15 Jan-16 Mar-15 Jan-16 Feb-16 Apr-16 Apr-16 Jun-16 Jun-16 Jun-16 Jun-16 Aug-16 Aug-16 Aug-16 Sep-16 Sep-16 Sep-16 Sep-17 Aug-17 Aug-17 Sep-17	NOTICUES SECURITY SYSTEM RESET CORRECTOR INTERNATIONAL RESET CORRECTOR ANNELATOR RESET CORRECTOR ANNELATOR RESET CORRECTOR MONITORIA UNIT STATION INTERLED ANTERNATIONAL DERAGODI LIFT FUMPS REPLACED INTERNATIONAL LIGAMED LIFT FATORIN LIGAMED LIFT FUMPS REINATIALED LAYS LIGAMED LIFT FUMPS REINATIALED LAYS LIGAMED LIFT FUMPS DISCUMENT LIFT FUMPS PALL AND CLARK LIFT FUMPS PALL AND CL	\$1,288.01 \$667.0 \$610.5; \$1,482.41 \$3,005.9; \$330.6; \$555.11 \$2,000.8 \$1,103.41 \$2,000.8 \$1,402.61 \$2,012.41 \$2,012.
Jan-15 Jan-15 Mar-15 Jan-16 Feb-16 Apr-16 Apr-16 Jun-16 Jun-16 Jun-16 Jun-16 Jun-16 Aug-16 Aug-16 Aug-16 Aug-16 Aug-16 Sep-17 Jul-17 Sep-17 Se	NOTICUES SECURITY OFTEN REPLACED SECURITY OFTEN RESET CORRECTOR ANNULATOR RESET CORRECTOR ANNULATOR RESET CORRECTOR ANNULATOR MONITORIA DUR'S TATION INSTALLED ANTENNEY MONITORIA DUR'S TATION CERLANDE ULF FUMPS CERLANDE DUFT FUMPS CERLANDE DUFT FUMPS INSTALLED ANTENNEY REINATALED L'AS CERLANDE DUFT FUMPS INSTALLED ANTENNEY REINATALED L'AS CERLANDE DUFT FUMPS INSTALLED J'S REPLACED RECKETS AND OVERLOADS REFUACED RECKETS AND OVERLOADS REFUACED RECKETS NATIONES REFUACED SUMPS REFUACED SU	\$1,288.00 \$610.5 \$1,482.4 \$3,005.9 \$3,005.9 \$3,005.9 \$3,005.9 \$1,130.4 \$756.5 \$1,402.6\$ \$1,402.6\$\$1,402.6\$ \$1,402.6\$ \$1,402.6\$ \$1,402.6\$ \$1,402.6\$\$1,402.6\$ \$1,402.6\$\$1,402.6\$ \$1,402.6\$ \$1,402.6\$\$1,402.6\$ \$1,402.6\$\$1,402.6\$\$1,402.6\$
Jan-15 Jan-16 Mar-16 Mar-16 Mar-16 Apr-16 May-16 Jun-16 Ju	INSTALLED SECURITY SYSTEM REPLACED GENERATOR BATTERES REPLACED GENERATOR BATTERES MONTORED LIFT STATION SERST LIFT FUMP MONTORED LIFT STATION DERAODED LIFT PUMPS DERAODED LIFT PUMPS REPLACED NUTWORKLAGS LINE REPLACED NUTWORKLAGS LINE GLANDE BOTH STATION CLEANED DIFT STATION CLEANED LIFT STATION CLEANED LIFT STATION CLEANED LIFT STATION REPLACED DERAGERS AND VERLOADS REPLACED BELANES REPLACED DERAGERS AND VERLOADS REPLACED DERAGENS AND VERLOADS REPLACED VENT	\$1,288.0 \$677.0 \$610.5 \$3,482.4 \$300.6 \$555.1 \$3,402.4 \$355.5 \$1,130.4 \$2,000.8 \$1,130.4 \$1,130.4 \$2,012.4 \$2,012.4 \$2,012.4 \$2,012.4 \$2,012.4 \$2,012.4 \$2,012.4 \$1,003.7 \$1,200.7 \$1,100.7\$1,100.7\$1,100.7\$1,100.7\$1,100.7\$1,100.7\$
Jan 15 Jan 15 Jan 16 Jan 16 Jan 16 Apr 16 Ap	INSTALLED SECURITY SYSTEM REPLACE DELEMENTION BATTROG REPLACE DELEMENTION BATTROG REPLACE DELEMENTION BATTROG REPLACED ATTROS MONITORED LIFT STATION DERAGOED LIFT PUMPS REPLACED ATTROS REPLACED ATTROS CLEMEN LIFT FUMPS REPLACED ATTROS REPLACED ATTROS	\$1,288.0 \$67.0 \$67.0 \$610.5 \$1,482.4 \$300.5 \$255.1 \$200.0 \$1,825.5 \$1,828.1 \$2,000.2 \$1,828.5 \$1,828.5 \$1,828.5 \$2,422.6 \$2,012.4 \$2,422.6 \$2,012.4 \$1,903.7 \$1,200.7 \$1,200.7 \$1,200.7 \$1,200.7 \$1,200.7 \$1,001.7 \$1,102.6 \$1,017.7 \$1,102.6 \$1,017.7 \$1,102.6 \$1,017.7 \$1,102.6 \$1,017.7 \$1,102.6 \$1,017.7 \$1,102.6 \$1,017.7 \$1,102.6 \$1,017.7 \$1,102.6 \$1,017.7 \$1,102.6 \$1,017.7 \$1,102.6 \$1,017.7 \$1,102.6 \$1,017.7 \$1,102.6 \$1,017.7 \$1,102.6 \$1,017.7 \$1,102.6 \$1,017.7 \$1,102.6 \$1,017.7 \$1,102.6 \$1,017.7 \$1,105.7 \$1,017.7 \$1,105.7 \$1,017.7 \$1,105.7 \$1,017.7\$\$1,017.7
Jan 15 Jan 15 Jan 16 Mar 15 Jan 16 Feb 16 Apr 16 Apr 16 Apr 16 Apr 16 Jun 16 Jun 16 Jun 16 Jun 16 Jun 16 Sep 16 Se	INSTALLED SECURITY SYSTEM REPLACE DESIREATOR BATTERIES REPLACE DURING TON BATTERIES MONTONE DURING REPLACE DURING REPLACED UNT STATION BARONTED HER MAN DERAODED LIFT FUMPS REPLACED NATUREL AGS LINE REPLACED NATUREL AGS LINE REPLACED NATUREL AGS LINE REPLACED NATUREL AGS LINE REPLACED DURING REPLACED DURING REPLACED BEAKERS AND OVERLOADS REPLACED BEAKERS AND OVERLOADS REPLACED BEAKERS AND OVERLOADS REPLACED DELANGE AND VIETNAMS REPLACED DELANGE HER PLANS REPLACED DURING HER DURING REPLACED DURING HER DURING REPLACED DURING HER DURING REPLACED OWERANDE HIFT PLANS PLUED AND CLEAKED LIFT PLANS PLUED AND PLANS PLUED AND CLEAKED LIFT PLANS PLUED AND PL	\$1,288.0 \$67.0 \$67.0 \$67.0 \$50.5 \$1,482.4 \$2,000.2 \$2,555.1 \$2,629.1 \$2,629.1 \$2,429.5 \$1,956.5 \$2,429.4 \$2,429.5 \$2,429.5 \$1,950.5 \$2,429.4 \$2,429.5 \$1,950.5 \$1,950.5 \$2,912.4 \$1,950.5\$\$1,950.5\$\$1,950
Jan-15 Jan-15 Jan-16 Apr-16 Apr-16 Apr-16 Apr-16 Jun-16 Jun-16 Jun-16 Jun-16 Jun-16 Jun-16 Jun-16 Sep-16 Sep-16 Se	NOTICLES SECURITY SYTEM INSTALCES SECURITY SYTEM RESET CORRECTOR ANNELATOR RESET CORRECTOR ANNELATOR RESET CORRECTOR SERVICES ANNELATOR INSTALLES ANTERNET DEFAUCES NATURAL OL LUB ENTILLES ANTERNET REINATION AND ANNELATION CLAMED UNIT FAMINE REINATION CLAMED INT ANNEL CLAMED DOTH FAS PALL NOT CLAMED INT ANNEL REINATION CLAMED INT ANNEL REINACIONER REINACIONES ANNEL REINACIONES ANNEL REINA	\$1,288.0 \$67,0 \$67,0 \$1,005.9 \$1
Jan-15 Jan-15 Jan-16 Apr-16 Apr-16 Apr-16 Apr-16 Jun-18 Jun-18 Ju	NOTLIDS ECUNITY SYSTEM INSTALLOS ECUNITY SYSTEM REST CONSARCE ANNELOSTOG REST LUT FINAP INSTALLOS ANNELOSTOG REST LUT FINAP INSTALLOS ANTERVICAS LERANDEU LIF STATION INSTALLES ANTERVICAS LERANDEU LIF FUMPS RENORTALLES LATSTON CLEANED LIF STATION CLEANED LIF STATION STALLES AND CLEAN LIF FUMPS FULL AND CLEAN LIF FUMPS FULL AND CLEANED LIF FUMPS FULL AND CLEANED LIF FUMPS FULL AND CLEANED LIF STATION CLEANED LIF STATION ETTER REPLACED STATION STATISTICAL STATISTICS REPLACED CLEANED LIF STATISTICS REPLACED RATISTICS REPLACED RATISTICS REPLACED RATISTICS REPLACED RATI	\$1,288.0 \$67,0 \$67,0 \$10,0 \$10,0 \$2,000.8 \$1,130.4 \$2,000.8 \$1,130.4 \$2,000.8 \$1,130.4 \$2,000.8 \$1,130.4 \$2,000.8 \$1,130.4 \$2,000.8 \$1,100.7 \$1,280.7 \$2,822.4 \$3,1472.6
Jan-15 Jan-15 Jan-16 Apr-16 Apr-16 Apr-16 Apr-16 Jun-16 Jun-16 Jun-16 Jun-16 Jun-16 Jun-16 Jun-16 Jun-16 Jun-16 Aug-16 Aug-16 Aug-16 Aug-16 Jun-16 Aug-16 Jun-16 Aug-16 Jun-16 Aug-16 Jun-16 Aug-16 Jun-16 Aug-16 Jun-16 Aug-16 Jun-16 Aug-16 Jun-16 Aug-16 Jun-16 Aug-16 Jun-16 Aug-16 Au	INSTALLED SECURITY SYSTEM REPLACE DERIVERY SYSTEM REPLACE DERIVERY SYSTEM REPLACE DERIVERY SYSTEM REPLACE DERIVERY SYSTEM MONTORED LIFT SYSTEM DERAGDED LIFT PUMPS REPLACED NATURES. AGS LIKE REPLACED NATURES. AGS LIKE REPLACED NATURES. AGS LIKE REPLACED NATURES. AGS LIKE REPLACED NATURES FULL IND CLEAN UNT FINIS FULL IND F	\$1 280.0 \$67105. \$1 4824.4 \$3,005.4 \$2,000.8 \$1 130.4 \$1 130.4 \$1 2,000.8 \$1 130.4 \$1 130.4\$\$
Jan-151 Jan-151 Jan-161 Apr-161 Apr-161 Apr-161 Jun-161 Jun-161 Jun-161 Jun-161 Aug-161 Aug-161 Aug-161 Aug-161 Aug-161 Aug-161 Aug-161 Aug-161 Aug-161 Aug-161 Aug-17 Sep-17 Sep-17 Sep-17 Sep-17 Sep-17 Sep-17 Sep-17 Sep-17 Sep-17 Sep-17 Sep-17 Sep-17 Sep-17 Sep-17 Sep-17 Sep-17 Sep-16 Jun-161 Aug-161 Aug-161 Sep-161 Jun-161 Sep-161	NOTICUES SECURITY OFTEN REST CORRECTOR ANNUCATOR REST CORRECTOR ANNUCATOR REST CORRECTOR ANNUCATOR REST LITT FUMP MONTONIC LITT STITTON INSTALLED INSTALLED ANDER OF ANNUCATOR REST LITT FUMP CARACTER STITTON INSTALLED INSTALED INSTALED INSTALLED INST	\$ 2.286.0 \$667.0 \$14.822.4 \$3.005.5 \$14.822.4 \$3.005.6 \$15.162.4 \$15.202.5 \$1.150.4 \$1.502.4\$1.502.4\$
Jan-151 Jan-161 Jan-161 Jan-151 Jan-161 Jan-16	NOTICLES SECURITY SYTEM REFLACED SECURITY SYTEM REFLACED SECURITY SYTEM REFLACED SECURITY SYTEM REFLACED SECURITY SYTEM STATUS REFLACED ALSONG LIFT SYTEM DEFNACED ALTONE (AS LINE REFLACED ALTO	\$ 1,286,0 \$6710.5 \$1,482.4 \$3,005.9 \$14,822.4 \$1,505.9 \$1,505.9 \$1,502.4 \$1,50
Jan-16 Ja	NETLADO SECURITY SYSTEM RESET LUTF TANS RESET CONFANCE ANNELOSCOG RESET LUTF TANS RESET LUTF RESET RESET LUTF RESET	\$1,288,0,0 \$867,0,0 \$14,822,44 \$3,005,5 \$14,822,44 \$2,060,8 \$1,130,44 \$756,54 \$1,130,44 \$2,060,8 \$1,130,44 \$2,052,45 \$1,130,44 \$2,012,45 \$1,120,45\$\$1,120,45
Jan 16 Ja	NETLADO SECURITY SYSTEM RESET LUTF TANS RESET CONFANCE ANNELOSCOG RESET LUTF TANS RESET LUTF RESET RESET LUTF RESET	5 2000 1970 5610 2070 574,052,442 574,052,542 574,052,550 574,0550 574,0550 574,0550 574,0500 5
Jan-161 Mar-161 Mar-16	NATURED SECURITY SYSTEM SERVICED SECURITY SYSTEM RESET CORRECTOR ANNELATOR RESET CORRECTOR ANNELATOR RESET LUT FINAPS MONITORED LIFT SYSTEM DEFINITION DEFI	5 2000 1970 56 100 1970 57 100 100 100 100 100 10000000000000000
Jan-16 Ja	NETALDO SECURITY SYSTEM RESET LUT FUNS RESET	1 000 000 000 000 000 000 000 000 000 0
Jan-16 Ja	NOTICUES SECURITY OFTEN REFERENCES SECURITY OFTEN REFE CONNERATOR ANNUCATOR REFE CONNERATOR ANNUCATOR REFE CONNERATOR ANNUCATOR REFE CONNERATOR DEFINITION	
Jan-16 Ja	NET LUE DECURITY SYSTEM RESET LUT FUNS RESET CONFANCE ANNELOSCO RESET LUT FUNS RESET LUT F	5 3 800 95 867 97 98 98 97 99 98 98 98 98 98 98 98 98 98 98 98 98
Jan-t61 Mar-t61 May-t61 May-t6	NATURED SECURITY SYSTEM REST LIDE TANK REST CONNANCE ANNELOSCO REST LIDE TANK REST LIDE TA	0.000 c 100
Jan-161 Mar-162 May 16 Mar-161 May 16 Mar-161 May 16 May 16	NOTICUES SECURITY SYSTEM REFETCUES DESCRIPTION IN TERMS REFETCUES AND	
Jan-16: Jan-16	NOTICLES SECURITY SYTEM REFLECTS SECURITY SYTEM REFLECTOREATOR ANNELATOR REFLECTOREATOR ANNELATOR REFLECTOREATOR ANNELATOR REFLECTOREATOR SECURITY STATON DEFNACED ALTOR DEFNACED ALTOR SECURITY STATON SECURITY STATON SECURITY STATON SECURITY SECURITY REFLACED ALTOR SECURITY STATON SECURITY SECURITY REFLACED ALTOR SECURITY SECURITY REFLACED ALTOR SECURITY SECURITY REFLACED ALTOR SECURITY SECURITY REFLACED ALTOR SECURITY SECURITY REFLACED ALTOR SECURITY SECURITY REFLACED ALTOR SECURITY REFLACED ALTOR SECURITY SECURTY SECURITY SECURITY SECURTY SECURTY SECURTY SECURTY SECURTY SECURTY SECURTY SECURTY SECURTY SECURTY SECURTY SECURTY SEC	
Jan-16: Jan-16	NATURED SECURITY SYSTEM REST CORRECTOR SYSTEM REST CORRECTOR ANNELATOR REST CORRECTOR ANNELATOR REST CORRECTOR REST LITT FUMPS INFORMATION LITT STATION INFORMATION LITT STATION INFORMATION IN	5 380 0 587 0 588 0 598
Jan-16 15 Mar-16 12 Mar-16 12 Mar-16 12 Mar-16 12 Jun-16 12 Jun-16 12 Jun-16 12 Jun-16 12 Jun-16 12 Jun-16 12 Sep-11 12 Jun-16 12 Sep-12 Jun-16 12 Sep-12 Jun-16 12 Sep-12 Jun-16 12 Sep-12 Jun-16 12 Sep-12 Jun-16 12 Jun-16 12 Sep-12 Jun-16 12 Jun-16 12 Sep-12 Jun-16 12 Jun-16 12 Jun-16 12 Sep-12 Jun-16 12 Jun-16 12	NEN LAD SECURITY SYSTEM REST LUT F JMS REST LUT	
Jan-16 Ja	NOTICES SECURITY SYTEM INSTALLED SECURITY SYTEM REST CONSACCA ANNELATOR REST CONSACCA ANNELATOR REST LITT TAY STATUS INSTALLED ANTERVO KARENE INSTALLED ANTERVO KARENE INSTALLED ANTERVO KARENE INSTALLED ANTERVO INSTALLED ANTERVO IN	
Jan-161 Mar-161 Mar-16	NOTICLES SECURITY SYTEM STATUS SECURITY SYTEM REFE CORRECTOR ANNELATORS REFE CORRECTOR ANNELATORS REFE CORRECTOR ANNELATORS REFE LIT FUMPS INTERVICED ANTINOL INTERVICED ANTINOL INTERVICED ANTINOL INTERVICED ANTINOL REPORTS OF ANTINOL R	
Jan-16 15 Mar-19 16 Mar-19 16 Feb-10 10 Jun-16 16 Jun-16 10 Jun-16	NATURED SECURITY SYSTEM REST CORRECTOR SYSTEM REST CORRECTOR ANNELATOR REST CORRECTOR ANNELATOR REST LITT FUMPS MONITORED LITT STATION INTERVICED ANTERNO ANNELATOR INTERVICED ANTERNO ANNELATOR INTERVICED ANTERNO ANNEL REST LITT FUMPS INTERVICED ANTERNO ANNEL INTERVICED ANTERNO INTERVICED INTERNO INTERVICED ANTERNO INTERVICED INTERNO INTERVICED ANTERNO INTERVICED INTERNO INTERVICED INTER	5 3 200 2 3 2 2 2 2 2 2 2 2 2 2 2 2 2 2 2
Jan 16 16 16 17 18 18 18 18 18 18 18 18 18 18 18 18 18	NATURED SECURITY SYTEM REFERENCESS REFET CORRECTOR ANNUCATOR REFET LITT FUMP STATUS REFET CORRECTOR ANNUCATOR REFET LITT FUMP STATUS REFET LITT FUMP STATUS REFET LITT FUMP STATUS REFUNCTOR ANNUCATOR REFUNCTO	
Jan-161 Mar-161 Mar-16	NOTICUES SECURITY SYTEM SECURE 2017 SYTEM REFETCUES AND ANNEADY SECURITY REFETCUES AND ANNEADY SECURITY REFETCUES AND ANNEADY SECURITY SECURITY STATEM DEFINICION OF ANNEADY SECURITY SECURTY SECURITY SECURITY SECURITY SECURTY SECURTY SECURTY SECURTY SECURTY SECURTY SECURTY SECURTY	
Jan 16 19 19 19 19 19 19 19 19 19 19 19 19 19	ADDATES SECURITY SYSTEM RESETURT AND CALL AND	15 380 00 380 390 390 390 390 390 390 390 390 390 39
Jan 16 19 10 10 10 10 10 10 10 10 10 10 10 10 10	NOTICES SECURITY SYTEM INSTALLED SECURITY SYTEM REST CONSACCO ANNUCATOR REST CONSACCO ANNUCATOR REST LITT TAYS INSTALLED ANTERNO ANNUCATOR INSTALLED ANTERNO ANNUCATOR INSTALLED ANTERNO ANNUCATOR INSTALLED ANTERNO CAMPAGE DIST OF ANNU INSTALLED ANTERNO INSTALLED AND INTERNO INSTALLED AND INTERNO IN	15 380 00 380 390 390 390 390 390 390 390 390 390 39
Jan 16 19 19 19 19 19 19 19 19 19 19 19 19 19	ADDATES SECURITY SYSTEM REFETCUER CARACTER REFETCUER CARACTER REFETCUER CARACTER REFETCUER CARACTER REFETCUER CARACTER REFETCUER CARACTER REFETCUER CARACTER REFETCUER CARACTER REFEACTOR REFEACTOR REFEACTOR REFEACTOR REFEACTOR REFEACTOR REFEACTOR REFEACTOR REFUSED	
Jan 16 19 10 10 10 10 10 10 10 10 10 10 10 10 10	NAMENDA CLANDER AND	
Jan fei Brannen (1997) Mar fei Brannen (1997)	NATURE SECURITY SYTEM REFERENCE SECURITY SYTEM REFERENCE AND	
Jan fei Berleinen Sternen Ster	NAME OF A DESCRIPTION OF THE A DESCRIPTION OF A DESCRIPTI	
Jan te fei bergen son son son son son son son son son so	NAMENDAL DE SECURTY BYTELE RESET CUERT, MAR RESET CUERT, MAR RESTAUED, LASS RESTAUED, MAR RESTAUED, MAR REST	
Jan 1610 Jan 16100 Jan 16100 Jan 16100 Jan 16100 Jan 16100 Jan 16100	AND ALL SECURITY SYTEM PRESE TOREATOR ANNULATOR RESET CORRECTOR ANNULATOR RESET LITT FUMP CONTROLLER STATUS INSTALLED ANTERNO VALING DEPARTMENT OF ANNULATION INSTALLED ANTERNO VALING INSTALLED ANTERNO CONTROL OF ANTERNO INSTALLED A	
Jan 1619 Jan	NAME OF A CONTROLOGY OF A DECEMPANE	
Jan 161 1997 1997 1997 1997 1997 1997 1997	NAME OF A CONTROL OF A DECEMPTION OF A DECEMPT	
과 하나	ADDATES SECURITY SYSTEM REFERENCES SECURATION ANNUCATOR REFERENCES ADDATES REFERENCES ADDATES REFERENCES ADDATES REFERENCES ADDATES REFERENCES REFERENCES REFERENCES REFERENCES REFERENCES REFERENCES REFUELDS REFUEL	\$1,288.00 \$67.0. \$100.5\$\$100.5\$\$\$100.5\$\$\$100.5\$\$\$\$100.5\$\$\$100.5\$\$\$100.5\$\$\$100.5\$\$\$100.5\$\$\$100.5\$\$\$100.5\$\$\$100.5\$\$\$100.5\$\$\$100.5\$\$\$\$100.5\$\$\$\$100.5\$\$\$\$100.5\$\$\$\$100.5\$\$\$\$\$\$\$\$100.5\$\$\$\$\$\$\$\$\$\$

REPAIR DATE	WATER PLANT #2 DESCRIPTION	COST
lon 15	INPTALLED PECHDITY OVETEM	\$1 321 6
Feb-15 Apr-15	REPLACE UP TRESSURE SWITCH REPLACE VENT SCREEN ON GST 2 TIGHTENED WELL PHASE CONNECTIONS RESET SOFT START	\$716.8 \$523.3 \$566.7 \$1,287.4
Jun-15 Jun-15 Aug-15	RESET SOFT START REPLACED BOOSTER PUMP 2 BREAKER REPLACED WELL MOTOR REMOVED MANWAY REPARED WELL METER	\$5,977.9 \$32.302.6
Sep-15 Oct-15	REMOVED MANWAY REPAIRED WELL METER CLEANED HPT	\$538.6 \$4,364.8 \$815.3
Feb-16 Nov-15	REPAIRED BOOSTER PUMP MOTOR 1 REPLACED GENERATOR TRANSFER SWITCH	\$4,199.5 \$18.063.2
Apr-16 Nov-16	REPLACED OVERLOAD BLOCK ANNUAL WELL TEST PULLED BOOSTER PUMP MOTOR 3	\$1,039.5 \$550.0 \$517.2
Dec-16 Dec-16	DEWIRED AND WIRED BP MOTOR 3 REPAIRED BP MOTOR 3 REPLACED HPT PROBES	\$1,493.6 \$5,696.2
Dec-16 Jan-17 Eeb 17	REPLACED HPT PROBES PULLED BP2 MOTOR REINSTALLED BP MOTOR 1 INVESTIGATED GENERATOR TRANSFER	\$967.5 \$1,196.5 \$3,631.5
		\$559.1 \$509.7
Nov-17	REINSTALLED MANWAY CLEANED AND REINSTALL MANWAY GST 2	\$615.1 \$1,103.2 \$3,995.0
Feb-18	VACTORED AND CLEANED GST INSTALL/REMOVE TEMP WIRING REPLACE CHEMICAL ROOM BREAKER	\$577.6 \$716.3
Apr-18 May-18	INSTALLED LOANER BREAKER REPLACED BOLTS ON SECURITY LIGHT POLE PUCHASED CONTROL TRANSFORMER	\$1,742.5 \$846.7 \$4,790.7
May-18 Aug-18	REPLACED BOOSTER PUMP 3 STARTER REPLACED SITE GLASS AND SUPPORTS REPLACED BP MOTOR 1	\$4,232.1 \$736.2 \$5,992.5
Sep-18 Nov-18	REPAIR BP2 REPLACED 12" GATE VALVE	\$5,041.6 \$3,749.1
Dec-18 Jan-19 Eeb-19	INSTALLED LEVEL TRANSDUCER REINSTALLED MANWAY SET GST CONTROLS	\$1,146.4 \$1,063.4 \$612.6
Feb-19 Feb-19	REPLACED WELL MOTOR CONTACTS PURCHASED AIR RELEASE VALVE	\$1,637.4 \$2,490.4
Mar-19 Mar-19 Apr-19	REINSTALLED GST 2 MANWAY GLEANED GST 2 CLEANED AIR RELEASE VALVE	\$859.6 \$4,950.0 \$951.3
Mass 10	REPLACED TIMER REPLACED BLEACH PUMP REPLACED LEAKING BLEACH PIPE	\$1,015.8 \$2,400.0
Jun-19 Jul-19	REPLACED LEAKING BLEACH PIPE INSTALLED BACKUP BLEACH PUMP INSTALLED BACKUP BLEACH PUMP	\$617.1 \$2,400.0 \$2,400.0
lun-10	ADJUSTED MILTRONICS REPAIR AIR RELEASE VALVE REPAIRED LIGHTS/SECURITY	\$1,123.2 \$543.1
Feb-20	REPAIRED LIGHTS/SECURITY REPAIRED AIR RELEASE VALVE REPLACED BLEACH PUMP TUBE	\$840.0 \$3,462.1 \$873.5
Mar-20 Mar-20	INSTALL SURGE PROTECTION	\$2,964.0 \$1,576.1
Apr-20 Apr-20	REPLACED GST LEVEL GAUGE REPLACED GENERATOR BATTERIES REPLACED LED LIGHTS	\$3,365.6 \$698.3 \$1,452.9
Feb-21	INSTALL ISOLATION VALVE HPT	\$1,182.5 \$1,363.2
Aug-21	PRESSURE WASHED HPT 2 REPLACED GATE VALVE BOLTS BP2 REPLACED AIR CONDITIONER	\$1,565.3 \$2,066.6 \$1,656.5
Sep-21	PULLED BP2 REPLACED BOOSTER PUMP 2	\$1,441.3 \$34,199.0
	TOTAL	\$203,896.5
REPAIR	LIFT STATION #2	
DATE	DESCRIPTION	COST \$1,392.9
Mar-17 May-17	DERAGGED PUMPS INSTALLED NEW CABLE HOLDERS CLEANED LIFT STATION	\$1,073.9 \$859.6
Jul-17 Oct-17 Apr-18	NO POWER/TRANSFER SWITCH GLITCH CLEANED ATS AFTER HURRICANE PULLED LP3	\$1,463.0 \$582.8 \$715.1
Jun-18	REPLACED LP3	\$12,164.0 \$2,246.2 \$37,950.0
Dec-18 Dec-18	CLEARED LIFT STATION REPLACED GENERATOR REPLACED L22 IMPELLER REPLACED L91 IMPELLER CELARED L91 IMPELLER CLEARED L91 IMPADLE CLEARED L91 STATION PULL AND CLEAN L91 LIPDATE DNI ER	\$3,968.1 \$3,982.4
Jan-19 May-19	REPLACED LP 1 HANDLE	
Dec-19	CLEANED LIFT STATION PULL AND CLEAN LP1	\$715.7 \$2,020.8 \$563.9
04-20	CLEANED LIET STATION	\$715.7 \$2,020.8 \$563.9 \$537.7 \$1 573.3
Oct-20 Feb-22 Mar-22		\$715.7 \$2,020.8 \$563.9 \$537.7 \$1,573.3 \$1,375.2 \$1,666.3
Oct-20 Feb-22 Mar-22	CLEANED JUIT STATION REFLACED FLOAT INVESTIGATE CONTROLLER REFLACED FLOATS TOTAL	\$715.7 \$2,020.8 \$563.9 \$537.7 \$1,573.3 \$1,375.2 \$1,666.3
Oct-20 Feb-22 Mar-22 Mar-22	CLEANED LIFT STATION REPLACED FLOAT INVESTIGATE CONTROLLER REPLACED FLOATS	\$715.7 \$2,020.8 \$563.9 \$1,573.3 \$1,375.2 \$1,666.3 \$2,129.4
REPAIR DATE Jan-15 Feb-15	CLEARED LET STATION REPLACED LOAT INVESTIGATE CONTROLLER REPLACED FLOATS TOTAL LIFT STATION #3 DESCRIPTION INSTALLED SECURITY SYSTEM REPLACED CONTACTS ATS	\$715.7 \$2,020.8 \$563.9 \$537.7 \$1,573.3 \$1,375.2 \$1,666.3 \$2,129.4 \$76,981.2 COST \$1,311.0 \$649.2
REPAIR DATE Jan-15 Feb-15 Nov-15 Nov-15 Mar-16	CLEARED LET STATION REPLACED TOAT INVESTIGATE CONTROLLER REPLACED TOATS TOTAL LIFT STATION #3 DESCRIPTION INSTALLED SECURITY SYSTEM REPLACED CONTROL STATS REPLACED CONTROL STATS REPLACED LIFT	\$716.7 \$2,020.8 \$563.9 \$537.7 \$1,573.3 \$1,375.2 \$1,666.3 \$2,129.4 \$76,961.2\$76,961.2
REPAIR DATE Jan-15 Mar-22 Mar-22 Mar-22 Mar-22 Mar-22 Mar-22 Mar-22 Mar-22 Mar-22 Mar-22 Mar-22 Mar-22 Mar-22 Mar-22	CLEANED LET STATION REPLACED FLOAT INVESTIGATE CONTROLLER REPLACED FLOATS TOTAL LIFT STATION #3 DESCRIPTION INSTALLE DESCRIPTION INSTALLE DESCRIPTION REPLACED CONTACTS ATS REPARED DATE CLEANED LS CLEANED LS	\$716.7. \$2,020.8 \$563.9 \$553.9 \$1,573.3 \$1,375.2 \$1,666.3 \$2,129.4 \$76,981.2 <b>COST</b> \$1,311.0 \$649.2 \$5,357.6 \$534.6 \$534.6 \$559.6
REPAIR DATE Jan-15 Feb-15 Nov-15 Nov-15 Nar-16 Oct-16 May-17 Aug-17 Sep-17 Sep-17	CLEARED LEF STATION REPLACED LOAD REPLACED LOAD TOTAL LEF STATION #S DESCRIPTION NISTALED BECKIFTY SYSTEM REPLACED CONTACTS ATS DESCRIPTION NISTALED BECKIFTY SYSTEM REPLACED CONTACTS ATS DESCRIPTION DUELD AND NESTATION PULLED AND NESTATION PULLED AND NESTATION PULLED AND NESTATION PULLED AND NESTATION STATION	\$715.7 \$2.020.8 \$537.7 \$1.573.3 \$1.375.2 \$1.666.3 \$2.2[28.4 \$76.981.2 \$76.981.2 \$76.981.2 \$76.981.2 \$76.981.2 \$76.531.6 \$533.6 \$533.6 \$533.6 \$533.6 \$534.6 \$533.6 \$535.6 \$536.6 \$535.6 \$536.6\$\$555.6\$\$555.6\$\$555.6\$\$\$555.6\$\$\$555.6\$\$\$555.6\$\$\$\$555.6\$\$\$\$555.6\$\$\$\$\$\$555.6\$\$\$\$\$\$\$\$
REPAIR DATE Jan-15 Feb-22 Mar-22 Mar-22 Jan-15 Feb-15 Nov-15 Mar-16 Oct-16 Oct-16 Oct-16 Oct-16 Oct-16 Oct-16 Oct-17 Sep-17 Sep-17 Sep-17 Sep-17 Dec-17	CLEARED LEFT STATION REPLACED LOAD REPLACED LOAD LEFT STATION #S DESCRIPTION NISTALED SECURITY SYSTEM REPLACED LOAD REPARED OUT ACTS ATS REPARED OUT CLEARED IS CLEARED IS REPARED ATS CLEARED IS PULLED AND REATON BY ADS DAVIES REPARED HILED AND REATON REPLACED RYNGES LEPTONTS REPLACED RYNGES LEPT	\$715.7 \$2.020.8 \$537.7 \$1.573.3 \$1.375.2 \$1.666.3 \$2.2[24 \$76.981.2 \$76.981.2 \$76.981.2 \$76.981.2 \$534.6 \$537.6 \$538.6 \$537.6 \$538.6 \$537.6 \$538.6 \$558.6\$\$558.6\$\$558.6\$\$\$558.6\$\$\$558.6\$\$\$558.6\$\$\$558.6\$\$\$558.6\$\$\$558.6\$\$\$558.6\$\$\$\$558.6\$\$\$\$558.6\$\$\$\$558.6\$\$\$\$\$\$\$\$\$\$
REPAIR DATE Jan-15 Feb-22 Mar-22 Mar-22 Jan-15 Feb-15 Nov-15 Mar-16 Oct-16 Oct-16 May-17 Sep-17 Sep-17 Sep-17 Sep-17 Dec-17 Date	CLEARED LEFT STATION REPLACED LOAD REPLACED LOAD LEFT STATION #S DESCRIPTION NISTALED SECURITY SYSTEM REPLACED LOAD REPARED OUT ACTS ATS REPARED OUT CLEARED IS CLEARED IS REPARED ATS CLEARED IS PULLED AND REATON BY ADS DAVIES REPARED HILED AND REATON REPLACED RYNGES LEPTONTS REPLACED RYNGES LEPT	\$715.7 \$2,220.8 \$357.7 \$1,372.2 \$1,472.
REPAIR DATE Jan-15 Feb-12 Mar-22 Mar-22 Jan-15 Feb-15 Nov-	CLEARED LET STATION REPLACED LOSS REPLACED LOSS TOTAL LET STATION #3 LECONTROL NUMBER OF TABLE LET STATION #3 LECONTROL NUMBER OF TABLE REPLACED CONTACTS ATS REPLACED FOR AT	\$715.7 \$2,222.8 \$253.7 \$1,372.2 \$1,372.2 \$1,472.
REPAIR DATE Jan-15 Feb-12 Mar-22 Mar-22 Mar-22 Jan-15 Feb-15 Nov-15 Mar-16 Oct-16 May-17 Aug-17 Sep-17 Sep-17 Sep-17 Sep-17 Sep-17 Sep-17 Dec-17 Aug-18 Apr-18 May-18 Sep-18 Jun-18 Sep-18 Jun-18	CLEARED LET STATION REPLACED TATA ANSETICATE CONTROLLER REPLACED TATA LET STATION #S LESCRIPTION ULT STATION #S LESCRIPTION INSTALLED SECURITY SYSTEM REPLACED CONTACTS ATS REPLACED CONTACTS ATS CLEARED LET STATION PULLED NON DESECTORS CLEARED LET STATION REPLACED DATES SUPPLY REPLACED DATES TO TATION REPLACED DATES TO TATION	\$715.7 \$2,220.8 \$2,33.3 \$1,573.3 \$1,573.3 \$1,575.3 \$1,666.3 \$2,128.4 \$76,661.2 \$1,311.0 \$544.2 \$334.6 \$334.6 \$335.5 \$2,273.9 \$545.5 \$2,277.9 \$560.5 \$2,277.9 \$5,601.6 \$556.5 \$2,277.9 \$5,601.6 \$556.5 \$2,277.9 \$5,601.6 \$5,576.6\$\$5,576.6\$\$5,576.6\$\$5,576.6\$\$5,576.6\$\$5,576.6\$\$5,576.6\$\$5,576.6\$\$5,576.6\$\$5,576.6\$\$5,576.6\$\$5,576.6\$\$\$5,576.6\$\$\$5,576.6\$\$\$5,576.6\$\$\$5,576.6\$\$\$5,576.6\$\$\$5,576.6\$\$\$5,576.6\$\$\$\$5,576.6\$\$\$\$5,576.6\$\$\$\$5,576.6\$\$\$\$\$5,576.6\$\$\$\$\$5,576.6\$
REPAIR DATE Jan-15 Feb-12 Mar-22 Mar-22 Mar-22 Jan-15 Feb-15 Mar-16 Nov-15 Feb-15 Mar-16 Nov-15 Nov-15 Nov-15 Mar-16 May-17 Aug-17 Sep-	CEANED LET STATION REPLACED LAT INVESTIGATE CONTROLLER REPLACED FOLIATE TOTAL LIFT STATION #3 DESCRIPTION INSTALLE SECRIPTION INSTALLES DECONTROLLER REPARED LAT REPARED REPARED REPARENT REPARED REPARED REPARENT REPARED REPARENT REPARED REPARENT REPARED REPARENT REPARED REPARENT REPARED REPARENT REPARED REPARENT REPARED REPARENT REPARED REPARENT REPARED REPARENT RE	\$715.7 \$2,020.8 \$337.7 \$1,573.3 \$2,228.4 \$76,981.2 \$76,981.2 \$3,527.6 \$1,311.0 \$1,311.0 \$3,462.2 \$5,357.6 \$3,52
REPAIR DATE Jan-15 Feb-12 Mar-22 Mar-22 Mar-22 Jan-15 Feb-15 Mar-16 Nov-15 Feb-15 Mar-16 Nov-15 Nov-15 Nov-15 Mar-16 May-17 Aug-17 Sep-	CLEARED LET STATION REPLACED LOAT INVESTICATE CONTROLLER REPLACED LOAT INVESTICATE CONTROLLER REPLACED LOAT INTERNATION #3 DESCRIPTION INSTALED SECURITY SYSTEM REPLACED ACTION SYSTEM REPLACED CONTACTS ATS REPARED LIT REPARED LIT REPARED LIT REPARED LIT REPARED LIT REPARED LIT REPLACED AND SPECT LIP STATION REPLACED AND SPECT LIP REPLACED AND	\$715.7 \$2,020.8 \$337.7 \$1,573.3 \$2,228.4 \$76,981.2 \$76,981.2 \$3,527.6 \$1,311.0 \$1,31
REPAIR DATE Jan-15 Feb-12 Mar-22 Mar-22 Mar-22 Jan-15 Feb-15 Mar-16 Nov-15 Feb-15 Mar-16 Nov-15 Nov-15 Nov-15 Mar-16 May-17 Aug-17 Sep-	CLEARED LET STATION REPLACED LOAT INVESTICATE CONTROLLER REPLACED LOAT INVESTICATE CONTROLLER REPLACED LOAT INTERNATION #3 DESCRIPTION INSTALED SECURITY SYSTEM REPLACED ACTION SYSTEM REPLACED CONTACTS ATS REPARED LIT REPARED LIT REPARED LIT REPARED LIT REPARED LIT REPARED LIT REPLACED AND SPECT LIP STATION REPLACED AND SPECT LIP REPLACED AND	\$715.7 \$2,020.8 \$337.7 \$1,573.3 \$2,228.4 \$76,981.2 \$76,981.2 \$3,527.6 \$1,311.0 \$1,31
REPAIR DATE Jan-15 Feb-12 Mar-22 Mar-22 Mar-22 Jan-15 Feb-15 Mar-16 Nov-15 Feb-15 Mar-16 Nov-15 Nov-15 Nov-15 Mar-16 May-17 Aug-17 Sep-	CLEARED LET STATION REPLACED LOAT INVESTICATE CONTROLLER REPLACED LOAT INVESTICATE CONTROLLER REPLACED LOAT INTERNATION #3 DESCRIPTION INSTALED SECURITY SYSTEM REPLACED ACTION SYSTEM REPLACED CONTACTS ATS REPARED LIT REPARED LIT REPARED LIT REPARED LIT REPARED LIT REPARED LIT REPLACED AND SPECT LIP STATION REPLACED AND SPECT LIP REPLACED AND	\$715.7 \$2,020.8 \$337.7 \$1,573.3 \$2,228.4 \$76,981.2 \$76,981.2 \$3,527.6 \$1,311.0 \$1,31
REPAIR DATE Jan-15 Feb-12 Mar-22 Mar-22 Mar-22 Jan-15 Feb-15 Mar-16 Nov-15 Feb-15 Mar-16 Nov-15 Nov-15 Nov-15 Mar-16 May-17 Aug-17 Sep-	CLEARED LET STATION REPLACED LOAT INVESTICATE CONTROLLER REPLACED LOAT INVESTICATE CONTROLLER REPLACED LOAT INTERNATION #3 DESCRIPTION INSTALED SECURITY SYSTEM REPLACED ACTION SYSTEM REPLACED CONTACTS ATS REPARED LIT REPARED LIT REPARED LIT REPARED LIT REPARED LIT REPARED LIT REPLACED AND SPECT LIP STATION REPLACED AND SPECT LIP REPLACED AND	\$715.7 \$2,020.8 \$337.7 \$1,573.3 \$2,228.4 \$76,981.2 \$76,981.2 \$3,527.6 \$1,311.0 \$1,31
REPAIR DATE Jan-15 Feb-12 Mar-22 Mar-22 Mar-22 Jan-15 Feb-15 Mar-16 Nov-15 Feb-15 Mar-16 Nov-15 Nov-15 Nov-15 Mar-16 May-17 Aug-17 Sep-	CLEARED LET STATION REPLACED LOAT INVESTICATE CONTROLLER REPLACED LOAT INVESTICATE CONTROLLER REPLACED LOAT INTERNATION #3 DESCRIPTION INSTALED SECURITY SYSTEM REPLACED ACTION SYSTEM REPLACED CONTACTS ATS REPARED LIT REPARED LIT REPARED LIT REPARED LIT REPARED LIT REPARED LIT REPLACED AND SPECT LIP STATION REPLACED AND SPECT LIP REPLACED AND	\$715.7 \$2,020.8 \$337.7 \$1,573.3 \$2,228.4 \$76,981.2 \$76,981.2 \$3,527.6 \$1,311.0 \$1,31
REPAIR DATE Jan-15 Feb-12 Mar-22 Mar-22 Mar-22 Jan-15 Feb-15 Mar-16 Nov-15 Feb-15 Mar-16 Nov-15 Nov-15 Nov-15 Mar-16 May-17 Aug-17 Sep-	CLEARED LET STATION REPLACED LOAT INVESTICATE CONTROLLER REPLACED LOAT INVESTICATE CONTROLLER REPLACED LOAT INTERNATION #3 DESCRIPTION INSTALED SECURITY SYSTEM REPLACED ACTION SYSTEM REPLACED CONTACTS ATS REPARED LIT REPARED LIT REPARED LIT REPARED LIT REPARED LIT REPARED LIT REPLACED AND SPECT LIP STATION REPLACED AND SPECT LIP REPLACED AND	\$715.7 \$2,020.8 \$337.7 \$1,573.3 \$2,228.4 \$76,981.2 \$76,981.2 \$3,527.6 \$1,311.0 \$1,31
REPAIR DATE Jan-15 Feb-12 Mar-22 Mar-22 Mar-22 Jan-15 Feb-15 Mar-16 Nov-15 Feb-15 Mar-16 Nov-15 Nov-15 Nov-15 Mar-16 May-17 Aug-17 Sep-	CLEARED LET STATION REPLACED LOAT INVESTICATE CONTROLLER REPLACED LOAT INVESTICATE CONTROLLER REPLACED LOAT INTERNATION #3 DESCRIPTION INSTALED SECURITY SYSTEM REPLACED ACTION SYSTEM REPLACED CONTACTS ATS REPARED LIT REPARED LIT REPARED LIT REPARED LIT REPARED LIT REPARED LIT REPLACED AND SPECT LIP STATION REPLACED AND SPECT LIP REPLACED AND	\$715.7 \$2,020.8 \$337.7 \$1,573.3 \$2,228.4 \$76,981.2 \$76,981.2 \$3,527.6 \$1,311.0 \$1,31
REPAIR DATE Jan-15 Feb-12 Mar-22 Mar-22 Mar-22 Jan-15 Feb-15 Mar-16 Nov-15 Feb-15 Mar-16 Nov-15 Nov-15 Nov-15 Mar-16 May-17 Aug-17 Sep-	CLEARED LET STATION REPLACED LOAT INVESTICATE CONTROLLER REPLACED LOAT INVESTICATE CONTROLLER REPLACED LOAT INTERNATION #3 DESCRIPTION INSTALED SECURITY SYSTEM REPLACED ACTION SYSTEM REPLACED CONTACTS ATS REPARED LIT REPARED LIT REPARED LIT REPARED LIT REPARED LIT REPARED LIT REPLACED AND SPECT LIP STATION REPLACED AND SPECT LIP REPLACED AND	\$715.7 \$2,020.8 \$337.7 \$1,573.3 \$2,228.4 \$76,981.2 \$76,981.2 \$3,527.6 \$1,311.0 \$1,31
REPAIR DATE Jan-15 Feb-12 Mar-22 Mar-22 Mar-22 Jan-15 Feb-15 Mar-16 Nov-15 Nov-15 Nov-15 Nov-15 Nov-15 Nov-15 Mar-16 May-17 Aug-17 Sep-	CLEARED LET STATION REPLACED LOAT INVESTICATE CONTROLLER REPLACED LOAT INVESTICATE CONTROLLER REPLACED LOAT INTERNATION #3 DESCRIPTION ILET STATION #3 DESCRIPTION REPLACED ACTION REPLACED CONTACTS ATS REPARED LIT REPARED LIT REPARED LIT REPARED LIT REPARED LIT REPARED LIT REPARED LIT REPARED LIT REPARED LIT REPARED LIT REPLACED ARCOL STATION REPLACED ARCOL STATION	\$715.7 \$2,020.8 \$337.7 \$1,573.3 \$2,228.4 \$76,981.2 \$76,981.2 \$3,527.6 \$1,311.0 \$1,31
REPAIR DATE Jan-15 Feb-12 Mar-22 Mar-22 Mar-22 Jan-15 Feb-15 Mar-16 Nov-15 Nov-15 Nov-15 Nov-15 Nov-15 Nov-15 Mar-16 May-17 Aug-17 Sep-	CLEARED LET STATION REPLACED LOAT INVESTICATE CONTROLLER REPLACED LOAT INVESTICATE CONTROLLER REPLACED LOAT INTERNATION #3 DESCRIPTION ILET STATION #3 DESCRIPTION REPLACED ACTION REPLACED CONTACTS ATS REPARED LIT REPARED LIT REPARED LIT REPARED LIT REPARED LIT REPARED LIT REPARED LIT REPARED LIT REPARED LIT REPARED LIT REPLACED ARCOL STATION REPLACED ARCOL STATION	\$715.7 \$2,020.8 \$337.7 \$1,573.3 \$2,228.4 \$76,981.2 \$76,981.2 \$3,527.6 \$1,311.0 \$1,31
REPAIR DATE Jan-15 Feb-12 Mar-22 Mar-22 Mar-22 Jan-15 Feb-15 Mar-16 Nov-15 Nov-15 Nov-15 Nov-15 Nov-15 Nov-15 Mar-16 May-17 Aug-17 Sep-	CLEARED LET STATION REPLACED LOAT INVESTICATE CONTROLLER REPLACED LOAT INVESTICATE CONTROLLER REPLACED LOAT INTERNATION #3 DESCRIPTION ILET STATION #3 DESCRIPTION REPLACED ACTION REPLACED CONTACTS ATS REPARED LIT REPARED LIT REPARED LIT REPARED LIT REPARED LIT REPARED LIT REPARED LIT REPARED LIT REPARED LIT REPARED LIT REPLACED ARCOL STATION REPLACED ARCOL STATION	\$715.7 \$2,020.8 \$337.7 \$1,573.3 \$2,228.4 \$76,981.2 \$76,981.2 \$3,527.6 \$1,311.0 \$1,311.0 \$3,462.2 \$5,57.6 \$3,527
REPAIR DATE Jan-15 Feb-12 Mar-22 Mar-22 Jan-15 Feb-15 Mar-16 Nov-15 Kar-16 May-17 Aug-17 Sep-17 Sep-17 Sep-17 Sep-17 Sep-17 Sep-17 Aug-18 May-18 May-18 May-18 May-18 Sep-18 Jun-18 Sep-18 Sep-18 Jun-18 Sep-18 Jun-18 Sep-18 Jun-18 Sep-18 Jun-18 Sep-18 Jun-18 Sep-18 Jun-18 Sep-18 Jun-18 Sep-18 Jun-18 Sep-18 Jun-18 Sep-18 Jun-18 Sep-18 Jun-18 Sep-18 Jun-18 Sep-18 Sep-18 Jun-18 Sep-18 Jun-18 Sep-18 Jun-18 Sep-18 Jun-18 Sep-18 Jun-18 Sep-18 Jun-18 Sep-18 Jun-18 Sep-18 Jun-18 Sep-18 Jun-18 Sep-18 Jun-18 Sep-20 Sep-	CLEARED LET STATION REPLACED LOAT INVESTICATE CONTROLLER REPLACED LOAT INVESTICATE CONTROLLER REPLACED LOAT INTERNATION #3 DESCRIPTION ILET STATION #3 DESCRIPTION REPLACED ACTION REPLACED CONTACTS ATS REPARED LIT REPARED LIT REPARED LIT REPARED LIT REPARED LIT REPARED LIT REPARED LIT REPARED LIT REPARED LIT REPARED LIT REPLACED ARCOL STATION REPLACED ARCOL STATION	\$715.7 \$2 (22): 8 \$2 (23): 8 \$2 (23): 8 \$1573.3 \$1,573.3 \$1,575.2 \$1,666.3 \$2,223.4 \$76,981.2 \$5,527 \$1,524.5 \$1,224.5\$\$1,224.5\$\$1,224.5\$\$1,224.5\$\$1,224.5\$\$1,225.5\$\$
REPAIR DATE Jan-15 Feb-12 Mar-22 Mar-22 Mar-22 Jan-15 Feb-15 Mar-16 Nov-15 Nov-15 Nov-15 Nov-15 Nov-15 Nov-15 Mar-16 May-17 Aug-17 Sep-	CLEARED LET STATION REPLACED LOAT INVESTICATE CONTROLLER REPLACED LOAT INVESTICATE CONTROLLER REPLACED LOAT INTERNATION #3 DESCRIPTION ILET STATION #3 DESCRIPTION REPLACED ACTION REPLACED CONTACTS ATS REPARED LIT REPARED LIT REPARED LIT REPARED LIT REPARED LIT REPARED LIT REPARED LIT REPARED LIT REPARED LIT REPARED LIT REPLACED ARCOL STATION REPLACED ARCOL STATION	\$715.7 \$2,020.8 \$337.7 \$1,573.3 \$2,228.4 \$76,981.2 \$76,981.2 \$3,527.6 \$1,311.0 \$1,311.0 \$3,462.2 \$5,57.6 \$3,527
REPAIR DATE Jan-15 Feb-12 Mar-22 Mar-22 Mar-22 Jan-15 Feb-15 Mar-16 Nov-15 Nov-15 Nov-15 Nov-15 Nov-15 Nov-15 Mar-16 May-17 Aug-17 Sep-	CLEARED LET STATION REPLACED LOAT INVESTICATE CONTROLLER REPLACED LOAT INVESTICATE CONTROLLER REPLACED LOAT INTERNATION #3 DESCRIPTION ILET STATION #3 DESCRIPTION REPLACED ACTION REPLACED CONTACTS ATS REPARED LIT REPARED LIT REPARED LIT REPARED LIT REPARED LIT REPARED LIT REPARED LIT REPARED LIT REPARED LIT REPARED LIT REPLACED ARCOL STATION REPLACED ARCOL STATION	\$715.7 \$2,020.8 \$337.7 \$1,573.3 \$2,228.4 \$76,981.2 \$76,981.2 \$3,527.6 \$1,311.0 \$1,311.0 \$3,462.2 \$5,57.6 \$3,527

REPAIR DATE	WATER LINE REPAIRS	COST
Jan-15 Jan-15	8627 PINES PLACE - C ATASCOCITA TRACE;ATASCOCITA RD	\$4,328.75 \$1,863.59
Feb-15 Feb-15 Mar-15	ATASCOCITA TRACE;ATASCOCITA RD W LAKE HOUSTON;FM 1960 20350 ALLEGRO SHORES - I 8338 ATASCOCITA LAKE WAY - C	\$1,003.09 \$1,736.47 \$1,148.67 \$2,408.44 \$2,491.30
Mar-15 Jun-15	2030 ALLEGRO SHOKES *1 8338 ATASCOCITA LAKE WAY - C 8406 ATASCOCITA LAKE WAY - C 21222 ATASCOCITA PLACE - 1 PINE ECHO;PINE SHORES - C	\$2,491.30 \$2,135.64 \$4,643.85
Jun-15 Jun-15	KINGS RIVER:ATASCOCITA SHORES - I 7003 LAKE MIST - C 20422 PERRYOAK - C 8203 MAGNOLIA GLEN - I	\$2,467.00 \$57.350.34
Jun-15 Jun-15 Jun-15 Jun-15	20422 PERRYOAK - C 8203 MAGNOLIA GLEN - I 20315 ARROW COVE - C	\$3,480.62 \$2,861.71 \$3,915.68 \$3,967.68
Jun-15 Jul-15 Jul-15	PINE ECHO; PINE SHORES - I 20339 ATASCOCITA SHORES - C CLEANED AND OPERATED VALVES	
Jul-15 Sep-15 Aug-15	19611 PINE CLUSTER - C 7903 DEATON - C	\$0,434.08 \$10,293.06 \$1,263.90 \$2,727.43 \$993.98
Aug-15 Oct-15	19711 HURSTWOOD - C 20510 SUNNY SHORES - C	\$993.96 \$993.98 \$3,199.05 \$1,366.75
Oct-15 Oct-15 Oct-15	20208 A LASCOCITA LAKE 8334 BUNKER BEND - C 7802 HURST FOREST - C	\$7,911.10 \$1,788.86
Aug-15 Oct-15 Oct-15	8315 SHORE GROVE - C 20543 ATASCOCITA SHORES - C 8723 PINES PLACE - C	\$514.21 \$3,394.63 \$3,747.85
Oct-15 Sep-15 Sep-15	8003 HURST FOREST - C 1971 HURSTWOOD - C 20510 SUNNY SHORES - C 2026 ATASCOCTA LAKE 8334 BUNKER BEND - C 7920 HURST FOREST - C 8315 SHORE GROVE - C 20543 ATASCOCTA SHORES - C 8723 PHRS PLACE - C 20506 ATASCOCTA SHORES - C 20310 SPOONWOOD - C 2036 FM 1980 - 1	\$3,661.83 \$11,368.97 \$1,182.14 \$4,325.73
Sep-15 Oct-15 Oct-15 Oct-15	2031 03 00 00 0 0 0 0 0 0 0 0 0 0 0 0 0 0	\$4,325.73 \$1,691.54 \$2,661.06
Oct-15	8331 LAUREL LEAF - C 19523 AUTUMN CREEK - C	\$3,068.52 \$5,227.53
Oct-15 Oct-15 Oct-15	6300 FM 1960 20319 ATASCOCITA SHORES 19606 HURSTWOOD - C	\$5,442.06 \$9,045.70 \$2,863.62 \$6,303.04
Oct-15 Oct-15 Oct-15 Oct-15 Oct-15	20319 ATASCOCITA SHORES 19806 HURSTWOOD - C 7807 BEAVER LAKE - C 8330 SHOREVIEW - C 8318 AMBER COVE - C 8022 TWELFTH FARWAY - C 8022 TWELFTH FARWAY - C 19703 SWEET FORES - C 20407 SUNNY SHORES - C	\$6,303.04 \$1,034.92 \$1,171.50 \$12,269.95
Oct-15 Oct-15 Nov-15	8022 TWELFTH FAIRWAY - C 19703 SWEET FOREST - C	\$12,269.95 \$1,919.39 \$2,556.33
Nov-15	20006 LEGEND OAK - C	\$1,568.42
Nov-15 Dec-15 Nov-15	20339 ALLEGRO SHORES - C 20411 PERRYOAK - I 20115 MAGNOLIA BEND - C 8218 AMBER COVE - I	\$4,935.76 \$1,902.17 \$1,644.72
Jan-16 Nov-15 Dec-15	8218 AMBER COVE - I 20014 EIGHTEENTH FAIRWAY - I 20115 ATASCOCITA SHORES - I	\$1,903.00 \$6,256.40 \$4,903.00
Jan-16 Jan-16 Nov-15	8218 AMBER COVE - 1 20014 EIGHTEENTH FAIRWAY - 1 20115 ATASCOCITA SHORES - 1 8007 SEVENTEENTH GREEN - C 19511 SWEETGUM FOREST - C 0000 DBIG OLODECO - L	\$2,936.31 \$2,225.98 \$2,102.09
Aug-15 Feb-16	8602 PINE SHORES - I 20015 PINEHURST BEND - I 8230 MAGNOLIA GLEN - C 20510 RIVERSIDE PINES - C	\$556.01 \$1,959.73
Feb-16 Feb-16 Nov-15	20510 RIVERSIDE PINES - C 8003 HURST FOREST - C 20010 EIGHTEENTH FAIRWAY - I	\$6,046.17 \$4,834.19 \$3,280.48
Jan-16 Mar-16 Dec-15	20510 RIVERSIDE PINES - C 8003 HURST FOREST - C 20010 EIGHTEENTH FARWAY - I 8014 PINE CUP - I 20315A SUINY SHORES - C 8300 FM 1900 EAST - C 19819 GAMBLE CAK - C 2020 EMOBECROUS - C	\$2,097.78 \$3,048.30 \$2,444.82 \$3,442.58
Apr 16	10720 SINCET FOREST	\$3,442.58 \$1,601.23 \$940.57
May-16 May-16	13/22 SWEET POKEST VT 8322 SHOREGROVE - I ATASCA OAKS FV - C 20323 ATASCOCITA SHORES - C 20003 PINEHURST PLACE - C	\$716.40
May-16 Mar-16 May-16 Jun-16	20323 A LASCOCITA SHORES - C 20003 PINEHURST PLACE - C 21222 ATASCOCITA PINES - C	\$3,146.90 \$8,421.19 \$1,603.25 \$5,925.15
Jun-16 Jul-16 Jul-16	2003 FINEHORS FEACE C 21222 ATASCOCITA PINES - C 8202 ARROW COVE - C 8015 SEVENTEENTH GREEN - C 19823 AUTUMN CREEK - C	\$2,039.37 \$7 138 91
Jul-16 Jul-16	19623 AUTUMN CKEEK - C 8722 SUMMIT PINES - 1 19511 NEHOC - 1 7807 CHERRY PLACE CT - 1 7815 LAKE MIST COURT - 1 19507 AUTUMN CREEK - C 2047 ACAPULOC COVE - C 7707 PINE CUP - 1 2047 CAPULOC COVE - C	\$664.23 \$1,042.55
May-16 Jul-16 Aug-16	7815 LAKE MIST COURT - I 19507 AUTUMN CREEK - C 20347 ACAPULCO COVE - C	\$2,037.52 \$6,193.83 \$2,703.02 \$3,782.50 \$1,962.85 \$2,270.74 \$1,115.74
Sep-16	8906 SHOREVIEW - I	\$1,962.85 \$2,270.74
Sep-16 Sep-16 Oct-16	8319 SHORKVIEW - I 8529 PINES PLACE - C 19819 AUTUMN CREEK - I 8115 PINE GREEN - C 20103 MAGNOLIA BEND - C 8322 SHOREGROVE - I 8122 TWELFTH FARWAY - C 20038 DRIVELIEST DR ACC - C	\$3.078.73
Oct-16 Oct-16 Oct-16	8115 PINE GREEN - C 20103 MAGNOLIA BEND - C 8322 SHOREGROVE - I	\$1,015.41 \$1,997.90 \$3,567.03 \$2,416.66 \$2,382.16
Nov-16 Nov-16 Oct-16	8122 TWELFTH FAIRWAY - C 20018 PINEHURST PLACE - C 6725 ATASCOCITA ROAD - C	\$969.47 \$3,655,78
Nov-16 Nov-16	8122 TWELFTH FAIRWAY - C 2019 PINEIMERS TPLACE - C 6725 ATASCOCITA ROAD - C 8010 TWELFTH FAIRWAY - C 19918 SWEETGUM FOREST - C 2015 MAGNOLA BEND - 1 6628 FM 1960 EAST - C 8111 PINE GREEN - C 7910 SEVENTEENTH GREEN - C 7910 SEVENTEENTH GREEN - C	\$3,400.30 \$2,748.21
Nov-16 Nov-16	6626 FM 1960 EAST - C 8111 PINE GREEN - C	\$1,653.26 \$3,515.75 \$2,094.02
00010	20001 /10/4 0200 00/2 0	\$4,720.61 \$4,653.77 \$4,723.76
Jan-17 Jan-17 Dec-16	7514 PINEHURST TRAIL - C 8406 ATASCOCITA LAKE WAY - C 7501 FM 1960 EAST - C	\$4,653.77 \$4,723.76 \$2,468.99 \$2,094.11 \$23,597.73
Feb-17 Jan-17 Feb-17 Mar-17	20324 ALLEGRO SHORES - C 5714 PINEHURST TRAL - C 8406 ATASCOCITA LAKE WAY - C 2006 LUCIA - I 2008 IV POINT - C 2008 IV POINT - C 8102 TWELFTH FARWAY - C 8102 TWELFTH FARWAY - C 8703 PINES PLACE - C 8703 PINES PLACE - C 8703 PINES PLACE - C	\$2,046.02
Mar-17 Mar-17 Mar-17	8319 LAUREL LEAF - C 20010 FAWN HOLLOW - C 8739 PINES PLACE - C	\$735.54 \$4,390.59 \$2,341.45 \$6,007.08
Mar-17 Mar-17 Mar-17 Apr-17 Apr-17	8739 PINES PLACE - C 19926 EIGHTEENTH FARWAY - I 19510 SUNCOVE - C 8619 PINES PLACE - C 20335 ACAPULCO COVE - I 8223 LAUREL LEAF - C 7815 MAGNOLIA COVE CT	\$2,120.55 \$2,603.08
May-17 May-17 May-17	20335 ACAPULCO COVE - I 8323 LAUREL LEAF - C	\$2,353.85 \$2,286.13 \$3,258.79 \$2,803.37
Jun-17 Jun-17	8811 PINE SHORES DR	\$913.13
Jun-17 Jun-17 Jun-17	20411 SPOONWOOD DR 8735 PINES PLACE DR - C 7411 FM 1960 E	\$2,153.64 \$3,545.23 \$1,692.04
Jul-17 Jul-17	20323 SUNNY SHORES - I REPAIRED 7 COMMERCIAL METERS REPAIRED 5 COMMERCIAL METERS	\$1,118.25
May-17	MATERIALS FOR 16 VALVES	\$577.50 \$17,811.55 \$11,438.22
Aug-17	7915 DEATON - I 8018 PINE CUP DR 20310 Arrow Cove Dr	\$999.10 \$955.98 \$1,036.75
Sep-17 Sep-17 Sep-17 Oct-17	8323 REBAWOOD - C 8026 SEVENTEENTH GREEN - I 7807 CHERRY PLACE CT - C	\$10,216.71 \$2,266.92 \$9,872.10
Oct-17 Oct-17 Oct-17	8026 SEVENTEENTH GREEN - I 7807 CHERRY PLACE CT - C 8930 SHORE VIEW - C 8723 PINES PLACE - C 8030 TWELFTH FAIRWAY - C	\$1,493.69 \$2,539.85 \$3,143.95
Oct-17 Oct-17 Oct-17	20422 WOODSONG - C 19611 PINE ECHO - C 20510 PERRYOAK - C	\$3,143.95 \$1,668.37 \$7,316.28 \$1,507.52 \$9,362.10
Jul-17 Oct-17 Oct-17	20510 PERKTOAK - C 8300 FM 1960 METER 8610 TIMBER VIEW - C 8410 BUNKER BEND - C	\$1,507.52 \$9,362.10 \$2,079.00 \$2,578.62
		\$8,210.09 \$2,139.33 \$748.31
Dec-17 Dec-17 Dec-17 Dec-17 Dec-17 Dec-17 Jan-18	20430 PERKTUAK-G KINGS PARKWAY - HYDRANT - ATASCA OAKS - HYDRANT ATASCA OAKS - HYDRANT 4423 REBAWOOD - C 20419 ATASCA OAKS COCITA SHORES 8010 REBAWOOD - C ATASCA OAKS ELYDBANT	\$/48.31 \$3,731.55 \$4,573.32 \$2,359.29
Jan-18 Jan-18	20419 ATASCOCTTA SHORES 8010 REBAWOOD - C ATASCA OAKS HYDRANT 20016 LECEND DAKS	\$3,666.96
Jan-18 Jan-18 Jan-18 Feb-18 Feb-18 Mar-18 Mar-18 Apr-18 Apr-18	8010 REBAWOOD - C ATASCA OAKS HYDRANT 20015 LEGEND OAKS - C 8726 TIMBER VIEW - C 8118 PINE GREEN - C 8030 SUMMIT PINES - C 8338 ATASCOCITA LAKE WAY - C 8319 INIES PLACE - C 8214 SHOREGROVE - C 9678 ATASCOCITA ENDERE - C	\$605.33 \$3,448.57 \$2,375.25 \$3,106.23 \$4,431.94 \$3,431.57 \$8,804.90
Mar-18 Mar-18 Apr-18	8338 ATASCOCITA LAKE WAY - C 8731 PINES PLACE - C 8214 SHOREGROVE - C	\$4,431.94 \$3,431.57 \$8,804.99
Apr-18 Apr-18 Apr-18	8214 SHOREGROVE - C 20503 ATASCOCITA SHORES - C 8019 REBAWOOD - C 8331 LAUREL LEAF - C 19918 EISHTEENTH FARWAY - C 20419 SPOONWOOD - C	\$6,436.23 \$2,935.94
Apr-18 Apr-18 Apr-19	19918 EIGHTEENTH FAIRWAY - C 20419 SPOONWOOD - C 7814 TWEI ETH FAIRWAY - C	\$1,522.39 \$1,130.34 \$3,145.69 \$4,227.35
May-18 May-18	8014 PINE CUP - C 19520 PINEHURST TRAIL - C	\$4,227.35 \$3,541.21 \$6,334.31 \$3,150.28
May-18 May-18 Jun-18	20419 SPOUNWOUD - C 7814 TWELFTH FAIRWAY - C 8014 PINE CUP - C 19520 PINEHURST TRALL - C ATASCA OAKS;FM 1960-C 20502 RIVERSIDE PINES - I 20007 PINEHURST BEND - I 8211 LAKE SHOPE VIII 4 I	\$1,923.14 \$2,164.48
Jun-18	8710 FM 1960	\$1,868.61 \$4,686.21 \$1,517.70 \$1,389.46
Jun-18 Jun-18	8735 PINES PLACE - I 8734 PINES PLACE - C 8750 FM 1980 F	\$2,538.19 \$778.31
Jul-18	8739 PINES PLACE - C	\$3,458.34 \$7,779.47 \$2,620.43
Aug-18 Aug-18 Aug-18	8/31 PINES PLACE - C 20228 SUNNY SHORES - C 20607 ATASCOCITA SHORES - C 7806 PINE GREEN - C ATASCOCITA SHORES	\$4,672.74 \$1,502.12
Aug-18 Aug-18 Aug-18	ATASCOCITA SHORES 8306 BUNKER BEND - C	\$2,125.90 \$12,704.48 \$2,266.60 \$2,579.92
Aug-18 Sep-18 Sep-18	8306 BUNKER BEND - C 20015 LEGEN OAKS - C 20327 ACAPULCO COVE - C 8222 AMBER COVE - C	\$4,867.77 \$4,297.22
Sep-18 Oct-18 Oct-18	2032/ ACAPULC COVE - C 8222 AMBER COVE - C 8615 SUMMIT PINES - C 8519 REBAWOOD - C 20330 ATASCOCITA SHORES - I 20320 AMBER COVE - C	\$756.73 \$4,589.81 \$5,149.74 \$5,654.12
Oct-18 Sep-18 Dec-18	20320 ATSCOCITA SHORES - C 8203 AMBER COVE - C 18918 TOWN CENTER - C	\$5,654.12 \$3,281.84 \$8,337.57

Jan-19 20021 ALEGRO SHORES - C Jan-19 3864 SHIREYUEV - C Jan-19 20528 PERVOX - C Jan-19 20528 PERVOX - C Jan-19 20528 PERVOX - C Jan-19 20528 PERVOX - C PENJESIS	\$1,428,55 \$1,313,22 \$4,208,30
La	22.441.50 33.212.52 34.22.76 34.24.25.77777777777777777777777777777777
Apr-20 1982 HURSTWOOD -1 Apr-20 1982 HURSTWOOD -1 Apr-20 1982 HURSTWOOD -1 Apr-20 1982 HURSTWOOD -1 HT - C May-20 2010 PERTOM-C HURST - C HURST - C	53, 2086 66 51, 113, 41, 41 51, 2076 66 53, 464 05 54, 464 05 54, 464 05 54, 464 05 54, 464 05 54, 464 05 54, 464 05 54, 464 05 54, 464 05
Cis-28 BROF PM 1980 - C Cis-28 BROF PM 1980 - C Bro-28 DH 1990 Bro-28 DH 1990 Bro-28 DH 1990 Bro-28 DH 1990 Bro-28 DH 1990 Bro-28 DH 1990 Bro-28 DH 2900 Bro-28 DH 2900 Bro-28 BRO-28 DH 2000 Bro-28	82 51518 82 51518 83 64255 84 7525 84 7555 84 75555 84 75555 84 75555 84 75555 84 755555 84 755555 84 7555555 84 7555555555555555555555555555555555555
Alling 21 2021 A1 / Keld C Alling 21 2021 A1 / Keld C Mag 21 7027 H / 1980 - C JJ2 21 8007 M / 1980 - C JJ2 21 8007 M / 1980 - C Seg 21 8727 M / 1980 - C Seg 21 8727 M / 1980 - C Seg 21 9727 M / 1980 - C Seg 21 971 X / 1980 - C Seg 21 977 M / 1980 - C Seg 21 S / 1980 - C Se	51, 146,56 51, 87,67 54, 147,50 54, 147,50 54, 147
GRAND TOTAL	\$491,834.55

GRAND TOTAL

\$491,634.58

#### HARRIS COUNTY MUNICIPAL UTILITY DISTRICT NO. 132 HISTORICAL MAJOR MAINTENANCE SUMMARY Expenses \$2000 and Over May-22

WATER PLANT #1					
REPAIR					
DATE	DESCRIPTION	COST			
Jun-15 REPLAC	ED MERCOID SWITCH	\$975.87			
Jul-15 REPLAC	ED AIR LINE	\$600.49			
Jun-15 INSTALL	ED WELL LOANER MOTOR	\$1,320.23			
Nov-15 REPAIR	ED WELL 1	\$53,468.64			
Jun-16 REPLAC	ED 12" CHECK VALVE	\$3,424.14			
Sep-16 CLEAN	GST 1	\$15,892.56			
Sep-16 REPAIR	ED ATS	\$4,949.32			
Aug-17 CLEANE	D THE GST	\$4,770.49			
Sep-17 CLEANE	D GST AND HPT	\$6,234.49			
Aug-17 REPLAC	ED BP CONTACTS & WP2	\$6,923.54			
Sep-17 REPLAC	ED WELL MOTOR	\$42,445.70			
Dec-17 CLEANE	D GST 1, HPT 1 AND 3	\$3,054.39			
Jun-18 CLEANE	D GST 2	\$5,101.70			
Aug-18 REPLAC	ED AIR COMPRESSOR BELT	\$2,257.20			
Dec-18 REPLAC	ED SOFT START	\$10,621.02			
Jan-19 REPAIR	ED WELL MOTOR	\$29,801.20			
Jan-19 REPAIR	ED WELL MOTOR	\$29,801.20			
Jun-19 REPLAC	ED BLEACH PUMP	\$2,400.00			
Jul-19 INSTALL	ED BACKUP BLEACH PUMP	\$2,400.00			
Aug-19 REPLAC	ED SOIL FROM BLEACH LEAK	\$2,453.95			
Oct-19 CALIBR/	ATE PLC	\$2,878.74			
May-20 REPAIR	BP 4	\$17,385.50			
May-20 REPAIR	GENERATOR EXHAUST	\$3,755.30			
Jan-21 GENERA	TOR RENTAL	\$9,026.56			
May-22 PRESSU	JRE WASH AND CLEAN	\$3,244.13			
TOTAL		\$261,942.23			

.

WATER PLANT #2				
REPAIR DATE	DESCRIPTION	COST		
Jun-15	REPLACED BOOSTER PUMP 2 BREAKER	\$5,977.91		
Aug-15	REPLACED WELL MOTOR	\$32,302.60		
	REPAIRED WELL METER	\$4,364.80		
	REPAIRED BOOSTER PUMP MOTOR 1			
	REPLACED GENERATOR TRANSFER SWITCH			
	REPAIRED BP MOTOR 3	\$5,696.21		
	REINSTALLED BP MOTOR 1	\$3,631.57		
Sep-17	VACTORED AND CLEANED GST	\$3,995.07		
	PUCHASED CONTROL TRANSFORMER			
	REPLACED BOOSTER PUMP 3 STARTER			
	REPLACED BP MOTOR 1	\$5,992.59		
	REPAIR BP2	\$5,041.69		
Nov-18	REPLACED 12" GATE VALVE PURCHASED AIR RELEASE VALVE	\$3,749.19		
	GLEANED GST 2	\$4,950.00		
	REPLACED BLEACH PUMP	\$2,400.00		
	INSTALLED BACKUP BLEACH PUMP			
	REPAIR AIR RELEASE VALVE	\$3,462.13		
	INSTALL SURGE PROTECTION	\$2,964.07		
	REPLACED GST LEVEL GAUGE	\$3,365.61		
	REPLACED GATE VALVE BOLTS BP2			
Apr-22	REPLACED BOOSTER PUMP 2	\$34,199.04		
	TOTAL	\$160,335.10		

LIFT STATION #1					
REPAIR					
DATE	DESCRIPTION	COST			
Apr-16	DERAGGED LIFT PUMPS	\$2,080.85			
Jul-16	CLEANED LIFT STATION	\$28,429.56			
Jun-16	PURCHASE LIFT PUMPS	\$85,987.55			
	REPLACED BREAKERS AND OVERLOADS	\$6,292.44			
	CLEANED LIFT STATION AFTER HURRICANE	\$9,682.83			
	REPLACED VENT CLEANED LIFT STATION	\$2,133.56 \$5,459.65			
	INSTALLED CONTROL PANEL EXHAUST FAN	\$5,459.65 \$2,303.94			
	REPAIRED RAILS	\$2,303.94 \$2.661.12			
	INSTALLED SOFT START	\$2,792.44			
	REPAIRED LIFT PUMP 2	\$17.500.57			
	REPAIRED LP 1	\$18,168,47			
	CLEANED GREASE FROM LIFT STATION	\$25.808.13			
	REMOVE RAGS FROM LP3	\$1,278.65			
	CLEANED GREASE FROM LIFT STATION	\$13,191.49			
Aug-19	REPLACED LP3 CONTACTS	\$1,722.82			
	REPAIRED LP2 CHECK VALVE	\$2,761.35			
	ADDITIONAL LS CLEANING	\$6,068.09			
	PURCHASED/INSTALLED MIXERS	\$22,241.95			
	REPAIRED LP 1	\$24,109.38			
	INSTALLED RENTAL GENERATOR	\$10,441.80			
	CLEANED LS CLEANED LS	\$8,764.38 \$10.369.09			
	GENERATOR RENTAL	\$15,552,90			
	GENERATOR RENTAL	\$8,023.40			
	GENERATOR RENTAL	\$3,285,34			
	GENERATOR RENTAL	\$8.023.40			
Jul-21	INSTALLED NEW VFD LP 3	\$5,473.63			
Jul-21	CLEANED LS	\$9,270.77			
	GENERATOR RENTAL	\$8,023.40			
	CLEANED AND REPAIRED GUIDE RAILS	\$2,750.00			
	GENERATOR RENTAL	\$4,217.95			
	CLEANED LS	\$6,050.84			
	REPLACED CHECK VALVE 1	\$5,678.55			
	GENERATOR RENTAL GENERATOR RENTAL	\$4,217.96 \$2.367.19			
	REBUILT GENERATOR	\$2,367.19 \$33.643.72			
	GENERATOR RENTAL	\$33,643.72 \$4.011.70			
	PURCHASED TRACK MATS	\$6,628.60			
11101-22		\$0,020.00			
	TOTAL	\$437,469.46			

	LIFT STATION #2	
REPAIR		
DATE	DESCRIPTION	COST
Apr-18 REPLA	CED ATS	\$5.081.63
Jun-18 REPLA		\$12,164.02
	ED LIFT STATION	\$2,246.24
	CED GENERATOR	\$37,950.00
May-19 CLEAN TOTAL	ED LIFT STATION	\$2,020.88 \$57,441.89
REPAIR	LIFT STATION #3	
DATE	DESCRIPTION	COST
Nov-15 REPAI		\$5,357.65
Apr-18 REPLA	CED ATS	\$5,081.63
Sep-18 REPLA	CED GENERATOR	\$37,950.00
Jan-19 REPL/	CED FLOODED EQUIPMENT	\$8,500.00
TOTAL		\$56,889.28

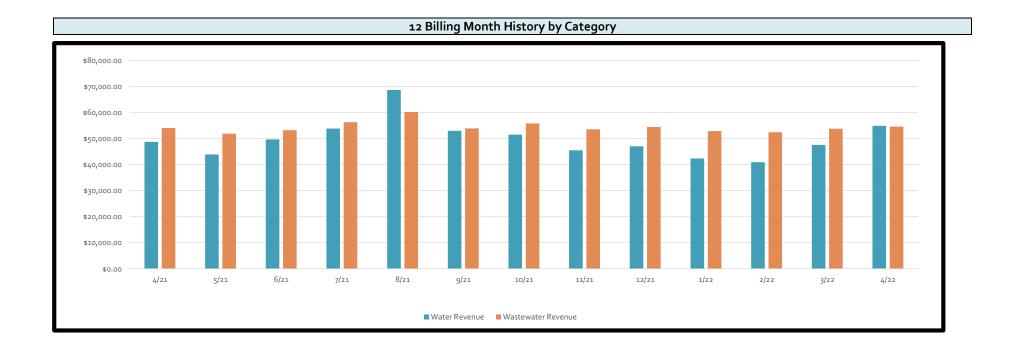
	WATER LINE REPAIRS		Mar-19 19511 SHOREVIEW - I	\$2,347.55
REPAIR DATE	ADDRESS	COST	Mar-19 7806 BEAVER LAKE - C Jan-19 20515 RIVERSIDE PINES - C	\$3,399.42 \$2,197.77
Jan-15	8627 PINES PLACE - C	\$4,328.75	Mar-19 8510 PINES PLACE - C Apr-19 8343 ATASCOCITA LAKE WAY - I	\$2,932.66 \$5,779.41
Jun-15	21222 ATASCOCITA PLACE - I	\$2,135.64	Apr-19 KINGS PARKWAY;FM 1960	\$4,448.37
	PINE ECHO;PINE SHORES - C	\$4,643.85	May-19 8303 ACAPULCO COVE - I	\$2,789.52
Jun-15	KINGS RIVER;ATASCOCITA SHORES - I	\$2,467.00	May-19 8346 ATASCOCITA LAKE WAY - C	\$4,363.14
Jun-15	7803 LAKE MIST - C	\$57,350.34	May-19 DISTRICT AREA - METER TESTING	\$12,111.00
Jun-15	20422 PERRYOAK - C	\$3,480.62	Jun-19 7711 PINE CUP -C	\$3,314.00
	8203 MAGNOLIA GLEN - I	\$2,861.71	Jun-19 8019 SEVENTEENTH GREEN - C	\$8,023.69
Jun-15	20315 ARROW COVE - C	\$3,915.68	Jun-19 20007 EIGHTEENTH FAIRWAY - I	\$2,741.94
	PINE ECHO;PINE SHORES - I	\$3,967.68	Jun-19 8307 LAUREL LEAF - I	\$2,899.79
Jul-15	20339 ATASCOCITA SHORES - C CLEANED AND OPERATED VALVES	\$6,434.08 \$10,293.06	Jul-19 7525 FM 1960 - I	\$2,832.29 \$5,084.61
Mar-15	8406 ATASCOCITA LAKE WAY - C	\$2,491.30	Jul-19 KINGS PARKWAY FV - C	\$2,641.50
	7903 DEATON - C	\$2,727.43	Aug-19 8742 TIMBER VIEW - C	\$10,641.36
	7710 HURST FOREST - C	\$4,325.73	Sep-19 8603 PINES PLACE - C	\$5,173.78
	20510 SUNNY SHORES - C	\$3,199.05	Aug-19 8514 PINES PLACE - C	\$4,298.80
	20206 ATASCOCITA LAKE	\$1,366.75	Oct-19 8026 TWEFLTH FAIRWAY - C	\$4,164.82
	8334 BUNKER BEND - C	\$7,911.10	Oct-19 SUNNY SHORES - C	\$2,476.59
	20543 ATASCOCITA SHORES - C	\$3,394.63	Oct-19 PINE ECHO - C	\$2,893.00
	8723 PINES PLACE - C	\$3,747.85	Oct-19 PINES PLACE - C	\$27,052.51
	20506 ATASCOCITA SHORES - C	\$3,661.83	Nov-19 7011 FM 1960 - C	\$8,828.37
	20310 SPOONWOOD - C	\$11,368.97	Dec-19 19514 SANDY SHORE - C	\$3,340.57
Oct-15	8331 LAUREL LEAF - C	\$3,068.52	Dec-19 20914 ATASCOCITA POINT - C	\$4,932.70
	6300 FM 1960 EAST	\$5,442.06	Dec-19 20123 SUNN Y SHORES - C	\$4,088.15
Oct-15	20319 ATASCOCITA SHORES	\$9,045.70	Jan-20 8423 ATSCOCITA LAKE WAY - C	\$3,494.87
	8022 TWELFTH FAIRWAY - C	\$12,269.95	Jan-20 20415 WOODSONG - I	\$2,375.39
Oct-15	20407 SUNNY SHORES - C	\$2,556.33	Jan-20 8727 PINES PLACE - I	\$4,031.01
	19523 AUTUMN CREEK - C	\$5,227.53	Jan-20 7503 KINGS RIVER - C	\$3,475.19
Nov-15	19607 AUTUMN CREEK - C	\$2,661.06	Jan-20 7702 PINEHURST SHADOW - C	\$5,211.67
	20006 LEGEND OAK - C	\$4,049.35	Feb-20 8015 SEVENTEENTH GREEN - C	\$8,899.16
Nov-15	20339 ALLEGRO SHORES - C	\$4,935.76	Feb-20 19503 ATASCOCITA SHORES - I	\$3,740.17
	20014 EIGHTEENTH FAIRWAY - I	\$6,256.40	Jan-20 8318 BUNKER BEND - C	\$3,834.88
Jan-16	20115 ATASCOCITA SHORES - I	\$4,903.00	Dec-19 20266 IVY POINT - C	\$3,246.32
	8007 SEVENTEENTH GREEN - I	\$2,083.81	Jan-20 8727 PINES PLACE - C	\$5,074.19
Nov-15	8602 PINE SHORES - I	\$2,102.09	Mar-20 20220 ATASCOCITA SHORES - C	\$2,887.00
Feb-16	20510 RIVERSIDE PINES - C	\$6,046.17	Mar-20 8503 PINES PLACE - c	\$3,289.96
Nov-15	8003 HURST FOREST - C 20010 EIGHTEENTH FAIRWAY - I	\$4,834.19 \$3,280.48	May-20 7811 TAMARRON COURT - C	\$3,466.05 \$8,874.93
Jan-16	19511 SWEETGUM FOREST - C	\$2,225.98	May-20 19510 SWEETGUM FOREST - C	\$3,317.36
Jan-16	8014 PINE CUP - I	\$2,097.78	May-20 8707 PINES PLACE - I	\$2,152.24
Jan-16	8300 FM 1960 EAST - C	\$2,444.82	May-20 20119 ATASCOCITA SHORES - I	\$3,768.72
	8007 SEVENTEENTH GREEN - C	\$2,936.31	May-20 20080 SUNNY SHORES - C	\$3,083.68
Mar-16	19619 GAMBLE OAK - C	\$3,442.58	Jul-20 20246 ATASCOCITA LAKE - C	\$3,052.98
Mar-16	20315A SUNNY SHORES - C	\$3,048.30	Aug-20 19710 SWEET FOREST - I	\$3,219.16
May-16	ATASCA OAKS FV - C	\$2,986.82	Aug-20 21102 ATASCOCITA PINES - C	\$3,048.76
	20323 ATASCOCITA SHORES - C	\$3,146.90	Aug-20 20510 RIVERSIDE PINES - C	\$2,261.27
	20003 PINEHURST PLACE - C	\$8,421.19	Aug-20 8007 TWELFTH FAIRWAY - C	\$3,812.63
	8202 ARROW COVE - C	\$5,925.15	Aug-20 19298 W LAKE HOUSTON - I	\$3,330.52
	7807 CHERRY PLACE CT - I	\$2,037.52	Aug-20 20510 PERRYOAK - C	\$6,813.24
	7815 LAKE MIST COURT - I	\$6,193.83	Sep-20 20338 ATASCOCITA SHORES - C	\$9,314.38
	8015 SEVENTEENTH GREEN - C	\$2,039.37	Sep-20 FM 1960	\$5,203.91
	19623 AUTUMN CREEK - C	\$7,138.91	Sep-20 20518 FOREST STREAM - C	\$9,852.50
Oct-16	19507 AUTUMN CREEK - C	\$2,703.02	Sep-20 8338 BUNKER BEND - I	\$2,255.06
	20347 ACAPULCO COVE - C	\$3,782.50	Oct-20 19818 SWEETGUM FOREST - C	\$4,106.41
Sep-16	8523 PINES PLACE - C	\$3,078.73	Oct-20 8003 SEVENTEENTH GREEN - C	\$4,457.91
Oct-16	20103 MAGNOLIA BEND - C	\$3,567.03	Oct-20 8002 TWELFTH FAIRWAY - I	\$2,493.66
Oct-16	6725 ATASCOCITA ROAD - C	\$3,655.78	Oct-20 8300 FM 1960 - C	\$2,290.03
	8010 TWELFTH FAIRWAY - C	\$3,400.30	Oct-20 FM 1960	\$18,984.35
Nov-16	8111 PINE GREEN - C	\$2,094.02	Nov-20 8311 ATASCOCITA LAKE - I	\$3,494.13
	19918 SWEETGUM FOREST - C	\$2,748.21	Dec-20 20319 SPOONWOOD - I	\$2,915.18
	6626 FM 1960 EAST - C	\$3,515.75	Jan-21 20110 ATASCOCITA LAKE - I	\$2,994.38
	7910 SEVENTEENTH GREEN - C	\$4,720.61	Feb-21 8722 TIMBER VIEW - C	\$4,492.50
Dec-16	20331 ACAPULCO COVE - C	\$4,653.77	Mar-21 7625 FM 1960 E - I	\$3,101.73
	20342 ALLEGRO SHORES - C	\$4,723.76	Mar-21 7710 LAGO VISTA - I	\$3,425.63
	7501 FM 1960 EAST - C	\$23,597.73	Mar-21 8215 AMBER COVE - C	\$4,616.04
	20006 LUCIA - I	\$2,046.02	Mar-21 19240 W LAKE HOUSTON	\$2,836.16
	8319 LAUREL LEAF - C 20266 IVY POINT - C	\$4,390.59 \$2,705.39		\$6,558.36 \$15,726.20
	20010 FAWN HOLLOW - C 8739 PINES PLACE - C	\$2,341.45 \$6,007.08		\$5,775.22 \$10,233.38
May-17	19510 SUNCOVE -C 20335 ACAPULCO COVE - I	\$2,603.08 \$2,286.13	Jul-21 7711 LAGO VISTA - C	\$4,346.71 \$3,852.26
May-17	8323 LAUREL LEAF - C 7815 Magnolia Cove Ct	\$3,258.79 \$2,803.37	Aug-21 6924 FM 1960 C	\$3,337.85 \$5,161.89
Jun-17	8735 PINES PLACE DR - C	\$3,545.23	Aug-21 6721 FM 1960 - C	\$3,075.58
	20411 Spoonwood Dr	\$2,153.64	May-21 7811 LAKE MIST - C	\$24,526.57
May-17	REPAIRED 7 COMMERCIAL METERS	\$2,794.00	Oct-21 19300 W LAKE HOUSTON - C	\$5,678.55
	MATERIALS FOR 16 VALVES	\$17,811.55	Sep-21 19911 SWEETGUM FORET - C	\$4,143.90
	INSTALLED INTERCONNECT VALVE	\$11,438.22	Oct-21 7927 FM 1960 EAST - C	\$4,477.16
	19611 PINE ECHO DR	\$3,661.53	Nov-21 7811 FM 1960 EAST - C	\$5,720.81
	INSTALLED 16-INCH VALVE 7351 FM 1960	\$8,627.16	Nov-21 KROGER - INSTALL VALVE	\$17,056.33
	INSTALLED 16-INCH INSTA-VALVE 72151 FM 1960	\$37,291.88	Jan-22 8306 BUNKER BEND - I	\$2,877.33
	INSTALLED 2' IRR SHORT TAP AND METER	\$3,000.00	Jan-22 20015 SWEETGUM FOREST - I	\$3,179.22
	8323 REBAWOOD - C	\$10,216.71	Jan-22 20246 ATASCOCITA LAKE - I	\$20,955.95
Sep-17	8026 SEVENTEENTH GREEN - I	\$2,266.92	Feb-22 20246 ATASCOCITA LAKE - I	\$4,076.94
Sep-17	7807 CHERRY PLACE CT - C	\$9,872.10		\$6,328.69
	8619 PINES PLACE - C 19611 PINE ECHO - C	\$2,353.85 \$7,316.28		\$1,655.06 \$1,250.47
Oct-17	8300 FM 1960 METER	\$9,362.10	Mar-22 8538 ATASCOCITA LAKE - C	\$7,622.45
	8610 TIMBER VIEW - C	\$2,079.00	Feb-22 8514 FM 1960 EAST - C	\$9,852.67
Oct-17	8410 BUNKER BEND - C	\$2,578.62	Mar-22 20007 ATASCA VILLAS - C	\$5,805.67
	8030 TWELFTH FAIRWAY - C	\$3,143.95	Mar-22 6811 ATASCOCITA ROAD - I	\$3,559.63
Dec-17	20430 PERRYOAK-C	\$8,210.09	Mar-22 20010 EIGHTEENTH FAIRWAY - I	\$2,332.24
	8423 REBAWOOD - C	\$4,573.32	Apr-22 7435 FM 1960 EAST	\$3,796.83
Dec-17	8723 PINES PLACE - C	\$2,539.85	Mar-22 20403 WOODSONG COURT - I	\$6,496.32
	20419 ATASCOCITA SHORES	\$2,359.29	Apr-22 8001 FM 1960	\$3,636.70
Jan-18	8010 REBAWOOD - C	\$3,666.96	Apr-22 20927 ATASCOCITA POINT - I	\$2,580.40
	20015 LEGEND OAKS - C	\$1,313.40	Apr-22 19511 SANDY SHORE - I	\$4,058.20
Feb-18	8118 PINE GREEN - C	\$3,106.23	Apr-22 20319 ATASCOCITA SHORE - I	\$5,620.48
	8603 SUMMIT PINES - C	\$2,019.63	Apr-22 8107 REBAWOOD - I	\$2,882.31
Mar-18	8726 TIMBER VIEW - C 8338 ATASCOCITA LAKE WAY - C	\$2,375.25 \$4,431.94		
Apr-18	8214 SHOREGROVE - C 8019 REBAWOOD - C	\$8,804.99 \$2,935.94		
Apr-18	20419 SPOONWOOD - C 7814 TWELFTH FAIRWAY - C	\$3,145.69 \$4,227.35		
May-18	8014 PINE CUP - C 19520 PINEHURST TRAIL - C	\$3,541.21 \$6,334.31		
Mar-18	ATASCA OAKS;FM 1960-C 8731 PINES PLACE - C	\$3,150.28 \$3,431.57		
Jun-18	20007 PINEHURST BEND - I 8710 FM 1960	\$2,164.48 \$4,686.21		
Aug-18	20503 ATASCOCITA SHORES - C 20019 SWEETGUM FOREST - I	\$6,436.23 \$3,458.34		
Aug-18	8739 PINES PLACE - C 20228 SUNNY SHORES - C	\$7,779.47 \$4,672.74		
Aug-18	7806 PINE GREEN - C ATASCOCITA SHORES	\$2,125.90 \$12,704.48		
Aug-18	8306 BUNKER BEND - C 20015 LEGEN OAKS - C	\$2,266.60 \$2,579.92		
Sep-18	8222 AMBER COVE - C 20327 ACAPULCO COVE - C	\$4,297.22 \$4,867.77		
Oct-18	8203 AMBER COVE - C 8519 REBAWOOD - C	\$3,181.84 \$4,589.81		
	20330 ATASCOCITA SHORES - I 20320 ATSCOCITA SHORES - C	\$5,149.74 \$5,654.12		
	TOTAL	\$659,898.93	TOTAL	\$1,210,529.88

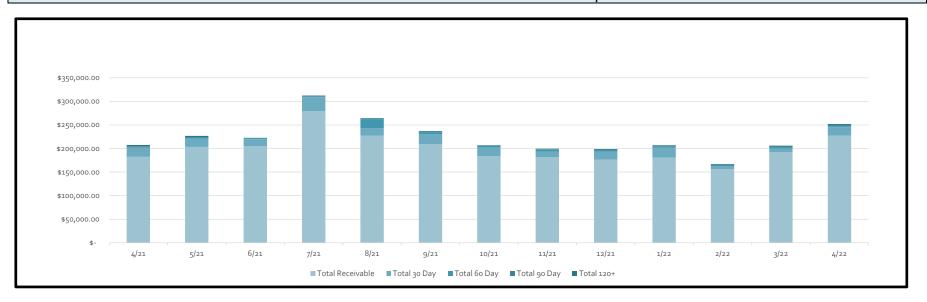
SEWER LINE REPAIRS				
REPAIR				
DATE	ADDRESS	COST		
Apr-15	19703 FAIRWAY ISLAND - C	\$2,860.00		
Jun-15	20019 SWEETGUM FOREST - C	\$4,083.24		
Jun-15	7803 LAKE MIST - C	\$3,085.06		
Oct-15	GOLF COURSE STORM LINE	\$9,459.68		
Nov-15	20314 ALLEGRO SHORES - C	\$5,720.32		
Nov-15	20511 PERRYOAK - C	\$3,025.00		
	8307 REBAWOOD - C	\$8,307.75		
	8218 AMBER COVE - I	\$2,731.44		
	20014 EIGHTEENTH FAIRWAY - C	\$37,580.54		
	20014 EIGHTEENTH FAIRWAY - C	\$3,200.86		
	LIFT STATION 1	\$2,453.93		
	PURCHASED 18" CHECK VALVE	\$14,522.39		
	8307 REBAWOOD - I	\$3,090.52		
Jul-16	7907 PINE GREEN - I	\$2,223.16		
Jul-16	GIS Survey	\$5,780.00		
Aug-16	GIS Survey	\$7,760.00		
	GIS Survey	\$2,760.00		
Jan-17	8314 BUNKER BEND - C	\$3,502.40		
	20303 SPOONWOOD - C	\$2,626.80		
	19706 FAIRWAY ISLAND - C	\$4,876.66		
Mar-17	20303 SPOONWOOD - I	\$2,531.21		
Feb-17	8314 BUNKER BEND - C	\$2,750.00		
Feb-17	20102 ATASCOCITA SHORES - C	\$2,750.00		
	20303 SPOONWOOD - C	\$2,026.20		
Aug-17	21219 KINGS RIVER POINT	\$6,100.00		
	21219 KINGS RIVER POINT	\$4,535.54		
	8318 BUNKER BEND	\$38,222.12		
	8731 PINES PLACE	\$9,578.17		
	8743 PINES PLACE	\$5,679.03		
	SUNNY SHORES	\$7,579.12		
	21219 KINGS RIVER POINT	\$8,863.25		
	SUNNY SHORES;COUNTRY CLUB	\$59,876.30		
	COUNTRY CLUB	\$6,291.90		
	TWELFTH FAIRWAY;FAIRWAY ISLAND	\$4,988.50		
	DISTRICT AREA - TV STORM LINES	\$3,834.36		
	8743 PINES PLACE - SEWER MAIN	\$68,934.42		
	7927 FM 1960 EAST - C	\$4,380.77		
	8338 BUNKER BEND	\$2,735.15		
	8006 FM 1960	\$3,698.90		
	8415 PINES PLACE	\$4,245.43		
	20402 PERRY OAK - I	\$4,371.31		
	8730 TIMBER VIEW - I	\$3,310.67		
	7625 FM 1960 E - C	\$14,305.99		
reb-22	7903 PINE GREEN - C	\$7,069.28		
	TOTAL	\$408,307.37		



### **Billing Summary**

Description May-21		May-22
Number of Accounts Billed	1944	1938
Avg Water Use for Accounts Billed in gallon	11,481	15,751
Total Billed	<b>\$</b> 174,882	\$ 220,861
Total Aged Receivables	\$ 7,249	<b>\$ 6,</b> 109
Total Receivables	\$ 182,131	\$ 226,970





#### 12 Month Accounts Receivable and Collections Report

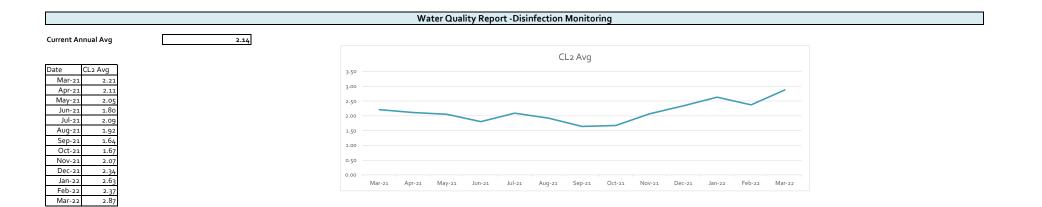
Date	Total Receivable		Total 30 Day	Tot	tal 60 Day	Total 90 Day	Total 120+
4/21	\$	182,130.84	\$ 19,828.1	4 \$	1,834.91	\$ 671.60	\$ 2,966.88
5/21	\$	203,480.29	\$ 17,338.39	9 \$	2,454.91	\$ 1,234.54	\$ 2,261.96
6/21	\$	204,555.19	\$ 15,069.7	1 \$	1,673.91	\$ 634.49	\$ 803.40
7/21	\$	279,055.98	\$ 29,947.72	2 \$	1,240.82	\$ 703.37	\$ 1,293.96
8/21	\$	227,040.36	\$ 16,192.7	4 \$	19,280.12	\$ 531.45	\$ 1,401.04
9/21	\$	209,399.57	\$ 21,150.49	9 \$	3,748.33		\$ 945.19
10/21	\$	183,740.97	\$ 18,647.1	7 \$	3,159.68	\$ 565.85	\$ 815.29
11/21	\$	181,941.06	\$ 11,037.50	0 \$	4,643.37	\$ 812.90	\$ 1,256.31
12/21	\$	176,598.20	\$ 16,948.0	1 \$	3,156.66	\$ 1,108.38	\$ 1,020.46
1/22	\$	180,421.54	\$ 21,596.49	9 \$	2,986.42	\$ 740.14	\$ 1,246.80
2/22	\$	156,160.62	\$ 6,017.9	1 \$	1,750.41	\$ 1,084.32	\$ 1,536.14
3/22	\$	192,473.63	\$ 7,205.3	3 \$	3,305.18	\$ 1,000.62	\$ 2,072.28
4/22	\$	226,969.93	\$ 17,952.5	6 \$	2,588.04	\$ 2,089.32	\$ 2,296.91

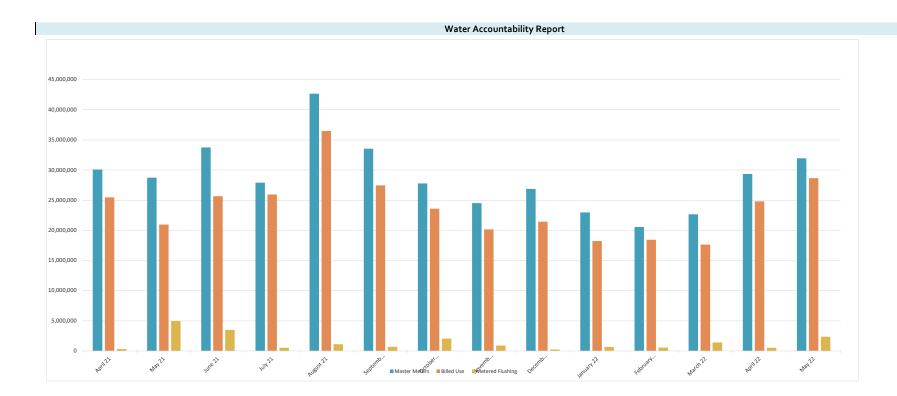
5/18/2022

5/9/2022 5/24/2022 5/31/2022

Board Consideration to Write Off	\$0.00		
Board Consideration Collections	\$351.17		
Delinquent Letters Mailed	81		
Delinquent Tags Hung	31		
Disconnects for Non Payment	9		

#### Water Production and Quality





							Accountability Re	•				
Month	Read Date	Number of Connections	Calendar Month Pumped	Master Meters	Billed Use	Master Meters - Billed Use,	Master Meters - Billed Use / Billed Use, %	Metered Flushing	Gal.s Loss (-)	Accounted For %	Non Metered Water	
Apr-21	4/28/21	1947	29,032,000	30,081,000	25,480,000	4,601,000	15.30%	324,600	4,276,400	86%		* 1,600,000 Kroger leak /water received from HC151 - 1,041,0
May-21	5/28/21	1947	31,582,000	28,727,000	20,964,000	7,763,000	27.02%	4,975,275	2,787,725	90%		
Jun-21	6/29/21	1947	32,241,000	33,746,000	25,649,000	8,097,000	23.99%	3,491,500	4,605,500	86%		Webber and 4,000,000 for water main relocation *1,000,000
Jul-21	7/28/21	1947	31,582,000	27,910,000	25,946,000	1,964,000	7.04%	531,200	1,432,800	95%		*2,000,000 for water break at 7811 Lake Mist +
Aug-21	8/30/21	1947	42,426,000	42,668,000	36,488,000	6,180,000	14.48%	1,105,500	5,074,500	88%		
Sep-21	9/29/21	1945	34,140,000	33,531,000	27,458,000	6,073,000	18.11%	688,225	5,384,775	84%		
Oct-21	10/27/21	1945	31,172,000	27,776,000	23,591,000	4,185,000	15.07%	2,040,800	2,144,200	92%		
Nov-21	11/24/21	1946	26,790,000	24,519,000	20,170,000	4,349,000	17.74%	893,000	3,456,000	86%		*Begin Metered Flushing
Dec-21	12/27/21	1946	26,732,000	26,884,000	21,437,000	5,447,000	20.26%	239,250	3,389,750	87%	1,818,000	
Jan-22	1/26/22	1946	23,944,000	22,984,000	18,237,000	4,747,000	20.65%	656,000	3,531,250	85%	559,750	
Feb-22	2/24/22	1948	20,956,000	20,571,000	18,438,000	2,133,000	10.37%	546,500	592,000	97%	994,500	
Mar-22	3/25/22	1949	26,148,000	22,649,000	17,654,000	4,995,000	22.05%	1,406,750	1,733,200	92%	1,855,050	
Apr-22	4/26/22	1950	29,282,000	29,342,000	24,799,000	4,543,000	15.48%	540,000	3,349,500	89%	653,500	*Added 479,000 to billed for 132-01993-00
May-22	5/26/22	1950	35,163,000	31,947,000	28,667,000	3,280,000	10.27%	2,349,000	829,000	97%	102,000	

Web - CC	CC ACH	CC Instapay	IVR - CC	Web - Eck	Instapay - Eck	Bank ACH	IVR - Eck	Uscan	Ureceivables	Walk i
226	140	34	39	89	8	456	55	377	371	9
					HC 132 Pymts f	or 6/1/21 - 6/30/2	Total Pag	yments	1804	
Web - CC		CC Instapay	IVR - CC		Instapay - Eck	Bank ACH	IVR - Eck	Uscan	Ureceivables	Walk i
235	149	30	46	85	7	450	50	381	353	5
				HC 1	32 Pymts for 7/1	/21 - 7/31/21	Total Pay	yments	1791	
Web - CC		CC Instapay	IVR - CC		Instapay - Eck	Bank ACH	IVR - Eck	Uscan	Ureceivables	
232	159	31	41	89	6	453	49	396	365	
				HC 13	2 Pymts for 8/1	/21 - 8/31/21	Total Pay	yments	1821	
Web - CC	CC ACH	CC Instapay	IVR - CC	Web - Eck	Instapay - Eck	Bank ACH	IVR - Eck	Uscan	Ureceivables	
226	155	28	43	85	10	460	50	393	367	
				HC 13	2 Pymts for 9/1,	21 - 9/30/21	Total Pay	yments	1817	
Web - CC	CC ACH	CC Instapay	IVR - CC	Web - Eck	Instapay - Eck	Bank ACH	IVR - Eck	Uscan	Ureceivables	
246	163	48	47	99	8	462	49	374	358	
				HC 132	Pymts for 10/1	/21 - 10/31/21	Total Pa	yments	1854	
Web - CC	CC ACH	CC Instapay	IVR - CC	Web - Eck	Instapay - Eck	Bank ACH	IVR - Eck	Uscan	Ureceivables	
226	156	24	41	86	7	457	62	373	358	
				HC 132	2 Pymts for 11/1,	/21 - 11/30/21	Total Pa	yments	1790	
Web - CC 238	CC ACH 160	CC Instapay 39	IVR - CC 29	Web - Eck 95	Instapay - Eck	Bank ACH 455	IVR - Eck	Uscan 3 <sup>82</sup>	Ureceivables 363	
230	100	33	-9	33	, ,	455	Total Pa		1812	
				HC 132	Pymts for 12/1	/21 - 12/31/21				
Web - CC 236		CC Instapay	IVR - CC 3 <sup>8</sup>	Web - Eck	Instapay - Eck	Bank ACH 469	IVR - Eck	Uscan 3 <sup>8</sup> 3	Ureceivables	
230	157	33	30	//	/	409	45		352	
				HC 13	2 Pymts for 1/1/	22 - 1/31/22	Total Pay	yments	1797	
Web - CC		CC Instapay	IVR - CC		Instapay - Eck	Bank ACH	IVR - Eck	Uscan	Ureceivables	
245	157	45	36	80	5	476	53	344	354	
				HC 13	2 Pymts for 2/1/	22 - 2/28/22	Total Pay	yments	1795	
Web - CC	CC ACH	CC Instapay	IVR - CC		Instapay - Eck	Bank ACH	IVR - Eck	Uscan	Ureceivables	
236	164	28	34	79	10	482	51	372	350	
				HC 13	2 Pymts for 3/1/	/22 - 3/31/22	Total Pay	yments	1806	
Web - CC	CC ACH	CC Instapay	IVR - CC		Instapay - Eck	Bank ACH	IVR - Eck	Uscan	Ureceivables	
239	157	39	41	89	11	483	49	393	352	
				HC 13	2 Pymts for 4/1/	22 - 4/30/22	Total Pay	yments	1853	
					la stan su Est	Bank ACH	IVR - Eck	Uscan	Ureceivables	
Web - CC	CC ACH	CC Instapay	IVR - CC	Web - Eck			^			
Web - CC 225	CC ACH 161	CC Instapay 31	IVR - CC 31	88	2 Pymts for 5/1/	484	48 Total Pay	349	343 1766	
225	161	31	31	88 HC 13	6 2 Pymts for 5/1/	484 '22 - 5/31/22	Total Pay	349 yments	1766	
	161			88 HC 13	6	484		349		

 Bank ACH =
 Customers set up for recurring draft with their bank account

 IVR - Eck =
 Customer made a payment by check by phone

 Uscan =
 Customer mailed in payment to PO Box on remit stub

 Ureceivables
 Customer has set up payment through their bank and it is a wire transfer

 Walk-in =
 Customer came in to one of our payment offices and made payment with check, cashiers check or money order

#### HC132 - InfraSMART (Scheduled Maintenance Asset Reliability Tracker)

10 Jun 2022 12:39:30PM CST

Go Green! Think before you print.

ched#	District	Asset ID	Asset Description	Asset Address	Activity Code	Activity Description		ast Comp Next Sch
<u>10316</u>	HC132	HC132-	GREASE TRAP	8740 Fm 1960 E	INGREASCO	Monthly Grease Trap	1-M	7/1/20
		GRSTRPAJSCARWA SH1	AJ'SCARWASH- AJ'SCARWASH		м	Inspections - Commercial		
<u>10308</u>	HC132	HC132- GRSTRPALLURENAI LS3	GREASE TRAP ALLURENAILS ALLURENAILS	19250 W Lake Houston Pkwy Dom1	INGREASCO M	Monthly Grease Trap Inspections - Commercial	1-M	7/1/20
<u>10337</u>	HC132	HC132- GRSTRPAPPLEBEES	GREASE TRAP APPLEBEES- APPLEBEES	6925 Fm 1960 E		Monthly Grease Trap Inspections - Commercial	1-M	7/1/20
<u>10281</u>	HC132	HC132-	GREASE TRAP ATASCOCITACOUNTRYCLUB-	20114 Pinehurst Dr	INGREASCO M	Monthly Grease Trap Inspections - Commercial	12-M	7/1/20
<u>10349</u>	HC132	ACOUNTRYCLUB1 HC132-	ATASCOCITACOUNTRYCLUB GREASE TRAP	7500 Atascocita	INGREASCO	Monthly Grease Trap	1-M	7/1/20
		APLAZA1	ATASCOCITAPLAZA- ATASCOCITAPLAZA	Rd	м	Inspections - Commercial		
<u>10287</u>	HC132	HC132- GRSTRPBESTDONU TS1	GREASE TRAP BESTDONUTS-BESTDONUTS	8005 Fm 1960 E	INGREASCO M	Monthly Grease Trap Inspections - Commercial	1-M	7/1/20
	HC132	HC132-	BUFFALOWILDWINGS(LOSV EGA)	6840 FM 1960 E	INGREASCO M	Monthly Grease Trap Inspections - Commercial	1-M	7/1/20
<u>10299</u>	HC132	HC132- GRSTRPBURGERKIN G1	GREASE TRAP BURGERKING BURGERKING	6944 Fm 1960 E	INGREASCO M	Monthly Grease Trap Inspections - Commercial	1-M	7/1/20
<u>10350</u>	HC132	HC132- GRSTRPCAJUNCRA WFISH(PINEECHORE TAILCENTER)1	GREASE TRAP CAJUNCRAWFISH(PINEECH ORETAILCENTER)- CAJUNCRAWFISH(PINEECH ORETAILCENTER)	8502 Fm 1960 E	INGREASCO M	Monthly Grease Trap Inspections - Commercial	1-M	7/1/20
<u>10314</u>	HC132	HC132- GRSTRPCHEVRON1	GREASE TRAP CHEVRON- CHEVRON	8750 Fm 1960 E	INGREASCO M	Monthly Grease Trap Inspections - Commercial	1-M	7/1/20
	HC132		GREASE TRAP CHIL-FIL-A- CHIL-FIL-A	19220 W Lake Houston Pkwy	INGREASCO M	Monthly Grease Trap Inspections - Commercial	1-M	7/1/20
<u>10324</u>	HC132	HC132- GRSTRPCHILIS(BRIN KERTEXASLP)1	GREASE TRAP CHILIS(BRINKERTEXASLP)- CHILIS(BRINKERTEXASLP)	7359 Fm 1960 E	INGREASCO M	Monthly Grease Trap Inspections - Commercial	1-M	7/1/20
<u>10339</u>	HC132	HC132-	GREASE TRAP CHRISTANBROTHER'SAUTO MOTIVE- CHRISTANBROTHER'SAUTO	6935 Atascocita Rd	INGREASCO M	Monthly Grease Trap Inspections - Commercial	1-M	7/1/2
<u>10307</u>	HC132	HC132- GRSTRPCOOKIECO2	MOTIVE GREASE TRAP COOKIECO COOKIECO.	19250 W Lake Houston Pkwy	INGREASCO M	Monthly Grease Trap Inspections - Commercial	1-M	7/1/2
<u>10296</u>	HC132	HC132- GRSTRPCRUMBLEC OOKIE1	GREASE TRAP CRUMBLECOOKIE- CRUMBLECOOKIE	Dom1 7132 Fm 1960 E Bldg A	INGREASCO M	Monthly Grease Trap Inspections - Commercial	1-M	7/1/2
<u>10340</u>	HC132	HC132- GRSTRPDENNYS1	GREASE TRAP DENNY'S- DENNY'S	6920 Fm 1960 E	INGREASCO M	Monthly Grease Trap Inspections - Commercial	1-M	7/1/2
<u>10351</u>	HC132	HC132- GRSTRPDIRTYJUICY	GREASE TRAP DIRTYJUICYBURGER-	6713 FM 1960 E	INGREASCO M	Monthly Grease Trap Inspections - Commercial	1-M	7/1/2
<u>10301</u>	HC132	BURGER1 HC132- GRSTRPEXXON1	DIRTYJUICYBURGER GREASE TRAP EXXON- EXXON	7435 Fm 1960 E	INGREASCO	Monthly Grease Trap	1-M	7/1/2
<u>10290</u>	HC132	HC132- GRSTRPF&LHAIRDE SIGN1	GREASE TRAP F&LHAIRDESIGN- F&LHAIRDESIGN	8005 Fm 1960 E	INGREASCO M	Inspections - Commercial Monthly Grease Trap Inspections - Commercial	1-M	7/1/2
<u>10323</u>	HC132	HC132- GRSTRPFAMOUSWO	GREASE TRAP FAMOUSWOK	6626 Fm 1960 E	INGREASCO M	Monthly Grease Trap Inspections - Commercial	1-M	7/1/2
<u>10289</u>	HC132	HC132- GRSTRPFANTASICC UTS1	GREASE TRAP FANTASICCUTS- FANTASICCUTS	8005 Fm 1960 E	INGREASCO M	Monthly Grease Trap Inspections - Commercial	1-M	7/1/2
<u>10319</u>	HC132	HC132- GRSTRPFIVEGUYS1	GREASE TRAP FIVEGUYS- FIVEGUYS	7405 Fm 1960 E	INGREASCO M	Monthly Grease Trap Inspections - Commercial	1-M	7/1/2
<u>10341</u>	HC132	HC132- GRSTRPGURDYSCA RWASH1	GREASE TRAP GURDY'SCARWASH- GURDY'SCARWASH	6811 Atascocita Rd	INGREASCO M	Monthly Grease Trap Inspections - Commercial	1-M	7/1/2
<u>10348</u>	HC132	HC132-	GREASE TRAP HANDISTOP#81- HANDISTOP#81	8010 Fm 1960 E	INGREASCO M	Monthly Grease Trap Inspections - Commercial	1-M	7/1/2
<u>10334</u>	HC132	HC132-	GREASE TRAP HEARTLANDDENTAL- HEARTLANDDENTAL	6400 Fm 1960 E	INGREASCO M	Monthly Grease Trap Inspections - Commercial	1-M	7/1/2
<u>10320</u>	HC132		GREASE TRAP HEB- HEB#498(STOREDELI)	7405 Fm 1960 E	INGREASCO M	Monthly Grease Trap Inspections - Commercial	1-M	7/1/2
<u>10321</u>	HC132	HC132-GRSTRPHEB2	GREASE TRAP HEB- HEB#498(STORE)	7405 Fm 1960 E	INGREASCO M	Monthly Grease Trap Inspections - Commercial	1-M	7/1/2
<u>10327</u>	HC132	HC132- GRSTRPIHOP1	GREASE TRAP IHOP-IHOP	7353 Fm 1960 E	INGREASCO M	Monthly Grease Trap Inspections - Commercial	1-W	7/1/2
<u>10283</u>	HC132	HC132- GRSTRPITALIANOS1	GREASE TRAP ITALIANO'S- ITALIANO'S	8110 Fm 1960 E	INGREASCO M	Monthly Grease Trap Inspections - Commercial	1-M	7/1/2
<u>10304</u>	HC132	HC132- GRSTRPJACKINTHE BOX1	GREASE TRAP JACKINTHEBOX- JACKINTHEBOX	7417 Fm 1960 E	INGREASCO M	Monthly Grease Trap Inspections - Commercial	1-M	7/1/2
	HC132	HC132-	GREASE TRAP KROGER-	19250 W Lake	INGREASCO	Monthly Grease Trap	1-M	7/1/2

#### HC132 - InfraSMART (Scheduled Maintenance Asset Reliability Tracker)

10 Jun 2022 12:39:30PM CST

hed#	District	Asset ID	Asset Description	Asset Address	Activity Code	Activity Description	Interval	Last Comp No	lex <u>t Sc</u> l
	HC132	HC132- GRSTRPKWIKKARLU	GREASE TRAP KWIKKARLUBE-	8001 Fm 1960 E	INGREASCO M	Monthly Grease Trap Inspections - Commercial	1-M		7/1/2
10328	HC132	BE1 HC132-	KWIKKARLUBE GREASE TRAP	7625 Fm 1960 E	INGREASCO	Monthly Grease Trap	1-M		7/1/2
10020	110102	GRSTRPLAKEHOUS	LAKEHOUSTONAUTOMOTIVE		M	Inspections - Commercial	1 101		17 172
		TONAUTOMOTIVE-	GOODYEAR-						
		GOODYEAR1	LAKEHOUSTONAUTOMOTIVE						
	110.100	110.000	GOODYEAR	7000 5 1000 5		M #1.0 T		L	= / / /0
<u>10302</u>	HC132	HC132-	GREASE TRAP	7920 Fm 1960 E	INGREASCO	Monthly Grease Trap	1-M		7/1/2
		GRSTRPLAVILLAME			м	Inspections - Commercial			
		XICANRESTAURANT							
		1	LAVILLAMEXICANRESTAURA						
10292	HC132	HC132-	GREASE TRAP LOSTCAJUN-	7500 Atascocita	INGREASCO	Monthly Grease Trap	1-M		7/1/2
		GRSTRPLOSTCAJUN		Rd	M	Inspections - Commercial			
10342	HC132	HC132-	GREASE TRAP	7215 Fm 1960 E	INGREASCO	Monthly Grease Trap	1-M		7/1/
		GRSTRPLUPETORTI	LUPETORTILLA-		M	Inspections - Commercial			
		LLA1	LUPETORTILLA						
<u>10315</u>	HC132	HC132-	GREASE TRAP	8750 Fm 1960 E	INGREASCO	Monthly Grease Trap	1-M		7/1/
		GRSTRPMANEEVEN	MANEEVENTHAIRSALON-		М	Inspections - Commercial			
400.40	110400	THAIRSALON1	MANEEVENTHAIRSALON	7000 41		Manifelta Oracia a Tana	4.14	───	7/4/
<u>10346</u>	HC132	HC132-	GREASE TRAP	7203 Atascocita	INGREASCO	Monthly Grease Trap	1-M		7/1/
		GRSTRPMARCOSPIZ		Rd	М	Inspections - Commercial			
10200	HC132	ZA1	MARCO'SPIZZA	6904 Fm 1960 E	INGREASCO	Monthly Grease Trap	1-M	+	7/1/2
10298	HC 132	HC132-	GREASE TRAP	6904 FIII 1960 E			1-111		1/1/
		GRSTRPMCDONALD S#76921	MCDONALD'S#7692- MCDONALD'S#7692		м	Inspections - Commercial			
10201	HC132	S#76921 HC132-	GREASE TRAP	8005 Fm 1960 E	INGREASCO	Monthly Grease Trap	1-M	+	7/1/
10291	10132	GRSTRPNEWORLEA	NEWORLEANSSEAFOOD-	0000 I III 1900 E	M	Inspections - Commercial	1-101		() 1/
		NSSEAFOOD1	NEWORLEANSSEAFOOD-		141	mapecions - commercial			
10303	HC132	HC132-	GREASE TRAP	6400 Kingwood	INGREASCO	Monthly Grease Trap	1-M	<u>†</u> ───	7/1/
		GRSTRPOAKFORES	OAKFORESTELEMENTARYS	Glen Dr	M	Inspections - Commercial	····		., .,
		TELEMENTARYSCH	CHOOL-			inopectione commercial			
		OOL1	OAKFORESTELEMENTARYS						
		002.	CHOOL						
<u>10294</u>	HC132	HC132-	GREASE TRAP ONTHEROX-	7500 Atascocita	INGREASCO	Monthly Grease Trap	1-M		7/1/
		GRSTRPONTHEROX-	BARANDGRILL-ONTHEROX-	Rd	M	Inspections - Commercial			
		BARANDGRILL1	BARANDGRILL						
<u>10297</u>	HC132	HC132-	GREASE TRAP	6946 Fm 1960 E	INGREASCO	Monthly Grease Trap	1-M		7/1/
		GRSTRPPANDAEXP	PANDAEXPRESS-		M	Inspections - Commercial			
		RESS1	PANDAEXPRESS					<u> </u>	- 11 1
<u>10311</u>	HC132	HC132-	GREASE TRAP PAPAJOHNS-	19250 W Lake	INGREASCO	Monthly Grease Trap	1-M		7/1/
		GRSTRPPAPAJOHN	PAPAJOHNS	Houston Pkwy	М	Inspections - Commercial			
40004	110400	S6		Dom1		Marshill Orean Trees	4.14	+	7/4/
10284	HC132	HC132-	GREASE TRAP	8110 Fm 1960 E	INGREASCO	Monthly Grease Trap	1-M		7/1/
		GRSTRPPETER&LIS	PETER&LISASALON-		М	Inspections - Commercial			
10336	HC132	ASALON1 HC132-	PETER&LISASALON GREASE TRAP PIZZAHUT-	6400 Fm 1960 E	INGREASCO	Monthly Grease Trap	1-M	+	7/1/
10000	110102	GRSTRPPIZZAHUT1	PIZZAHUT	0400 I III 1000 E	M	Inspections - Commercial			., .,
10295	HC132	HC132-	GREASE TRAP POTBELLYS-	7132 Fm 1960 E	INGREASCO	Monthly Grease Trap	1-M		7/1/
		GRSTRPPOTBELLYS		Bldg A	M	Inspections - Commercial			
10343	HC132	HC132-	GREASE TRAP	7501 Fm 1960 E	INGREASCO	Monthly Grease Trap	1-M		7/1/
		GRSTRPSHELLCAR	SHELLCARWASH-		M	Inspections - Commercial			
		WASH1	SHELLCARWASH			•			
<u>10293</u>	HC132	HC132-	GREASE TRAP	7500 Atascocita	INGREASCO	Monthly Grease Trap	1-M		7/1/
		GRSTRPSHERRYSC	SHERRY'SCUTCOVACANT	Rd	M	Inspections - Commercial			
		UTCO.1							
<u>10345</u>	HC132	HC132-	GREASE TRAP SHIPLEYS-	7211 Atascocita	INGREASCO	Monthly Grease Trap	1-M		7/1/
40000	110402	GRSTRPSHIPLEYS1	SHIPLEYS	Rd	M	Inspections - Commercial	4.84	<b>↓</b> ┣	
<u>10338</u>	HC132	HC132-	GREASE TRAP	7069 Fm 1960 E	INGREASCO	Monthly Grease Trap	1-M		7/1/
		GRSTRPSHOGUNJA	SHOGUNJAPANESEGRILL-		м	Inspections - Commercial			
10300	HC132	PANESEGRILL1 HC132-	SHOGUNJAPANESEGRILL GREASE TRAP SONIC-SONIC	6700 Em 1960 E	INGREASCO	Monthly Grease Trap	1-M	┼───┼─	7/1/
10300	10132	GRSTRPSONIC1	SALAGE HAF SUNIC-SUNIC	5100 I III 1900 E	M	Inspections - Commercial	1-101		1/1/
10312	HC132	HC132-	GREASE TRAP	19250 W Lake	INGREASCO	Monthly Grease Trap	1-M	┼──┼	7/1/
		GRSTRPSPORTSCLI	SPORTSCLIPS-	Houston Pkwy	M	Inspections - Commercial			.,.,
		PS7	SPORTSCLIPS	Dom1					
<u>10317</u>	HC132	HC132-	GREASE TRAP SUBWAY-	7405 Fm 1960 E	INGREASCO	Monthly Grease Trap	1-M		7/1
		GRSTRPSUBWAY1	SUBWAY		М	Inspections - Commercial			
10335	HC132	HC132-	GREASE TRAP SUPERCUTS-	6400 Fm 1960 E	INGREASCO	Monthly Grease Trap	1-M		7/1/
		GRSTRPSUPERCUT	SUPERCUTS		М	Inspections - Commercial			
		S1						$\vdash$	
<u>10309</u>	HC132	HC132-	GREASE TRAP SUSHI-SUSHI		INGREASCO	Monthly Grease Trap	1-M		7/1/
		GRSTRPSUSHI4		Houston Pkwy	М	Inspections - Commercial			
10000	HC122	LIC122		Dom1		Monthly Crosse Tree	1 M	───┼─	7/4
10333	HC132	HC132-	GREASE TRAP	7126 Fm 1960 E	INGREASCO	Monthly Grease Trap	1-M		7/1/
		GRSTRPTACOBELL#	TACOBELL#2851-		М	Inspections - Commercial			
	HC122	28511	TACOBELL#2851	7251 5- 4000 5		Monthly Crosse Tree	1 M	───┼─	7/4
4000-	HC132	HC132-	GREASE TRAP	7351 Fm 1960 E	INGREASCO	Monthly Grease Trap	1-M		7/1/
<u>10325</u>		GRSTRPTACOCABA	TACOCABANA-TACOCABANA		М	Inspections - Commercial			
<u>10325</u>	HC122	NA1	GREASE TRAP TAILI-TAILI	7948 FM 1960 E	INGREASCO	Monthly Grease Trap	1-M	<b>├───┼</b>	7/4
	110132	HC132- GRSTRPTAILI1	GREASE TRAP TAILI-TAILI	1940 FIVI 1960 E	M	Inspections - Commercial	1 -IVI		7/1/
<u>10325</u> <u>10282</u>		I GROTKPTAILI'I		6931 Fm 1960 E	MINGREASCO	Monthly Grease Trap	1-M	┼───┼─	7/1/
<u>10282</u>		HC132-		10001 1 111 1000 E	11101LLA300		1.111	1	1/1/
<u>10282</u>	HC132	HC132- GRSTRPTARGETST	GREASE TRAP		М	Inspections, Commorgial			
<u>10282</u>		GRSTRPTARGETST	TARGETSTORE(T2389)-		м	Inspections - Commercial			
<u>10282</u> <u>10347</u>	HC132	GRSTRPTARGETST ORE(T2389)1	TARGETSTORE(T2389)- TARGETSTORE(T2389)			-	1-M		7/1/
<u>10282</u> <u>10347</u>		GRSTRPTARGETST ORE(T2389)1 HC132-	TARGETSTORE(T2389)-	19200 W Lake	M INGREASCO M	Inspections - Commercial Monthly Grease Trap Inspections - Commercial	1-M		7/1

#### HC132 - InfraSMART (Scheduled Maintenance Asset Reliability Tracker)

10 Jun 2022 12:39:30PM CST

Go	Green!	Think	before	vou	print.
	0.001		001010	,	print.

Sched#	District	Asset ID	Asset Description	Asset Address	Activity Code	Activity Description	Interval	n! Think befo Last Comp	
	HC132	HC132-	GREASE TRAP	7405 Fm 1960 E	INGREASCO	Monthly Grease Trap	1-M	Last Comp	7/1/202
<u>10318</u>	HC132	HC132- GRSTRPTGFHAIRSA LON1	GREASE TRAP TGFHAIRSALON- TGFHAIRSALON	7405 Fm 1960 E	INGREASCO M	Inspections - Commercial	1-M		7/1/202
<u>10329</u>	HC132	HC132- GRSTRPTHECENTR	GREASE TRAP THECENTREATATASCAOAKS	6300 Fm 1960 E	INGREASCO M	Monthly Grease Trap Inspections - Commercial	1-M		7/1/202
<u>10330</u>	HC132	EATATASCAOAKS1 HC132-	LITTLECEASARS GREASE TRAP	6300 Fm 1960 E	INGREASCO	Monthly Grease Trap	1-M		7/1/202
		GRSTRPTHECENTR EATATASCAOAKS2	THECENTREATATASCAOAKS GREATCLIPS		М	Inspections - Commercial			
<u>10332</u>	HC132	HC132- GRSTRPTINROOFBB	GREASE TRAP TINROOFBBQ TINROOFBBQ	18918 Town Center Blvd	INGREASCO M	Monthly Grease Trap Inspections - Commercial	1-M		7/1/202
<u>10288</u>	HC132	HC132- GRSTRPTRAVIS1	GREASE TRAP TRAVIS'- TRAVIS'	8005 Fm 1960 E	INGREASCO M	Monthly Grease Trap Inspections - Commercial	1-M		7/1/202
<u>10322</u>	HC132		GREASE TRAP WAL-MART- WAL-MART	6626 Fm 1960 E	INGREASCO M	Monthly Grease Trap Inspections - Commercial	1-M		7/1/202
<u>10286</u>	HC132	HC132- GRSTRPWANFU1	GREASE TRAP WANFU- WANFU	8005 Fm 1960 E	INGREASCO M	Monthly Grease Trap Inspections - Commercial	1-M		7/1/202
<u>10285</u>	HC132	HC132- GRSTRPWAZABISUS HI1	GREASE TRAP	8110 Fm 1960 E	INGREASCO M	Monthly Grease Trap Inspections - Commercial	1-M		7/1/202
<u>10326</u>	HC132	HC132- GRSTRPWENDYS1	GREASE TRAP WENDY'S- WENDY'S	7206 Fm 1960 E	INGREASCO M	Monthly Grease Trap Inspections - Commercial	1-M		7/1/202
<u>10306</u>	HC132	HC132- GRSTRPWINGSTOP1	GREASE TRAP WINGSTOP-	19250 W Lake Houston Pkwy Dom1	INGREASCO M	Monthly Grease Trap Inspections - Commercial	1-M		7/1/202
<u>4673</u>	HC132	HC132-LS1	Harris County MUD # 132 - Lift Station # 1	8411 Fm 1960 Rd	MTXCCCOM	Cellular Communications Monthly Service Fee	1-M	4/12/2022	7/1/20
<u>7057</u>	HC132	HC132-LS1	Harris County MUD # 132 - Lift Station # 1	8411 Fm 1960 Rd	PMLSCLEAN	Lift Station Cleanup	1-M	5/23/2022	7/1/20
<u>7308</u>	HC132	HC132-LS1	Harris County MUD # 132 - Lift Station # 1	8411 Fm 1960 Rd E	PM1MGENLD	One Month Generator Load Test PM (Mechanical) must verify work type	1-M	5/9/2022	7/1/20
<u>7309</u>	HC132	HC132-LS2	Harris County MUD # 132 - Lift Station # 2	7603 Kings River Pt	PM1MGENLD		1-M	4/8/2022	7/1/20
<u>7310</u>	HC132	HC132-LS3	Harris County MUD # 132 - Lift Station # 3	21310 Atascocita Point Dr	PM1MGENLD		1-M	5/10/2022	7/1/20
<u>4676</u>	HC132	HC132-WP1	Harris County MUD # 132 - Water Plant # 1	8502 Rebawood Dr	MTXCCCOM	Cellular Communications Monthly Service Fee	1-M	4/12/2022	7/1/20
<u>7311</u>	HC132	HC132-WP1	Harris County MUD # 132 - Water Plant # 1	8502 Rebawood Dr	PM1MGENLD		1-M	6/7/2022	7/1/20
<u>7312</u>	HC132	HC132-WP2	Harris County MUD # 132 - Water Plant # 2	19441 W Lake Houston Pkwy	PM1MGENLD	One Month Generator Load Test PM (Mechanical) must verify work type	1-M	5/12/2022	7/1/20
	HC132	HC132-LS1	Harris County MUD # 132 - Lift Station # 1	8411 Fm 1960 Rd E		Three Month Communication & Alarm System PM (Electrical)	3-М	5/9/2022	8/1/20
<u>6285</u>	HC132	HC132-LS1	Harris County MUD # 132 - Lift Station # 1	8411 Fm 1960 Rd E	PM6MMCKLV	Six Month Check Valve PM (Mechanical) must verify work type	2-M	4/27/2022	8/1/20
<u>7478</u>	HC132	HC132-LS1	Harris County MUD # 132 - Lift Station # 1	8411 Fm 1960 Rd F	PMLSCLEAN	Lift Station Cleanup	6-M	8/30/2021	8/1/20
<u>1395</u>	HC132	HC132-LS2		7603 Kings River Pt	PM3MADLR	Three Month Communication & Alarm System PM (Electrical)	3-M	5/10/2022	8/1/20
<u>6286</u>	HC132	HC132-LS2	Harris County MUD # 132 - Lift Station # 2	7603 Kings River Pt	PM6MMCKLV	Six Month Check Valve PM (Mechanical) must verify work type	6-M	8/16/2021	8/1/20
<u>1396</u>	HC132	HC132-LS3	Harris County MUD # 132 - Lift Station # 3	21310 Atascocita Point Dr	PM3MADLR	Three Month Communication & Alarm System PM (Electrical)	3-M	5/10/2022	8/1/20
<u>1397</u>	HC132	HC132-WP1	Harris County MUD # 132 - Water Plant # 1	8502 Rebawood Dr	PM3MADLR	Three Month Communication & Alarm System PM (Electrical)	3-M	5/11/2022	8/1/20
<u>1398</u>	HC132	HC132-WP2	Harris County MUD # 132 - Water Plant # 2	19441 W Lake Houston Pkwy	PM3MADLR	Three Month Communication & Alarm System PM (Electrical)	3-M	5/16/2022	8/1/20

Harris County Municipal Ut	ility Distric	ct No. 132
DISPOSITION	NUMBER OF CALLS	PERCENTAGE
Adjustment Requests	3	1.88%
Billing Inquiries	31	19.38%
Call Back no Answer	0	0.00%
Current Resident/Pulled Meter	1	0.63%
Delinquency	15	9.38%
Escalation	5	3.13%
General Account Inquiries	41	25.63%
High Consumption	1	0.63%
IVR/AVR Payment Inquiries	0	0.00%
Misapplied Payment	0	0.00%
Miscellaneous	5	3.13%
MVI	20	12.50%
MVI/MVO	1	0.63%
MVO	10	6.25%
New Service	9	5.63%
No Water	2	1.25%
Outbound call to Area Manager/ Other De	3	1.88%
Password Reset	0	0.00%
Payment Plan	0	0.00%
Policy Dispute	0	0.00%
Reread	1	0.63%
Service Outages/Leaks	9	5.63%
Smart Meter Inquiries	2	1.25%
Tax Assessor	0	0.00%
Trash Inquiry	0	0.00%
Water Quality Concern	1	0.63%

Sample	PWSID	PWS Name	Sample Site	County	Collection		Collector	Analysis	System	Sample	Source	Chlorine	Total	E. coli
ID			••••		Date	Time		Time	Туре	Туре		mg/L	Coliform	
5220356	1010616	HC MUD 132	7722 Twelth Fairway	Harris	05/03/22	12:40	RD	17:40	Public	Distribution	Well	2.30	not found	not found
5220357	1010616	HC MUD 132	20327 Sunny Shore	Harris	05/03/22	12:47	RD	17:40	Public	Distribution	Well	1.98	not found	not found
5220358	1010616	HC MUD 132	20335 Atascocita Shores	Harris	05/03/22	12:54	RD	17:40	Public	Distribution	Well	2.40	not found	not found
5220359	1010616	HC MUD 132	8338 Bunker Bend	Harris	05/03/22	13:01	RD	17:40	Public	Distribution	Well	2.30	not found	not found
5220360	1010616	HC MUD 132	8702 Summit Pines	Harris	05/03/22	13:08	RD	17:40	Public	Distribution	Well	2.40	not found	not found
5222327	1010616	HC MUD 132	7722 Twelth Fairway	Harris	05/17/22	11:34	RD	18:25	Public	Distribution	Well	2.12	not found	not found
5222328	1010616	HC MUD 132	Woods on Fairway 16	Harris	05/17/22	11:41	RD	18:25	Public	Distribution	Well	1.85	not found	not found
5222329	1010616	HC MUD 132	8602 Pine Shores	Harris	05/17/22	11:48	RD	18:25	Public	Distribution	Well	1.78	not found	not found
5222330	1010616	HC MUD 132	8702 Summit Pines	Harris	05/17/22	11:56	RD	18:25	Public	Distribution	Well	1.89	not found	not found
5222340	1010616	HC MUD 132	7068 FM 1960 24 Fitness	Harris	05/17/22	13:09	RD	18:25	Public	Distribution	Well	1.92	not found	not found



#### **ENGINEER'S REPORT**

**Date:** June 16, 2022

**To:** Harris County MUD No. 132 Board of Directors

- From: Nicholas N. Bailey, P.E. BGE, Inc.
  - 6. Approve Engineer's Report:
  - a. Annual Tank Evaluations: Update

Tank	Next	Age/Last	Comments
	Evaluation	Recoat	
WP2 welded GST	Mar-23	2011/2022	2022: Full rehab completed in early 2022.
WP1 HPT1	July-22	1997/2018	2021: Exterior and interior. Good overall condition.
WP1 HPT3	July-22	2010/2018	2021: Exterior and interior. Good overall condition.
WP1 bolted GST	July-22	1996/2018	2021: Exterior and interior. Fair overall condition.
WP2 HPT1	Oct-22	2014	2021: Exterior only. Fair overall condition. No corrective action recommended at this time.
WP1 HPT2	Mar-23	1998/2022	2022: Full rehab completed in early 2022.
WP2 bolted GST	Oct-22	1994/Unknown	2021: Overall fair exterior condition with mild corrosion present. Exterior inspection only.
WP1 welded GST	Oct-22	2010	2021: Exterior only. Fair overall condition.
WP2 HPT2	May-22	2019	2021: Exterior and interior: Good overall condition.

We have begun performing the 2022 tank inspections and will have updates in upcoming meetings.

Engineer's Report Harris County MUD No. 132 June 16, 2022 Page 2 of 5

- b. Capital Improvement Projects:
  - i. Waterline Replacement, Phase 2: ACTION ITEM

\The contractor, Android Construction Services, LLC, has finished all water line installation and switchovers of the service connections, and is now finishing up site restoration. A final inspection has been scheduled for July 6. We are presenting and recommending payment of Pay Estimate No. 14 in the amount of **\$30,501.00** (copy attached).

ii. Waterline Replacement, Phase 3: Update

We have all agency approvals on the project and would like to continue discussing the timing for moving forward with advertising the project for bids. We estimate the Phase 3 construction cost to be approximately \$2,350,000.

The scope of Phase 3 includes Pinehurst of Atascocita Section 1, Pinehurst of Atascocita Section 9, and Golf Villas of Atascocita (Pinehurst of Atascocita Section 3, Reserve A). The current scope does include tie-ins at three waterline interconnection points with HCMUD151 in Pinehurst of Atascocita Section 1, and we could consider removing one or more of these. I am including with my report the exhibit showing the locations of the HCMUD132 waterline interconnects.

iii. Waterline Replacement, Phase 4: Update

I am including with my report an exhibit showing the proposed layout for the Phase 4 waterline replacement project. Phase 4 would fill in the remaining areas between the first three phases, and it would have a similar quantity of waterline replacement as Phase 3. We would like to discuss the timing of moving forward with design and survey topo on this project.

The scope of Phase 4 would include Pinehurst of Atascocita Section 7, Pinehurst of Atascocita Section 11, Atascocita Shores Section 3, and Atascocita Shores Section 5.

Engineer's Report Harris County MUD No. 132 June 16, 2022 Page 3 of 5

iv. Rehabilitation of Lift Station Nos. 2 and 3: ACTION ITEM

The contractor, T. Gray Utility & Rehab, has now finished all punchlist items from the final inspection. We do not have a pay estimate to present this month.

As discussed at last month's meeting, we would like to request additional budget for Project Representation (inspection) services for this project. I am presenting documentation showing our actual costs accrued to date, along original approved budget. The scope of work increased during construction, with the additional replacement of existing piping and valves at Lift Station No. 2 and concrete crack repairs in the wet wells at both lift stations. Our original budget for the Project Representation phase was \$12,500, and we're now requesting an additional \$10,000.

v. Lift Station No. 1 Driveway: Update

As discussed at last month's meeting, TxDOT has agreed to relocate the permanent driveway into the facility as part of the roadway expansion project. They anticipate construction of the north lanes being complete by the end of the year, with the new permanent driveway to the site. We were authorized at last month's meeting to begin advertising for bids the site improvements project, and we will start running the advertisement within the next couple of weeks.

vi. Kings River Road Drainage: ACTION ITEM

We now have full approval from Harris County on the construction plans for this project. The project scope consists of lowering of the roadside ditch on the south side of Kings River Road, which will help facilitate drainage in the areas behind the houses on the east side of Kings Crown Ct. We are now requesting the Board's authorization to advertise for bids.

vii. Point Holes 8 and 9 Drainage Improvements: ACTION ITEM

We have now received the request for final payment from the swales contractor, Compact TX Contracting, Inc., and we presenting and recommending payment of Pay Estimate No. 2 & Final in the amount of **\$6,203.30** (copy attached).

Per their proposal that was approved at last month's meeting, Resha Corporation has begun work on the slope paving and rebar around outfall pipe on Point Hole 9.

Engineer's Report Harris County MUD No. 132 June 16, 2022 Page 4 of 5

viii. Drainage Channel Culvert Crossing near Point Hole 2: Update

We have put together an exhibit (copy attached) of a 7'x4' RCB culvert crossing at the existing cart path crossing just east of the Point Hole 2 green. The new culvert will provide additional drainage capacity at the crossing and will be set at a flowline that will help reduce standing water in the upstream and downstream areas of the channel. We have not yet received additional preliminary design and pricing for a bridge option at this location.

ix. Sanitary Sewer Line at 7903 Pine Green Lane: Update

We have now obtained survey topo of the back-of-lot sanitary sewer line and easement areas along Pine Green Lane. The sanitary sewer lines on this street have multiple sags in them, which over time are causing clogs. One of the lines also appears to have a break in it. We are now moving forward with design of a new, deeper sanitary sewer line in this area that can be installed via trenchless construction, with relatively minor impact on the surface.

#### Additional Drainage Areas: Update

Below is our list of areas of potential drainage improvements:

- Drainage Channel Outfall to Atascocita Shores We remain concerned about the area of the drainage channel between the bulkhead/weir and the outfall at Atascocita Shores Drive. I have reached out to staff at Harris County Precinct 3 to inquire about potential partnership programs with the county.
- c. Atascocita Joint Operations Board: No Update

The board meets next Tuesday.

- d. Development Plan Reviews: No Update
- e. Review and Authorize Capacity Commitments: No Update

Engineer's Report Harris County MUD No. 132 June 16, 2022 Page 5 of 5

f. Consider Revisions to Stuckey's Contract: Update

I still have not received an updated proposal from Stuckey's since having some dialogue with them in April regarding questions and comments on their prior submittal. I will follow up again and request an updated proposal that addresses our comments.

### **ACTION ITEMS:**

- 1. Approve Pay Estimate Nos. 14 for the Waterline Replacement, Phase 2.
- 2. Consider Engineer request for additional budget on Rehabilitation of Lift Station Nos 2 and 3 Project.
- 3. Authorize Engineer to advertise for bids the Kings River Road Drainage Project.
- 4. Approve Pay Estimate No. 2 & Final for Point Holes 8 and 9 Drainage Improvements.



June 8, 2022

Harris County MUD No. 132 c/o Myrtle Cruz Inc 3401 Louisiana Street, Suite 400 Houston, Texas 77002

Attention: Karrie Kay

Re: **Pay Estimate No. 14** Harris County MUD 132 Waterline Replacement Phase 2 BGE Job No. 7587-00

Dear Ms. Kay:

Enclosed herewith is Pay Estimate No. 14 from Android Construction Services, LLC for work performed on the referenced project for the period indicated. I have reviewed the quantities completed and submitted for payment, and recommend that this estimate be processed for payment. The enclosed estimate is for your further handling and processing.

Should you have any questions regarding this pay estimate, please contact me at 281-558-8700.

Sincerely,

Gary L. Goessler, PE Project Manager, Construction Management **TBPE Registration No. F-1046** 

cc: Joe Gordin – Android Construction Services, LLC Kathleen Ellison – Norton Rose Fulbright US LLP Jane Maher – Norton Rose Fulbright US LLP Nick Bailey, PE – BGE Kyle Adams, PE – BGE

G:\TXH\Projects\Districts\HCMUD132\7587-00\_WL\_Replacement\_PH2\LD\03\_Constr\07\_Pay\_Est\PE14.docx

Waterline Replacement Phase 2

Contractor: Android Construction Services, LLC

16195 S Hwy 288

 $\sim 2$ 

ounity MUD No. e Cruz Inc . uisiana Street, S . Texas 77002 	2 e 400	ay		1,875,397.00	79,014.78	1,954,411.78	1,906,122.78	190,612.28	1,715,510.50	(1,685,009.50)	329,824.00 188,367,44 (518,191.44)	30,501.00
Harris County MUD N c/o Myrte Cruz Inc 3401 Louisiana Stree Houston, Texas 770 Attention: Ka atte No. 14 intract Amount: \$ ontract Amount: \$ ontract Amount: \$ ontract Amount: \$ ious Payments: \$ ious Payments: \$ ious Payments: \$ shand from PE1 \$ on Hand from PE1 \$ shand from PE1 \$ shand from PE1 \$	lo. 13. 1, Suit 02	arrie K	_									
Harris County M c/o Myrtte Cruz 3401 Louisiana Houston, Texas Attention: atle No. ontract Amount: yrders: ontract Amount: ontract Amount: ious Payments: ious Payments: ious Payments: srials on Hand from PE1 on Hand from PE1 ayment Due:	NUD N Inc Stree	Ÿ	14	67	69	69	69	\$	69	\$	<b>69 69 69</b>	69
	Harris County M c/o Myrtle Cruz 3401 Louisiana Houston, Texas	Attention:	Pay Estimate No.	Original Contract Amount:	Change Orders:	Current Contract Amount:	Completed to Date:	Retainage 10%		Less Previous Payments:	Materials on Hand from PE1 Materials on Hand from PE5 Less Materials on Hand:	Current Payment Due:

Recommended for Approval:

2 ANX

Gary L. Goessler, PE Project Manager, Construction Management TBPE Registration No. F-1046

57 Calendar Days 0 Calendar Days 210 Calendar Days 415 Calendar Days 05/01/22 - 05/31/22 March 29, 2021 April 12, 2021 Joe Gordin 7587-00 Angleton, Texas 77515 Requested Time Extensions: Approved Extensions: Attention: Notice to Proceed: Estimate Period: Contract Date: Contract Time: Time Charged: BGE Job No.

-205 Calendar Days Time Remaining:

6/8/22

LLC
Services,
Construction
droid

Android Construction Services, LLC Harris County MUD No. 132 Waterline Replacement Phase 2 BGE Job No. 7587-00 Pav Fstimate No. 14
--

	Total		\$ 52,000.00	\$ 4,000.00	\$ 12,000.00		\$ 28,964.00	\$ 91,109.00	\$ 24,375.00	\$ 313,352.00	\$ 131,905.00	\$ 542,868.00
	Total Completed		1.00	1.00	1.00		1,114.00	2,939.00	195.00	6,812.00	851.00	9,524.00
. 13	Previous Amount		36,400.00	3,600.00	10,800.00		28,964.00	91,109.00	24,375.00	313,352.00	131,905.00	542,868.00
	Previous Period		0.70 \$	\$ 06.0	\$ 06 <sup>.</sup> 0		1,114.00 \$	2,939.00 \$	195.00 \$	6,812.00 \$	851.00 \$	9,524.00 \$
	Amount This Period		15,600.00	400.00	1,200.00			ā	ì	,	20	
	Completed This Period		0.30 \$	0.10	0.10 \$		0.00	0.00 \$	0.00 \$	0.00 \$	0.00 \$	<b>\$</b> 0.00 €
	Amount		52,000.00	4,000.00	12,000.00		27,846.00	86,831.00	26,500.00	274,252.00	227,385.00	528,903.00
	Unit Price		52,000.00 \$	4,000.00 \$	12,000.00 \$		26.00 \$	31.00 \$	125.00 \$	46.00 \$	155.00 \$	57.00 \$
	Unit		\$ rs	<del>د</del> د	\$ rs		съ СЪ	сь СГ	\$ 5	С Р	с С	ц С
	Contract Quantity		1.00	1.00	1.00		1,071.00	2,801.00	212.00	5,962.00	1,467.00	9,279.00 LF
Harris County MUD No. 132 Waterfine Replacement Phase 2 BGE Job No. 7587-00 Pav Estimate No. 14	otion	UNIT A: BASE BID ITEMS	1. Mobilization; Demobilization; Bonds; Insurance	<ol> <li>Furnish, Install and Maintain Traffic Control Devices and appurtenances, in accordance with the Texas Manual on Uniform Traffic Control Devices (Latest Edition)</li> </ol>	<ol> <li>Site Restoration Including Replacement of Traffic Signs, Irrigation Systems, Remove and Replace Fence, etc.</li> </ol>	4. C900-DR18 (class 235) P.V.C. Water Line (all depths), Trenchless Installation, (including bends, wyes, crosses, plugs and clamps, reducers and tees):	a. 4" Pipe - Restrained Joint	b. 6" Pipe - Restrained Joint	c. 6" Pipe - Restrained Joint with Steel Casing	d. 8" Pipe - Restrained Joint	e. 8" Pipe - Restrained Joint with Steel Casing	f. 12" Pipe - Restrained Joint

6/8/2022

8 - 8

\*\*\*

LLC	
Services,	
Construction 5	
Android (	

5	8											
6/8/2022		Tota	116,820.00	45,600.00	35,200.00	52,800.00	165,000.00	8,550.00	7,000.00	500.00	7,700.00	
6/		Total Completed	531.00 \$	38.00 \$	22.00 \$	22.00 \$	30.00 \$	90.00	2.00 \$	1.00 \$	11.00 \$	
	-	Previous Amount	116,820.00	45,600.00	35,200.00	52,800.00	165,000.00	8,550.00	7,000.00	500.00	7,700.00	•
		Previous Períod	531.00 \$	38.00 \$	22.00 \$	22.00 \$	30.00 \$	\$ 00.06	2.00 \$	1.00 \$	11.00 <del>(s)</del>	
	-	Amount This Period	la∎da	a.	×	ġ		9			8	
		Completed This Period	0.00 \$	0.00 \$	0.00	0.00	\$ 00.0	0.00 \$	0.00 \$	0.00 \$	€A 00.0	
	-	Amount	101,860.00	43,200.00	44,800.00	50,400.00	170,500.00	9,120.00	3,500.00	1,500.00	3,500.00	•
		Unit Price	220.00 \$	1,200.00 \$	1,600.00 \$	2,400.00 \$	5,500.00 \$	95.00 \$	3,500.00 \$	500.00	700.00 \$	
			<del>у</del>	\$	\$	\$	6 <del>9</del>	φ.	\$	<del>6</del> 9	<del>6</del> 9	
		Unit	463,00 LF	0 EA	0 EA	00 EA	0 EA	96.00 LF	0 EA	0 EA	0 EA	
		Contract Quantity	463.0	36.00	28.00	21.00	31.00	96.0	1.00	3.00	5.00	
Android Construction Services, LLC	Harris County MUD No. 132 Waterline Replacement Phase 2 BGE Job No. 7587-00 Pay Estimate No. 14	Description	g. 12" Pipe - Restrained Joint with Steel Casing	nd Box:			Fire Hydrant (including cut-open leads; all depths):	C900-DR18 (class 235) P.V.C. 6" Water Line with Steel Casing (all depths) for F.H. Leads, Trenchless Construction, Complete-in-Place, In Accordance with the Plans and Specifications	S&V	Cut, Plug and Abandon Existing 6" Waterline, Complete-in-Place, In Accordance with the Plans and Specifications	Cut, Plug and Abandon Existing 8" Waterline, Complete-in-Place, In Accordance with the Plans and Specifications	
Android Construc	Harris County MUD No Waterline Replacemer BGE Job No. 7587-00 Pay Estimate No. 14	ftern	g. 12" Pipe - Casing	Gate Valve and Box: a. 6* Pipe	b. 8" Pipe	c. 12" Pipe	Fire Hydran depths):	7. C900-DR18 (c with Steel Cas Trenchless Co In Accordance Specifications	12" x 12" TS&V	Cut, Plug ar Complete-ir Plans and S	10. Cut, Plug an Complete-in Plans and S	

.

6/8/2022

3

2
1
ŝ
ž
Sei
S
Ë
Ž
DS.
ပိ
<u>q</u>
2

Android Construction Services, LL(	Harris County MUD No. 132	Waterline Replacement Phase 2	BGE Job No. 7587-00	Dav Ectimata No. 14
------------------------------------	---------------------------	-------------------------------	---------------------	---------------------

	1	g	0	Q	Q	0	Q	0	0	Q
	- -	3,300.00	2,250.00	4,750.00	3,450.00	2,700.00	3,350.00	1,750.00	1,000.00	300.00
	Total	.,		7			()	<del>, -</del>	-	
		\$	69	Ф	69	\$	б	\$	Ф	69
	Total Completed	3.00	3.00	5.00	3.00	27.00	67.00	7.00	5.00	1.00
	To									
		3,300.00	2,250.00	4,750.00	3,450.00	800.00	750.00	1,750.00	1,000.00	300.00
	Previous Amount	3,3	2,2	4,7	بې م	õ	~	1.7	1,0	ñ
	Ρ									
	s	3.00 \$	3.00 \$	5.00 \$	3.00 \$	8.00 \$	15.00 \$	7.00 \$	5.00 \$	1.00 \$
	Previous Period	e	e	ŝ	e	õ	12	7	ιά	<del>~</del>
	ш.		112			0	00			
	Amount is Period	9	ι.	•	•8	1,900.00	2,600.00		•	
	Amount This Period									
	סס	0.00 \$	0.00 \$	\$	\$ 00	\$	\$ 0	\$	\$	\$
	Completed This Period	0.0	0.0	0.00	0.00	19.00	52.00	0.00	0.00	0.00
-	SŢ	0	0							
	nnt	5,500.00	2,250.00	4,750.00	5,750.00	2,900.00	3,500.00	1,750.00	1,000.00	300.00
	Amount	LC .	N	4	2ı	7	ŝ	~	4	
		<del>9</del> О	<del>6</del> 9	\$ <del>9</del>	\$ 0	\$ <del>\$</del>	\$	\$	е <del>л</del>	\$ <del>.</del>
	Unit Price	1,100.00	750.00	950.00	1,150.00	100.00	50.00	250.00	200.00	300.00
	Unit	\$	<del>ω</del>	ь	\$	<del>67</del>	\$	\$	Ь	69
	Unit	EA	EA	EA	EA	EA	EA	EA	EA	EA
	בס	5.00	3.00	5.00	5.00	29.00	70.00	7.00	5.00	1.00
	Contract Quantity									
		e fline,	suo	SUO	u uus	τ <sup>ω</sup> τ	wo	.Ļ	0	¢)
		" Wate with th	ace, In ecificati	ace, In ecificati	Place, H	Hydrar with the	ned Be	mplete s and	rline, with the	rline, with the
	c	ting 12 dance	e-in-Pl nd Spe	e-in-Pl nd Spe	ete-in-F nd Spe	ig Fire dance	bandor	ox, Co e Plan	Water Jance	Water Jance
14	Description	n Exis Accor ans	omplet Plans a	omplet Plans a	Comple Plans a	Existir Accorr nhs	o be A	with B with th	sed 4' Accor	Accord Accord Ins
ate No.	Des	Vbando ace, In cificatio	tion, C th the F	tion, C In the F	ction, ( h the F	alvage ace, In xificatio	kisers t	' Valve dance	o Propo ace, In cificatio	o Propo ace, In cificatio
Pay Estimate No. 14		g and / e-in-Pli id Spec	connec nce wit	annec nce wit	Conne nce wit	and Si e-in-Pli d Spec	/alve F nd Bury	ow-Off Accor Itions	Clamf a-ìn-Plk d Spec	Clamf e-in-Plk d Spec
Pay		Cut, Plug and Abandon Existing 12" Waterline, Complete-in-Place, In Accordance with the Plans and Specifications	6" Wet Connection, Complete-in-Place, In Accordance with the Plans and Specifications	8° Wet Connection, Complete-in-Place, In Accordance with the Plans and Specifications	12" Wet Connection, Complete-in-Place, In Accordance with the Plans and Specifications	Remove and Salvage Existing Fire Hydrant, Complete-in-Place, In Accordance with the Plans and Specifications	Cut Ex. Valve Risers to be Abandoned Below Grade and Bury	2-inch Blow-Off Valve with Box, Complete-in- Place, In Accordance with the Plans and Specifications	Plug and Clamp Proposed 4" Waterline, Complete-in-Place, In Accordance with the Plans and Specifications	Plug and Clamp Proposed 6" Waterline, Complete-in-Place, In Accordance with the Plans and Specifications
	Item	£ ČÕ⊡	12. Ac	13. 8° Ac	14. 12 Ac	र्यू कू ठू चू	16. G	17. 2-i Plu Sp	8 2 2 2 2 2 2 2 2	وت تو ت
	- 1	<b>*</b> -	-	<u> </u>	<del>.</del>	-	<del>~</del>	-	-	<del>•-</del>

6/8/2022

Ū.

è

ŝ

e in									
	Total	800.00	73,200.00	74,400.00	1,810,993.00	4,690.00	1,500.00	9% 	
	Total Completed	2.00 \$	122.00 \$	93.00 \$	\$	67.00 \$	25.00 \$	0.00 \$	6 00.0
	Previous Amount	400.00	72,600.00	74,400.00	1,788,293.00	ŧ	r	ā	X
	Previous Period	1.00 \$	121.00 \$	93.00	ω	0.00 \$	0.00	0.00 \$	0.0 0
	Amount This Period	400.00	600.00	2	22,700.00	4,690.00	1,500.00	ji	*
	Completed This Period	1.00 \$	1.00 \$	0.00 \$	\$	67.00 \$	25.00 \$	0.00 \$	\$ 00.0
		8	8	0	0	8	Q	Q	0
	Amount	800.00	76,800.00	75,200.00	1,848,597.00	7,000.00	6,000.00	3,600.00	4,400.00
		400.00 \$ 800.	600.00 \$ 76,800.	800.00 \$ 75,200.0	\$ 1,848,597.0	70.00 \$ 7,000.0	60.00 \$ 6,000.C	1,800.00 \$ 3,600.0	2,200.00 \$ 4,400.0
	Unit Price	\$ 400.00 \$	\$ 600.00	\$ 800.00		\$ 20.00	\$ 60.00 \$	\$ 1,800.00 \$	\$ 2,200.00 \$
		\$ 400.00 \$	EA \$ 600.00 \$	EA \$ 800.00 \$		SY \$ 70.00 \$	SY \$ 60.00 \$	EA \$ 1,800.00 \$	\$ 2,200.00 \$
	Unit Price	400.00 \$	\$ 600.00	\$ 800.00		\$ 20.00	\$ 60.00 \$	\$ 1,800.00 \$	2,200.00 \$
Harris County MUD No. 132 Waterline Replacement Phase 2 BGE Job No. 7587-00 Pay Estimate No. 14	otion Contract Unit Unit Price Quantity	\$ 400.00 \$	EA \$ 600.00 \$	EA \$ 800.00 \$		SY \$ 70.00 \$	SY \$ 60.00 \$	EA \$ 1,800.00 \$	\$ 2,200.00 \$

6/8/2022

Android Construction Services, LLC

i)

4

TC	
ion Services, I	
d Construct	
Androi	

Item	m	Contract L Quantity	Unit	Unit Price	Amount	Completed This Period T	Amount This Period	Previous Period	Previous Amount	Total Completed	Total
Ċ.	Block Sodding (Minimum Bid \$5/SY )	100.00	SY	\$ 5.00 \$	500.00	0.00 \$	1	925.00 \$	4,625.00	925.00 \$	4,625.00
Û.	Stage II Inlet Protection Barrier (Minimum Bid \$80/EA )	35.00	EA	\$ 80.00	2,800.00	35.00 \$	2,800.00	0.00 \$	Μ.	35.00 \$	2,800.00
7.	Extra Machine Excavation as Directed by the Engineer, Complete-in-Place, In Accordance with the Plans and Specifications (Minimum Bid \$10/CY )	100.00	;; С	\$ 10.00 \$	1,000.00	100.00 \$	1,000.00	0.00	ii	100.00 \$	1,000.00
œ	Extra Hand Excavation as Directed by the Engineer. Complete-in-Place, In Accordance with the Plans and Specifications (Minimum Bid \$15/CY )	100.00 CY		\$ 15.00 \$	1,500.00	80.00	1,200.00	20.00 \$	300.00	100.00 \$	1,500.00
	Unit B: Supplemental Bid Items - Subtotal			မာ	26,800.00	69	11,190.00	69	4,925.00	\$	16,115.00
MA	MATERIAL ON HAND Fortiline Invoice No. 6051895	1.00 1	LS	\$329,824.00	329,824.00	\$ 00'0		1.00 \$	329,824.00	1.00 \$	329,824.00
	Fortiline Invoices No. 5306042, 434,6651, 4367064, 5376671	1.00 LS	R	\$188,367.44 \$	188,367.44	0.00	3	1.00 \$	188,367.44	1.00 \$	188,367.44
	Pipe Installed					0.00 \$	<b>3</b> 2	-1,00 \$	(329,824.00)	-1.00 \$	(329,824.00)
	Various Pipe Fittings Installed					0.00	ž	-1.00 \$	(188,367.44)	-1.00 \$	(188,367,44)
	Material On Hand - Subtotal					ю	ä	θ	188,367.44	Ю	a a

6/8/2022

a 15

9

\$ 1,875,397.00

Total Contract Amount:

$\sim$
2
0
$\sim$
ω
ര്
~

a 5

3

LLC	
rvices,	
ion Se	
nstructi	
d Cor	
Androi	

Harris County MUD No. 132 Waterline Replacement Phase 2 BGE Job No. 7587-00 Pay Estimate No. 14

Pay Estimate No. 14	14								_				ŧ.
Item Des	Description Co Qu	Contract Quantity	Unit	С <sup>и</sup>	Unit Price	Amount	Completed This Period	Amount This Period	Previous Period	Previous Amount	Total Completed	Total	
Change Order No. 1													
Additional Pipe Fittings	ß	21.00	EA	б	567.00 \$	11,907.00	0.00 \$	e.	21.00 \$	11,907.00	21.00 \$	11,907.00	
Change Order No. 2													
	<u>ADD:</u>												
Double Meter Connect Branch Assembly	Double Meter Connection - 1" x 3/4" x 6.5" U- Branch Assembly	123.00	EA	\$	136.00 \$	16,728.00	0.00 \$		123.00 \$	16,728.00	123.00 \$	16,728.00	
Change Order No. 2 - Subtotal	Subtotal				₩	16,728.00	ю	ŝ	ю	16,728.00	Ю	16,728.00	
Change Order No. 3													
۹	<u>ADD:</u>												
6" Certa-Lok in lieu of Diamond-Lok PVC	Diamond-Lok PVC	1.00	S			8,760.00	0.00 \$	ž		8,760.00		8,760.00	
Additional Mega-Lugs and Sleeves	and Sleeves	1.00	S	€ €	11,595.65 \$	11,595.65	0.00 \$	200	1.00 \$	11,595.65	1.00 \$	11,595.65	
Change Order No. 3 - Subtotal	Subtotal				€	20,355.65	ы	Ű.	Ф	20,355.65	<del>ር</del>	20,355.65	
Change Order No. 4													
4	<u>ADD:</u>												
2-Inch Long Service		4.00	EA	69	2,400.00 \$	9,600.00	0.00	Ň	4.00 \$	9,600.00	4.00 \$	9,600.00	
Bore under Sunny Shores Drive to Connect ( Meter (includes 12"x6" TS&V, 6-inch C900 PVC with 16" Steel Casing, restrained joints, fittings, Disinfection and Pressure Testing, Restoration)	Bore under Sunny Shores Drive to Connect 6" Meter (includes 12"x6" TS&V, 6-inch C900 PVC with 16" Steel Casing, restrained joints, fittings, Disinfection and Pressure Testing, Restoration)	1.00	LS	\$	20,424,13 \$	20,424.13	\$ 00.0	Ĩ.	1.00 \$	20,424.13	1.00 A	20,424.13	

Ģ

LLC
Services,
Construction
Android

9i = 3i

6/8/2022

×.

Harris County MUD No. 132 Waterline Replacement Phase 2 BGE Job No. 7587-00

Total	30,024.13	1,906,122.78
Total Completed	\$	÷
Previous Amount	30,024.13	1,872,232.78
Previous Period	\$	Ь
Amount This Period	<u>n</u>	33,890.00
Completed This Period	\$	69
Amount	\$ 30,024.13	\$ 1,954,411.78
Unit Price		
Unit		
Contract Quantity		
Description	τge Order No. 4 - Subtotal	ö
Item	Char	Totals:
	Description Contract Unit Unit Price Amount Completed Amount Previous Previous Total Total This Period Period Amount Completed	Description       Contract       Unit       Unit       Unit       Unit       Total       Total       Total       Total       Total         Change Order No. 4 - Subtotal       Camble of anount       Cample of anount       This Period       This Period       This Period       Period       Amount       Completed       Completed

~



May 16, 2022

Harris County MUD No. 132 c/o Myrtle Cruz Inc 3401 Louisiana Street, Suite 400 Houston, Texas 77002

Attention: Karrie Kay

Re: Pay Estimate No. 2-Final Harris County MUD 132 Golf Course Drainage Improvements BGE Job No. 8506-00

Dear Ms. Kay:

Enclosed herewith is Pay Estimate No. 2-Final from Compact TX Contracting, Inc. for work performed on the referenced project for the period indicated. I have reviewed the quantities completed and submitted for payment, and recommend that this estimate be processed for payment. The enclosed estimate is for your further handling and processing.

Should you have any questions regarding this pay estimate, please contact me at 281-558-8700.

Sincerely,

Gary L. Goessler, PE Project Manager, Construction Management

TBPE Registration No. F-1046

 cc: Ayman Salem – Compact TX Contracting, Inc. Kathleen Ellison – Norton Rose Fulbright US LLP Jane Maher – Norton Rose Fulbright US LLP Nick Bailey, PE – BGE Kyle Adams, PE – BGE

G:\TXH\Projects\Districts\HCMUD132\8506-00-Point\_Holes\_8&9\_DraInage\LD\03\_Constr\07\_Pay\_Est\PE2+Final.docx

**Golf Course Drainage Improvements** 

.....

Owner: Harris County MUD No. 132 c/o Myrte Cruz Inc 3401 Louisiana Street, Suite 400 Houston, Texas 77002	ly MUD Nuz Inc uz Inc ina Stree xas 7700	lo. 132 t, Suite 400 32	Contractor: Compact T 19207 Broc Houston, T	Compact TX Contracting, Inc. 19207 Brook Village Road Houston, Texas 77084
Attention:	Karrie Kay	ƙay	Attention:	Ayman Salem
Pay Estimate No.	2-Final		BGE Job No.	8506-00
Original Contract Amount:	\$	69,928.00	Estimate Period:	03/01/22 - 03/31/22
Change Orders: Adjustments:	\$\$ \$\$	8,000.00 2,105.00	Contract Date:	January 14, 2022
Current Contract Amount:	69	80,033.00	Notice to Proceed:	January 17, 2022
Completed to Date:	\$	80,033.00	Contract Time:	30 Calendar
Retainage 0%	••	285	Time Charged:	74 Calendar
Balance:	\$	80,033.00	Approved Extensions:	0 Calendar
Less Previous Payments:	↔	73,829.70	Time Remaining:	-44 Calendar
Current Payment Due:	\$	6,203.30		
Recommended for Approval:	<u>::</u>		Acknowledged for Compact TX Contracting, Inc.:	ct TX Contracting, Inc.:
Bar L. Goessier, PE	5/1	5/16/22	BY: Aut	Kyman Salem

0 Calendar Days

-44 Calendar Days

74 Calendar Days

30 Calendar Days

Gary L. Goessler, PE Project Manager, Construction Management BGE TBPE Registration No. F-1046

Title: Ayman Salem - CEO & Owner en Salem

Date: 5/24/22

lnc.
ntracting,
IX Co
Compact 7

Harris County MUD No. 132 Golf Course Drainage Improvements BGE Job No. 8506-00 Pay Estimate No. 2-Final

	ray Esumate No. 2-Final						-						
ltern	Description	Contract ( Quantity	Unit	Unit Price	Amount	Completed This Period	Amount This Period	Previous Period	Previous Amount	Total Completed	Total	Adjustments	nents
<b>UNI</b>	UNIT A: SITE PREPARATION												
÷	Site Preparation: To remove stumps, logs, vegetation, fences, rubbish, debris, organic matter and other objectionable material per the specifications.	2.00 AC	¢ V	11,000.00 \$	22,000.00	<b>₽</b> 00.0	а́	2:00 \$	22,000.00	2.00 \$	22,000.00	S	
ci	Remove existing tree (to be disposed of by others)	1.00	EA \$	500.00 \$	500.00	0.00 \$	a.	6.00 \$	3,000.00	6.00 \$	3,000.00	s	2,500.00
	Unit A: Site Preparation - Subtotal			ы	22,500.00	63	аř	ы	25,000.00	69	25,000.00		
UNU	<u>UNIT B: DRAINAGE SYSTEM</u>												
-	Remove exisiting inlet structures and plug existing storm pipes	4.00 EA	EA EA	1,000.00 \$	4,000.00	-2.00 \$	(2.000.00)	4.00 \$	4,000.00	2.00 \$	2,000.00	\$	(2,000.00)
67	Proposed Swale (to be seeding/sod by others)	2,004.00	г В	5.00 \$	10,020.00	0.00 \$	a.	2,425.00 \$	12,125.00	2,425.00 \$	12,125.00	s	2,105.00
က်	Remove and Replace existing concrete sidewalk	60.00	SY \$	100.00 \$	6,000.00	0.00 \$	16	110.00 \$	11,000.00	110.00 \$	11,000.00	s	5,000.00
4	Demuck Existing Swale	318.00	LF \$	6.00 \$	1,908.00	\$ 00'0	u.	318.00 \$	1,908.00	318.00 \$	1,908.00	s	3
	Unit B: Drainage System - Subtotal			Ś	21,928.00	\$	(2.000.00)	63	29,033.00	43	27,033.00		

5/16/2022

17

5/16/2022

 $^{*}$ 

Compact TX Contracting, Inc.

Harris County MUD No. 132 Goff Course Drainage Improvements BGE Job No. 8506-00 Pay Estimate No. 2-Finat

	ct Unit Unit Price Amount Completed Amount Previous Previous Total Total Adjustments 34 Amount Completed Amount Completed Adjustments		00.00 CY \$ 20.00 \$ 20.000.00 0.00 \$ - 1,000.00 \$ 20,000.00 \$ 20,000.00 \$ -	\$ 20,000.00 \$ ± \$ 20,000.00		00.00 CY \$ 10.00 \$ 1,000.00 0.00 \$ - 0.00 \$ - 0.00 \$ 5 (1,000.00)	50.00 SY \$ 20.00 \$ 1,000.00 0.00 \$ 0.00 \$ 0.00 \$ \$ (1,000.00)	50.00 CY \$ 18.00 \$ 900.00 0.00 \$ 0.00 \$ 0.00 \$ (900.00)	50.00 CY \$ 22.00 \$ 1,100.00 0.00 \$ = 0.00 \$ = 0.00 \$ = 3 (1,100.00)	1.00 AC \$ 1,000.00 \$ 1,000.00 0.00 \$ - 0.00 \$ - 0.00 \$ - \$ (1,000.00)	00.00 CY \$ 5.00 \$ 500.00 0.00 \$ . 0.00 \$ . \$ (500.00)	
	Unit Price		1,000.00 CY \$ 20.00 \$	\$		\$ 10.00 \$	\$ 20.00 \$	\$ 48.00 \$	\$ 22.00 \$	AC \$ 1,000.00 \$	5.00 \$	
BGE Job No. 8506-00 Pay Estimate No. 2-Final	ttern Description	UNIT C: DISPOSAL OF SWALE EXCAVATION	<ol> <li>OFF-SITE Disposal of Excess Swale Excavation per Grading Plan (including hauling and stockpiling) (Any inquines regarding this quantity shall be made a minimum of 72 hours prior to bid opening. No adjustments will be made to this quantity after bids are opened)</li> </ol>	Unit C: Disposal of Swale Excavation - Subtotal	<u>UNIT D. EXTRA PAY ITEMS</u>	<ol> <li>Miscellaneous Excavation (\$4.00 per CY minimum)</li> </ol>	<ol> <li>Class "A" Reinforced Concrete (6-inch thick) (\$20.00 per SY minimum)</li> </ol>	3. Bank Sand Backfill (\$18.00 per СҮ minimum)	<ol> <li>Cernent Stabilized Sand (\$22.00 per CY minimum)</li> </ol>	<ol> <li>Clearing (\$1,000.00 per AC minimum)</li> </ol>	<ol> <li>Offsite Disposal of Unsuitable Material (\$5.00 per CY minimum)</li> </ol>	

0

5/16/2022

\*2

Compact TX Contracting, Inc.

Harris County MUD No. 132 Golf Course Drainage Improvements BGE Job No. 8506-00 Pay Estimate No. 2-Final

	Adjustments				Ŭ.		a		2,105.00
,	<				69				69
	Total				8,000.00	8,000.00	3	ă.	\$ 80,033.00
	Total Completed				1.00 \$	\$	0.00 \$	0.00 \$	69
	Previous Amount				8,000.00	8,000.00		0	\$ 82,033.00
	Previous Period				1.00 \$	\$	<b>\$</b> 00.0	0.00 \$	\$
12.	Amount This Period				365	¥	8	ж. Т	\$ (2.000.00)
	Completed This Period				0.00 \$	S	\$ 00.0	0.00 \$	69
197	Amount	69,928.00			8,000.00	8,000.00		×	77,928.00
	Unit Price	\$			8,000.00 \$	\$	\$	\$	69
	Unit L				1.00 LS \$				
	Contract Quantity								
Pay Estimate No. 2-Final	Description	Total Contract Amount:	Change Order No. 1	AUU:	Hauling and disposal of additional trees and debris	Change Order No. 1 - Subtotal	Change Order No. 2	Change Order No. 3	als:
	Item	Tot	Change		Hau	Ö	Change	Change	Totals:

ო

### CONTRACTOR AFFIDAVIT FOR FINAL PAYMENT AND BILLS PAID

STATE OF TEXAS §

COUNTY OF HARRIS §

BEFORE ME, the undersigned authority, on this day personally appeared Ayman Salem the CEO & Owner

of <u>Compact TX Contracting Inc.</u> ("CONTRACTOR"), party to that certain Contract entered into on the <u>9</u> day of <u>May</u>, 20<u>22</u>, between **Harris County Municipal Utility District No. 132** and CONTRACTOR for the erection, construction, and completion of certain improvements and/or additions upon the following described premises, to wit:

### "Construction of Golf Course Drainage Improvements, Harris County, Texas."

Said party being by me duly sworn states upon oath that the said improvements (and the labor and materials supplied in connection therewith) have been erected and completed in a good and workmanlike manner and in full compliance with the above referred to Contract and the agreed plans and specifications therefore.

CONTRACTOR further states that he has paid in full all bills and claims for materials furnished and labor performed on said Contract and that there are no outstanding unpaid bills or claims for labor performed or materials furnished upon said job.

CONTRACTOR represents that the person executing this affidavit on behalf of CONRACTOR is duly authorized to sign this affidavit and to legally bind CONTRACTOR hereto. All of the provisions of this affidavit shall bind CONTRACTOR, its heirs, representatives, successors and assigns and shall inure to the benefit of OWNER, and its legal representatives, successors, assigns.

THIS AFFIDAVIT IS BEING MADE BY THE UNDERSIGNED REALIZING THAT IT IS IN RELIANCE UPON THE TRUTHFULNESS OF THE STATEMENTS CONTAINED HEREIN THAT FINAL AND FULL SETTLEMENT OF THE BALANCE DUE ON SAID CONTRACT IS BEING MADE, AND IN CONSIDERATION OF THE DISBURSEMENT OF FUNDS BY OWNER, DEPONENT EXPRESSLY WAIVES AND RELEASES LIENS, CLAIMS, AND RIGHTS TO ASSERT A LIEN ON SAID PREMISES AND AGREES TO DEFEND, PROTECT, INDEMNIE AND HOLD OWNER SAFE AND HARMLESS FROM AND AGAINST ALL LOSSES DAMAGES, COSTS, AND EXPENSES OF ANY CHARACTER WHATSOEVER SPECIFICALLY INCLUDING COURT COSTS, BONDING FEES, AND ATTORNEY FEES ARISING OUT OF OR IN ANY WAY RELATING TO CLAIMS FOR UNPAID LABOR OR MATERIAL USED OR ASSOCIATED WITH CONSTRUCTION OF IMPROVEMENTS ON THE ABOVE-DESCRIBED PREMISES.

Aynan Salen By: \_\_\_\_\_F

STATE OF TEXAS

#### COUNTY OF HARRIS ĝ

9

GTH day of Subscribed and sworn to before me, the undersigned authority, on this the \_\_\_\_\_ MAY 20 22 to certify which, witness my hand and seal

of office.

Notary Public, State of Texas

Notary's Name Printed:

HUMMIN GURIESHI

My commission expires: SENT. 18/2004



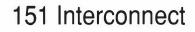


# HCMUD 132 Waterline Interconnect Locations

## LEGEND

### 132 MUD Boundary

### Other MUD Boundaries



152 Interconnect

### 153 Interconnect

BGE, Inc. Tel: 281-558-8700 www.bgeinc.com

### JTD Details at Billing - 00007678-000031

Employee/Account	Hours	Billing	Details
LABOR			
Cabral, Travis	22.50	\$2,742.23	Show Details
Gotcher, Perry	9.00	\$1,268.01	Show Details
Graham, Tek	0.25	\$30.06	Show Details
Guzman, Ulisses	6.00	\$682.50	Show Details
Hoke, Amy	32.75	\$6,989.02	Show Details
Ihlanfeldt, William	0.50	\$41.80	Show Details
Leigh, Amber	67.25	\$6,146.59	Show Details
Williams, Donald	68.50	\$10,439.91	Show Details
Labor Total	206.75	\$28,340.12	
EXPENSE			
NR-Project Travel & Subsist.		\$454.20	Show Details
Expense Total		\$454.20	
Grand Total		\$28,794.32	



e e "

March 17, 2020

Board of Directors Harris County MUD No. 132 c/o Norton Rose Fulbright US, LLP 1301 McKinney, Suite 5100 Houston, Texas 77010

Re: Engineering Services for Lift Station No. 2 & 3 Rehabilitation Harris County Municipal Utility District No. 132 (the "District")

#### Dear Sirs:

As per your request, we are submitting our proposal for your approval for the preparation of plans and specifications for the rehabilitation of existing Lift Station Nos. 2 and 3 in the District. This proposal was prepared in accordance with the current Master Agreement for Engineering Services between The District and Brown & Gay Engineers, Inc.

#### Scope of Work

The scope of work for this project will include design, bid and construction phase services, as well as project representation associated with the rehabilitation of the existing Lift Station Nos. 2 and 3. The design will involve rehabilitation of the existing wet wells, valve vaults and recoating or replacement of existing piping and appurtenances as needed. A new electrical control panel and wet well equipment will be included at Lift Station No. 3. Additional services and reimbursable expenses will be performed in accordance with the Additional Services section of the Agreement.

#### Data to be Supplied by the District

The District will need to provide the following:

None

### **Basis of Compensation and Fee**

The basis of compensation for the basic services of this project will be based on a lump sum fee. The basis of compensation for additional services will be based on an hourly fee. The breakdown of the fee is as follows:

Harris County MUD No. 132 March 17, 2020 Page 2

.

1. . . . . .

### Rehabilitation of Lift Station Nos. 2 & 3

Service	Fee Basis	Estimated Construction Cost	Estimated Fee
Design & Bid Phase Services	Lump Sum	\$ 320,000.00	\$ 48,000.00
Construction Administration	Lump Sum	\$ 320,000.00	\$ 10,500.00
Project Representation	Lump Sum	\$ 320,000.00	\$ 12,500.00
Reimbursables (estimated)		· · · · · · · · · · · · · · · · · · ·	\$ 2,000.00
Total District Fee			\$ 73,000.00

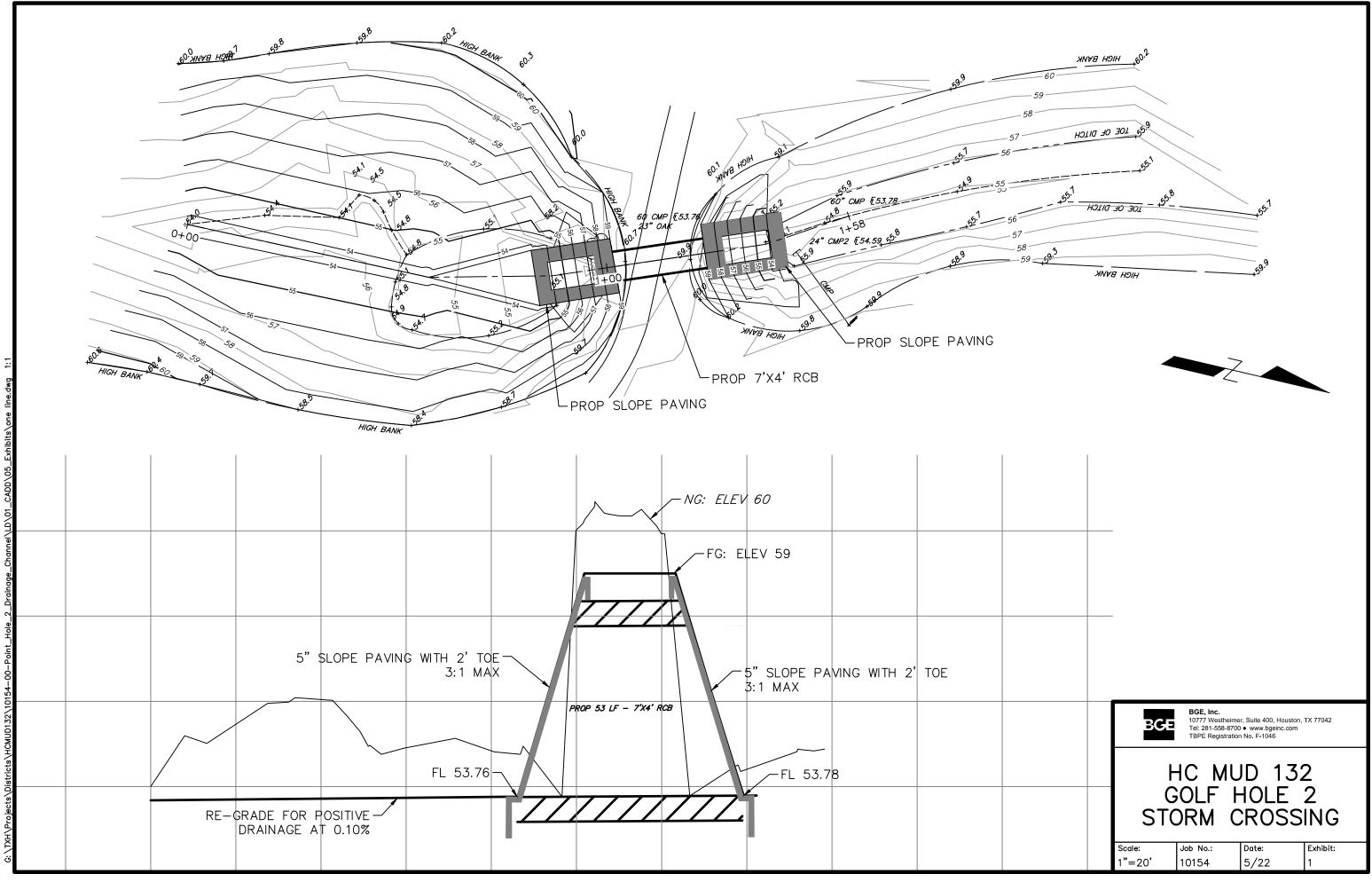
### **Terms of Project**

The performance of the work associated with this project will be in accordance with the Agreement.

### **Project Manager**

The project manager responsible for the execution of this project is:

Nick Bailey, P.E.





2002 West Grand Parkway North Suite 100 Katy, Texas 77449 713-805-9232

June 10, 2022

Harris County MUD # 132 1301 McKenney, Suite 5100 Houston Texas 77010

### RE: Inframark Fuel Costs

Dear Board

As you may know, fuel prices have risen dramatically during 2022. Inframark's expense for fuel is normally included in our billable equipment and truck rates set forth in our Services Contract. However, the unprecedented increase in fuel prices has outpaced the normal financial exercise to update said rates and have them approved via amendments or as part of an annual CPI adjustment.

To combat this increase in fuel expense, which is currently over 40% and continues to increase, I would like to respectfully request a temporary flat percentage fuel surcharge. The amount of the surcharge would be 0.4% (four tenths of one percent) of the invoiced amount each month and this would be added as a line item on each invoice<sup>1</sup>. The charge would be minimal but overall would help lift the burden of this monthly expense on Inframark. As an example, in a month where total charges (base fee invoice plus T&M invoice) are \$50,000, you would see a fuel surcharge of \$200.00. The surcharge would fluctuate based on the total monthly bill. This surcharge, again, would be temporary until we see a return of fuel prices to a more normalized amount.

The trigger to remove the fuel surcharge will be when the U.S per gallon fuel price falls below \$2.549, which is based on the U.S. Department of Energy, Weekly U.S. Regular Conventional Retail Gasoline Prices<sup>2</sup>. If prices continue to fluctuate, we will adjust the surcharge up or down proportionately when the price moves+/- 10% over the prior month.

Please sign a copy of this letter on the below noted line to serve as the Board's agreement to this fuel surcharge of 0.4% (four tenths of one percent) of the total invoiced amount each month until we see a return of fuel prices to a more normalized amount based on the trigger as detailed above.

Respectfully,

Todd Burrer Vice President – Texas MUDs Inframark, LLC

Agreed and accepted this \_\_\_\_\_ day of \_\_\_\_\_, 2022

www.inframark.com

<sup>&</sup>lt;sup>1</sup> This surcharge is an estimate only and represents a generalized approximation for the fuel costs incurred for your district by Inframark, LLC. Inframark, LLC does not represent this surcharge is for actual fuel used for or actual fuel costs incurred for your district and Inframark is not charging your district for the actual increase fuel cost impact at your district. <sup>2</sup> US DOE fuel price can be obtained at US DIE/EIA Historical Regular Conventional Retail Gasoline Prices.



2002 West Grand Parkway North Suite 100 Katy, Texas 77449 713-805-9232

[CLIENT]

By: